CHAPTER 6105

DEPARTMENT OF NATURAL RESOURCES WILD, SCENIC, AND RECREATIONAL RIVERS

STATEWIDE STANDARDS AND CRITERIA		ADMINIS	ADMINISTRATION AND ENFORCEMENT OF			
6105.0010			CROIX RIVERWAY ORDINANCES			
	PURPOSE.		JOINT EXERCISE OF POWERS.			
6105.0020	SCOPE.		LOCAL PERMIT PROCEDURES.			
	DEFINITIONS.		VARIANCES.			
	SEVERABILITY.		PUBLIC HEARINGS.			
	RIVERS ELIGIBLE FOR		CERTIFYING CERTAIN ACTIONS.			
0103.0000	INCLUSION IN RIVER SYSTEM.		IMPLEMENTATION AND			
6105 0070	PROCEDURE FOR INCLUDING A	***************************************	ENFORCEMENT ASSISTANCE.			
0103.0070	RIVER: MANAGEMENT PLANS.	MANAG	EMENT PLAN FOR THE KETTLE			
6105.0080	LAND USE.		RIVER			
	LAND USE. LAND USE DISTRICTS.	6105.0600	STATUTORY AUTHORITY.			
6105.0100	USE WITHIN LAND USE	6105.0605	DESIGNATION OF RIVER.			
0103.0100	DISTRICTS.	6105.0610	SCOPE.			
4105 0110	ZONING DIMENSIONS.	6105.0620	PURPOSE.			
6105.0110	SANITARY STANDARDS.	6105.0625	CLASSIFICATION OF RIVER.			
6105.0130	WATERSHED MANAGEMENT	6105.0630	RECREATION MANAGEMENT.			
0103.0130	AND FLOOD CONTROL	6105.0640	LAND MANAGEMENT.			
	STRUCTURES.	6105.0650	ADMINISTRATION OF PLAN.			
6105.0140	SUBDIVISIONS.	6105.0710	RECREATION MANAGEMENT			
6105.0150			MAPS.			
	GRADING AND FILLING.	6105.0720	PROPERTY DESCRIPTIONS AND			
	PERMITS FOR UTILITY		ACREAGE.			
0105.0170	TRANSMISSION CROSSINGS.		LAND USE DISTRICT ACREAGE.			
6105 0180	STANDARDS AND CRITERIA FOR		SCENIC EASEMENT ACREAGE.			
0103.0100	UTILITY TRANSMISSION	6105.0750	ACQUISITION ACREAGE.			
	CROSSINGS OF LANDS WITHIN		TYPICAL TRAIL DESIGN.			
	THE JURISDICTION OF THE	MANAGE	MENT PLAN FOR PARTS OF THE			
	LOCAL AUTHORITY.	(106,0000	MISSISSIPPI RIVER			
6105 0190	PUBLIC ROAD PERMITS.		DESIGNATION OF RIVER. STATUTORY AUTHORITY.			
	STANDARDS AND CRITERIA FOR					
0103.0200	CONSTRUCTION OF NEW PUBLIC	6105.0820	CLASSIFICATION: SCENIC RIVER.			
	ROADS OR RECONSTRUCTION		CLASSIFICATION: SCENIC RIVER.			
	OF EXISTING ROADS.	0103.0840	RECREATIONAL.			
6105 0210	PUBLIC USE OF WATERS AND	6105.0850	RECREATION MANAGEMENT.			
0105.0210	LANDS WITHIN WILD, SCENIC.	6105.0860	LAND MANAGEMENT.			
	AND RECREATIONAL RIVER	6105.0870	ADMINISTRATION OF			
	LAND USE DISTRICTS.	0.00.00	MANAGEMENT PLAN.			
6105 0220	IMPLEMENTATION OF PROPOSED	6105.0880	INTERAGENCY			
0103.0220	MANAGEMENT PLAN.		RECOMMENDATIONS.			
6105.0230	REVIEWS AND CERTIFICATION	6105.0900	LAND MANAGEMENT TOTALS.			
0.00	OF LOCAL LAND USE DECISIONS.	6105.0910	LAND USE DISTRICT ACREAGES.			
6105.0240	REVIEW OF APPLICATIONS FOR	6105.0920	SCENIC EASEMENTS.			
	CONDITIONAL USE PERMITS.	6105.0930	FEE ACQUISITIONS.			
6105.0250	COPIES OF PLATS SUPPLIED TO	6105.0940	SITES TYPICAL.			
	COMMISSIONER.	6105.0950	LAND MANAGEMENT MAPS.			
LOWER S.	AINT CROIX WATER SURFACE USE	6105.0960	RECREATION MANAGEMENT			
6105.0300	STATUTORY AUTHORITY AND		MAPS.			
	PURPOSE.	NORTH F	ORK OF CROW RIVER IN MEEKER			
6105.0310	SCOPE.	(105 1000	COUNTY			
	DEFINITIONS.		DESIGNATION OF RIVER.			
	RESTRICTED SPEED ZONES.		STATUTORY AUTHORITY.			
6105.0340		6105.1020				
6105.0350	PENALTY.	6105,1030	CLASSIFICATION: RECREATIONAL RIVER.			
LOWER	SAINT CROIX NATIONAL SCENIC	6105 1040	LAND USE MANAGEMENT.			
	RIVERWAY		LAND ACQUISITION.			
	STATEMENT OF POLICY.	6105.1060	RECREATION MANAGEMENT.			
6105.0352		6105.1070	ADMINISTRATION OF			
6105.0353	JURISDICTION.	0103.1070	MANAGEMENT PLAN.			
6105.0354	DEFINITIONS.	6105.1080	RECOMMENDATIONS FOR			
6105.0360	ST. CROIX RIVERWAY	0103.1000	COOPERATION WITH			
	DESIGNATION AND	•	GOVERNMENTAL UNITS.			
(105.0370	ESTABLISHMENT OF DISTRICTS.	6105.1090	LAND USE DISTRICT ACREAGE			
6105.0370	USE STANDARDS AND CRITERIA.		PER RIVER MILE.			
6105.0380	DIMENSIONAL STANDARDS AND	6105.1100	PROPERTY DESCRIPTIONS: LAND			
(105.0200	CRITERIA.	•	USE DISTRICT.			
6105.0390	SANITARY STANDARDS AND	6105.1110	PROPERTY DESCRIPTIONS:			
C105 0400	CRITERIA.		SCENIC AREAS.			
6105.0400	SUBDIVISIONS.	6105.1120	CROW RIVER RECREATION			
6105.0410	MARINAS.		MANAGEMENT PLAN.			
6105.0420	ALTERATIONS IN PUBLIC WATERS.	6105.1130	SITES TYPICAL.			
6105.0430	TRANSMISSION SERVICES.					
6105.0440	PUBLIC ROADS.					
0102.0440	. CDDIC NONDO.					

6105.0010 WILD, SCENIC, AND RECREATIONAL RIVERS

MANAGEMENT PLAN FOR PARTS OF THE		EMENT PLAN FOR PARTS OF THE	6105.1470	ADMINISTRATION OF
	_	MINNESOTA RIVER		MANAGEMENT PLAN.
	6105.1200	DESIGNATION OF RIVER.	6105,1480	LAND USE DISTRICT
	6105.1210	STATUTORY AUTHORITY.		DESCRIPTIONS STARTING FROM
		SCOPE.		MILE 145.7 AT OGECHIE LAKE
	6105.1230	SEVERABILITY.		SPILLWAY.
	6105.1240	STIPULATION.	6105.1490	
	6105.1250	RIVER CLASSIFICATIONS.		STARTING AT MILE 145.7.
		LAND MANAGEMENT; ZONING.	6105.1500	FEE TITLE DESCRIPTIONS.
		LAND ACQUISITION.	MANAG	EMENT PLAN FOR THE CANNON
6105.1280 RECREATION MANAGEMENT.			RIVER	
	6105.1290	LAND USE DISTRICT	6105.1550	DESIGNATION OF RIVER.
		DESCRIPTIONS AND ACREAGES.	6105.1560	STATUTORY AUTHORITY.
	6105.1300	SCENIC EASEMENT	6105.1570	SCOPE.
		DESCRIPTIONS AND ACREAGES.	6105.1580	DEFINITION OF NORMAL HIGH
	6105.1310	FEE TITLE DESCRIPTIONS AND		WATER MARK.
		ACREAGES.	6105.1590	·SEVERABILITY.
	6105.1320	PRIMITIVE CAMPSITE.	6105.1600	CLASSIFICATION OF RIVERS.
	6105.1330	REST AREA.	6105.1610	LAND USE MANAGEMENT.
	6105.1340	BOAT ACCESS.	6105.1620	LAND ACQUISITION.
	6105.1350	CANOE ACCESS.	6105.1630	RECREATION MANAGEMENT IN
	6105.1360	CAMPGROUND.		GENERAL.
	6105.1370	TRAIL DESIGN.	6105.1640	RECREATIONAL USES.
	MANAGI	MENT PLAN FOR PARTS OF THE	6105.1650	MAINTENANCE OF
		RUM RIVER		RECREATIONAL FACILITIES.
	6105.1400	DESIGNATION OF RIVER.	6105.1660	ENFORCEMENT OF USER RULES.
	6105.1410	STATUTORY AUTHORITY.	6105.1670	ADMINISTRATION OF THE
	6105.1420	SCOPE.		MANAGEMENT PLAN,
	6105.1430	CLASSIFICATION OF RIVER.	6105.1680	LAND USE DISTRICT LEGAL
		LAND USE MANAGEMENT.		DESCRIPTIONS.
		LAND ACQUISITION.	6105.1690	TYPICAL SIGNS.
	6105.1460	RECREATION MANAGEMENT.	6105.1700	TYPICAL SITES.

STATEWIDE STANDARDS AND CRITERIA

6105,0010 POLICY.

It is in the interest of present and future generations to preserve and protect the outstanding scenic, recreational, natural, historical, and scientific values of certain Minnesota rivers and their adjacent lands. Accordingly, the commissioner of natural resources does hereby provide standards and criteria for the preservation, protection, and management of such rivers, as authorized by Laws of Minnesota 1973, chapter 271.

Statutory Authority: MS s 104.34 subd 2

6105.0020 PURPOSE.

The standards and criteria established in parts 6105.0010 to 6105.0250 will provide minimum statewide requirements for the selection, classification, management, and control of wild, scenic, and recreational rivers and their land use districts.

Statutory Authority: MS s 104.34 subd 2

6105.0030 SCOPE.

The standards and criteria for wild, scenic, and recreational rivers hereby established in parts 6105.0010 to 6105.0250 shall pertain to public waters and to public and private lands within the land use districts as defined in the management plan.

The extent of the lands so covered is a maximum of 320 acres per each mile of river on both sides (not each side) of those rivers or river segments which the commissioner of natural resources has designated as components of the Minnesota wild and scenic rivers system.

All state, local, and special governmental units, councils, commissions, boards, districts, agencies, departments, and other authorities shall exercise their powers so as to further the purpose of the Minnesota Wild and Scenic Rivers Act and management plans adopted thereunder.

Land owned by the state, its agencies and subdivisions shall be administered in accordance with the management plan. No land so owned within the land use district shall be transferred if the commissioner determines such transfer is inconsistent with the plan.

In case of conflict between a provision of the Minnesota Wild and Scenic Rivers Act of these parts and some other law of this state or provisions of existing local ordinances, the more protective provision shall apply.

Statutory Authority: MS. s 104.34 subd 2

6105.0040 DEFINITIONS.

- Subpart 1. Shall; measurement of distances. For the purpose of these parts, certain terms or words used herein shall be interpreted as follows: the word "shall" is mandatory, not permissive. All distances unless otherwise specified shall be measured horizontally.
- Subp. 2. Agricultural use. "Agricultural use" means the management of land for production of farm crops such as vegetables, fruit trees, grain, and other crops, and their storage on the area, as well as for the raising thereon of farm poultry, domestic pets, and domestic farm animals.
- Subp. 3. **Bluffline.** "Bluffline" means a line along the top of a slope connecting the points at which the slope becomes less than 13 percent. This applies to those slopes within the land use district which are beyond the setback provision from the normal high water mark.
- Subp. 4. **Building line.** "Building line" means that line measured across the width of the lot at the point where the main structure is placed in accordance with setback provisions.
- Subp. 5. Campground. "Campground" means an area accessible by vehicle and containing campsites or camping spurs for tent and trailer camping.
- Subp. 6. Clear cutting. "Clear cutting" means the removal of an entire stand of vegetation.
- Subp. 7. Cluster development. "Cluster development" means a pattern of subdivision development which places housing units into compact groupings while providing a network of commonly owned or dedicated open space.
- Subp. 8. Commissioner. "Commissioner" means the commissioner of the Department of Natural Resources.
- Subp. 9. Conditional use. "Conditional use" means a use of land which is permitted within a zoning district only when allowed by the county board of commissioners or their legally designated agent after a public hearing, if certain conditions are met which eliminate or minimize the incompatibility with other permitted uses of the district.
- Subp. 10. Essential services. "Essential services" means underground or overhead gas, electrical, steam, or water distribution systems; collection, communication, supply, or disposal systems, including poles, wires, mains, drains, sewers, pipes, conduits, cables, fire alarm boxes, traffic signals, hydrants, or other similar equipment and accessories in conjunction therewith; but not including buildings or transmission services.
- Subp. 11. Forestry. "Forestry" means the management, including logging, of a forest, woodland, or plantation and related research and educational activities, including the construction, alteration, or maintenance of woodroads, skidways, landings, and fences.
- Subp. 12. Land use district. "Land use district" means those lands designated by the commissioner as the protected land corridor along those rivers or river segments which the commissioner has designated as components of the Minnesota wild and scenic rivers system. The boundaries of such land use district shall include not more than 320 acres per each mile of river on both sides (not each side) of the river.
- Subp. 13. Mining operation. "Mining operation" means the removal from the land of stone, sand and gravel, coal, salt, iron, copper, nickel, granite, petroleum products, or other material for commercial, industrial, or governmental purposes.

MINNESOTA RULES 1989 6105.0040 WILD, SCENIC, AND RECREATIONAL RIVERS

- Subp. 14. Nonconforming use. "Nonconforming use" means any use of land established before the effective date of a county or local ordinance which does not conform to the use restrictions of a particular zoning district. This should not be confused with substandard dimensions of a conforming use.
- Subp. 15. Normal high water mark. "Normal high water mark" means a mark delineating the highest water level which has been maintained for a sufficient period of time to leave evidence upon the landscape. In areas where the normal high water mark is not evident, setbacks shall be measured from the stream bank.
- Subp. 16. Open space recreational uses. "Open space recreational uses" means recreation use particularly oriented to and utilizing the outdoor character of an area; including hiking and riding trails, primitive campsites, campgrounds, waysides, parks, and recreation areas.
- Subp. 17. Primitive campsites. "Primitive campsites" means an area that consists of individual remote campsites accessible only by foot or water.
- Subp. 18. Scenic easement. "Scenic easement" means an interest in land, less than the fee title, which limits the use of the land for the purpose of protecting the scenic, recreational, or natural characteristics of wild, scenic, or recreational river areas. Unless otherwise expressly and specifically provided by the parties, such easement shall be: perpetually held for the benefit of the people of Minnesota; specifically enforceable by its holder or any beneficiary; and binding on the holder of the servient estate, his heirs, successors, and assigns. Unless specifically provided by the parties, no such easement shall give the holder or any beneficiary the right to enter on the land except for enforcement of the easement.
- Subp. 19. Selective cutting. "Selective cutting" means the removal of single scattered trees.
- Subp. 20. Setback. "Setback" means the minimum horizontal distance between a structure and the normal high water mark or between a structure and a road or highway.
- Subp. 21. Sewage disposal system. "Sewage disposal system" means any system for the collection, treatment, and dispersion of sewage including but not limited to septic tanks, soil absorption systems, and drain fields.
- Subp. 22. Single-family dwelling. "Single-family dwelling" means a detached building containing one dwelling unit.
- Subp. 23. Structure. "Structure" means any building, sign, or appurtenance thereto, except aerial or underground utility lines, such as sewer, electric, telephone, telegraph, or gas lines, including towers, poles, and other supporting appurtenances.
- Subp. 24. Subdivision. "Subdivision" means improved or unimproved land or lands which are divided for the purpose of ready sale or lease, or divided successively within a five-year period for the purpose of sale or lease, into three or more lots or parcels of less than five acres each, contiguous in area and which are under common ownership or control.
- Subp. 25. Substandard use. "Substandard use" means any use of shorelands existing prior to the date of enactment or amendment of a county or local ordinance which is permitted within the applicable land use district but does not meet the minimum lot area, length of water frontage, structure setbacks, or other dimensional standards of the ordinance.
- Subp. 26. Variance. "Variance" means a modification or variation of the provisions of the local ordinance where it is determined that, by reason of exceptional circumstances, the strict enforcement of any provision of the local ordinance would cause unnecessary hardship, or that strict conformity with the provisions of the local ordinance would be unreasonable, impractical, or not feasible under the circumstances. This shall be evaluated according to the provisions contained in parts 6105.0220 to 6105.0250.
 - Subp. 27. Watershed management or flood control structure. "Watershed

management or flood control structure" means a dam, floodwall, wingdam, dike, diversion channel, or an artificially deepened or widened stream channel following the same or approximately the same course as the natural channel, or any other structure for altering or regulating the natural flow condition of a river or stream. The term "watershed management or flood control structure" does not include pilings, retaining walls, gabion baskets, rock riprap, or other facilities intended primarily to prevent erosion and which must be authorized by permit from the commissioner.

Subp. 28. Wetland. "Wetland" means land which is annually subject to periodic or continual inundation by water and commonly referred to as a bog, swamp, or marsh.

Statutory Authority: MS s 104.34 subd 2

6105.0050 SEVERABILITY.

The provisions of these rules shall be severable, and the invalidity of any paragraph, subparagraph, or subdivision thereof shall not make void any other paragraph, subparagraph, subdivision, or any other part.

Statutory Authority: MS s 104.34 subd 2

6105.0060 RIVERS ELIGIBLE FOR INCLUSION IN RIVER SYSTEM.

- Subpart 1. General characterization and classification. To be eligible for inclusion in the Minnesota wild and scenic rivers system, a river or segment of a river, and its adjacent lands must possess outstanding scenic, recreational, natural, historical, scientific, or similar values. The river or its segments shall be classified into one or more of the three classes of rivers: wild, scenic, and recreational. Each river shall be managed so as to preserve and protect the values which qualify it for designation and classification.
- Subp. 2. Wild rivers. Wild rivers are those that exist in a free-flowing state with excellent water quality and with adjacent lands that are essentially primitive.
- A. "Free-flowing" means existing in natural condition without significant artificial modification such as impoundment, diversion, or straightening. The existence, however, of low dams, diversion works, or other minor structures shall not automatically bar its inclusion as a wild, scenic, or recreational river.
- B. "Excellent water quality" means that the water quality is in or approaches natural condition with no significant evidence of man's activities.
- C. "Adjacent lands that are essentially primitive" means that the river's adjacent lands should possess a wilderness or natural-like appearance. These adjacent lands should be substantially free of habitation and other evidence of man's intrusion. However, the existence of a few unobstrusive structures along the river would not bar a river from wild river classification nor would a limited amount of domestic livestock grazing and pasture land, and cropland developed for the production of hay.

Wild rivers should not be paralleled by conspicuous and well-traveled roads or railroads. Short, inconspicuous, and well-screened stretches would not bar a river from wild river classification, nor would a bridge or utility crossings.

- Subp. 3. Scenic rivers. Scenic rivers are those rivers that exist in a free-flowing state and with adjacent lands that are largely undeveloped.
- A. "Free-flowing state" has the same meaning for scenic rivers as it does for wild rivers.
- B. "Adjacent lands that are largely undeveloped" means that the adjacent lands still present an overall natural character, but in places may have been developed for agricultural, residential, or other land uses. Small communities that are limited to short reaches of the total area would not bar a river from scenic river classification.

Although roads and railroads may occasionally bridge certain rivers, this will not bar such rivers from scenic river classification, nor will short stretches of conspicuous roads and railroads and longer stretches of inconspicuous and well screened roads or railroads paralleling the river.

- Subp. 4. Recreational rivers. Recreational rivers are those rivers that may have undergone some impoundment or diversion in the past and that may have adjacent lands which are considerably developed, but that are still capable of being managed so as to further the purposes of this act.
- A. "May have undergone some impoundment or diversion in the past" means that there may be preexisting water resource development and diversions having an environmental impact greater than that described for wild and scenic rivers.
- B. "May have adjacent lands that are considerably developed" means that the bordering lands may have already been developed for a full range of agricultural or other land uses. Recreational rivers also may be readily accessible by preexisting roads or railroads.

Statutory Authority: MS s 104.34 subd 2

6105.0070 PROCEDURE FOR INCLUDING A RIVER: MANAGEMENT PLANS.

Subpart 1. In general. For each river proposed to be included in the wild and scenic rivers system, the commissioner shall prepare a management plan. The plan shall:

- A. give emphasis to the preservation and protection of the area's scenic, recreational, natural, historic, and similar values;
- B. place no unreasonable restrictions upon compatible, preexisting, economic uses of particular tracts of land.
 - Subp. 2. Contents of plan. Each management plan shall include:
 - A. The proposed classification of the river or appropriate segments.
- B. The proposed land use district boundaries which shall not exceed 320 acres per each mile of river on both sides (not each side) of the river.
 - C. The proposed methods for preserving the river and its adjacent lands.

Land use controls, applied through local zoning ordinances, will be employed to preserve and protect the values of the river which justified its selection and classification.

Scenic easements or fee title to land may be acquired when preservation dictates stricter limits on shoreland development than land use controls can impose.

Fee ownership, or, when sufficient, use easements, may be acquired for campsites, accesses, launch areas, trails, and other public uses of land.

The commissioner can acquire fee and lesser interests in land by purchase, grant, gift, devise, exchange, or lease.

- D. The proposed regulations for local land use control. These shall be consistent with the river classification, but may differ from the standards and criteria of parts 6105.0010 to 6105.0250 to the extent necessary to take account of the particular attributes of the area.
 - E. The proposed regulations, if any, for water surface use of the river.
- F. The proposed plan for recreational management within the land use district.
 - G. The proposed plan for administration of the management plan.

Statutory Authority: MS s 104.34 subd 2

6105.0080 LAND USE.

In order to preserve and protect those rivers and adjacent lands which possess outstanding scenic, recreational, natural, historical, scientific, and similar values, to reduce the effects of overcrowding and poorly planned development of such adjacent lands, to prevent pollution, to provide ample space on lots for sanitary facilities, to preserve natural beauty and quietude, to maintain property values, and to promote the general welfare, land use ordinances and official zoning district maps shall be enacted or amended by the county or municipality to comply with the management plan promulgated for lands within the jurisdiction of the local authority.

Statutory Authority: MS s 104.34 subd 2

6105.0090 LAND USE DISTRICTS.

Subpart 1. Scope. The land use controls set forth herein shall apply to the area within the land use district boundaries described in the management plan, and determined in accordance with part 6105.0070, subpart 2, item B.

- Subp. 2. Types of districts. The following land use districts shall be established in accordance with the classification of the river in the management plan:
 - A. wild river land use district:
 - B. scenic river land use district; and
 - C. recreational river land use district.

Statutory Authority: MS s 104.34 subd 2

6105.0100 USE WITHIN LAND USE DISTRICTS.

Subpart 1. Nonconforming uses. All uses in existence prior to the effective date of enactment or amendment of the ordinance which do not conform to the use restrictions of the newly established land use district are nonconforming uses. Under the authority permitted by law, local authorities may adopt provisions to regulate and control, reduce the number or extent of, or gradually eliminate nonconforming uses. Local authorities shall provide for the gradual elimination of sanitary facilities inconsistent with part 6120.1300, subpart 3, items B, C, and E over a period of time not to exceed five years from the date of enactment of the local ordinance.

- Subp. 2. Substandard uses. All uses in existence prior to the effective date of enactment or amendment of the ordinance which are permitted uses within the newly established land use district, but do not meet the minimum lot area, setbacks, or other dimensional requirements of the ordinance are substandard uses. All substandard uses, except for substandard signs, shall be allowed to continue subject to the following conditions and exceptions:
- A. Any structural alteration or addition to a substandard use which will increase the substandard dimensions shall not be allowed.
- B. Each local authority shall provide for the gradual amortization of substandard signs over a period of time not to exceed five years from the enactment or amendment of the ordinance.
- Subp. 3. Permitted and conditional uses. In the following table of uses P means permitted use, C means conditional use, and N means nonpermitted use.

Certain of the following uses are subject to the zoning dimension provisions and sanitary provisions in parts 6105.0110 and 6105.0120. All of the following uses are subject to the vegetative cutting provisions and the grading and filling provisions in parts 6105.0150 and 6105.0160.

Land Use

6105.0100 WILD, SCENIC, AND RECREATIONAL RIVERS

	·		istricts	
	· ,,	Wild	Scenic	Rec.
• • •		River	River	River
Α.	Governmental campgrounds, subject			
	to management plan specifications.	N	P	P
В.	Private campgrounds, subject to			
	management plan specifications.	N	С	С
C.	Public accesses, road access type		. —	_
	with boat launching facilities			
	subject to management plan			
	specifications.	N	P	P
D.	Public accesses, trail access			
	type, subject to management			
	plan specifications.	Ρ .	P	P
E.	Temporary docks.	C	С	P
F.	Other governmental open space			
	recreational uses, subject to			
	management plan specifications.	Ρ.	P	P
Ğ.	Other private open space			
	recreational uses, subject to			
	management plan specifications.	С	С	С
H.	Agricultural uses.	P	P	P
I.	Single family residential uses.	\mathbf{P}	P	P
J.	Forestry uses.	P	P	P
K.	Essential services.	P	P	P
L.	Sewage disposal systems.	P	P	P
Μ.	Private roads and minor public	_	_	_
	streets.	P	P	P
N.	Signs approved by federal, state, or	•		
	local government which are necessary for			
	public health and safety and signs			
	indicating areas that are available, or	· D	ъ	ъ
^	not available, for public use.	P	P	P
0.	Signs not visible from the river that	D	n	P .
P.	are not specified in N.	P	P	P
P.	Governmental resource management			
	for improving fish and wildlife habitat; wildlife management areas;			
	nature areas; accessory roads.	P	P	P
Q.	Underground mining that does not	1	•	
Q.	involve surface excavation in the			
•	land use district.	С	С	С
R.		·	Č	C
14.	pipelines, subject to the			
	provisions of parts 6105.0170	C	C	C
	and 6105.0180	-	-	_
S.	Public roads, subject to the			
	provisions in parts 6105.0190	C	C	С
	and 6105.0200			

All uses not listed as permitted or conditional uses shall not be allowed within the applicable land use district.

Statutory Authority: MS s 104.34 subd 2

6105.0110 ZONING DIMENSIONS.

Subpart 1. Substandard lots. Lots of record in the office of the county register of deeds or registrar of titles on the effective date of enactment or amendment of the local land use ordinance, which do not meet the requirements of this part shall be allowed as building sites provided the proposed use is consistent with the local ordinance and the sanitary provisions, part 6105.0120, and the zoning dimension provisions, part 6105.0110, are complied with to the greatest extent practicable.

If in a group of two or more contiguous lots under a single ownership any individual lot does not meet the lot width requirements of the local ordinance, such individual lot cannot be considered as a separate parcel of land for purposes of sale or development, but must be combined with adjacent lots under the same ownership so that the combination of lots will equal one or more parcels of land each meeting the lot width requirements of the local ordinance, or to the greatest extent practicable.

- Subp. 2. Lot size. For lots platted or created by metes and bounds description, the minimum size shall be:
- A. for wild rivers, at least six acres in area, and at least 300 feet in width at the building line and at least 300 feet at the water line for lots abutting a wild river;
- B. for scenic rivers, at least four acres in area, and at least 250 feet in width at the building line and at least 250 feet at the water line for lots abutting a scenic river;
- C. for recreational rivers, at least two acres in area and at least 200 feet in width at the building line and at least 200 feet at the water line for lots abutting a recreational river.

Smaller lot sizes may be permitted for planned cluster developments. See part 6105.0140.

- Subp. 3. Structures. Structures:
- A. Density of dwelling units. The density of dwelling units shall not exceed one dwelling unit per lot.
- B. Setback. Structures, except signs specified in part 6105.0100, subpart 3, item N, essential services, private roads, and minor public streets, shall be placed so as to satisfy all setback requirements of subitems (1) to (3):
- (1) From the normal high water mark: wild river, 200 feet; scenic river, 150 feet; recreational river, 100 feet.
- (2) From a bluffline: wild river, 40 feet; scenic river, 30 feet; recreational river, 20 feet.
- (3) From tributaries designated in the management plan: wild river, 100 feet; scenic river, 100 feet; recreational river, 100 feet.
- C. Placement of structures. Structures shall not be located on slopes greater than 13 percent unless such structures can be screened and sewage disposal system facilities can be installed so as to comply with the sanitary provisions in part 6105.0120.

Where a floodplain ordinance exists, no structure shall be located in the floodway of a stream as defined in Minnesota Statutes, chapter 104.02 and furthermore shall be placed at an elevation consistent with any such applicable floodplain management ordinances. Where no floodplain ordinances exist, the elevation to which the lowest floor of a structure, including a basement, shall be placed, shall be determined after an evaluation of available flood information and shall be consistent with the statewide standards and criteria for management of floodplain areas of Minnesota.

D. Structure height shall not exceed 35 feet.

Statutory Authority: MS s 104.34 subd 2

6105.0120 SANITARY STANDARDS.

The sanitary provision standards set forth in part 6120.1300 shall apply to wild, scenic, and recreational river land use districts. However, the provisions of part 6120.1300, subpart 3, item D are superseded by the following setback provisions for septic tank and soil absorption systems:

6105.0120 WILD, SCENIC, AND RECREATIONAL RIVERS

	Setback from the Normal High Water Mark		
Wild river	150 feet		
Scenic river	100 feet		
Recreational river	75 feet		
Tributaries	75 feet		

Statutory Authority: MS s 104.34 subd 2

6105.0130 WATERSHED MANAGEMENT AND FLOOD CONTROL STRUCTURES.

Minnesota Statutes, section 105.42, as amended, requires a permit from the commissioner of natural resources before any change is made in the course, current, or cross-section of public waters.

Statutory Authority: MS s 104.34 subd 2

6105.0140 SUBDIVISIONS.

- Subpart 1. Land suitability. No land may be subdivided which is held unsuitable by the local authority, or the commissioner, for the proposed use because of flooding, inadequate drainage, soil and rock formations with severe limitations for development, severe erosion potential, unfavorable topography, inadequate water supply or sewage disposal capabilities, or any other feature likely to be harmful to the health, safety, or welfare of the future residents of the proposed subdivision or of the community.
- Subp. 2. Subdivision standards. The provisions otherwise set forth in parts 6105.0080 to 6105.0200 shall apply to all plats except planned cluster developments.
- Subp. 3. Planned cluster developments. Local ordinances shall contain provisions for allowing planned cluster developments when the proposed clustering provides a means of preserving agricultural land, open space, woods, scenic views and other features of the natural environment. Smaller lot sizes than those permitted in part 6105.0110, subpart 2 may be allowed for planned cluster developments provided:
- A. Preliminary plans are approved by the commissioner of natural resources prior to their enactment by the local authority.
- B. Central sewage facilities are installed which at least meet the applicable standards, criteria, or rules of the Minnesota Department of Health and the Minnesota Pollution Control Agency.
- C. Open space is preserved. This may be accomplished through the use of restrictive deed covenants, public dedication, granting of scenic easements, or other methods.
- D. There is not more than one centralized boat launching facility for each cluster.

Statutory Authority: MS s 104.34 subd 2

6105.0150 VEGETATIVE CUTTING.

- Subpart 1. In general. On lands within 200 feet of the normal high water mark of wild rivers, 150 feet of the normal high water mark of scenic rivers, 100 feet of the normal high water mark of recreational rivers and lands within 100 feet of the normal high water mark of tributaries designated in the management plan and on lands 40 feet landward of the bluffline on wild rivers, 30 feet landward of the bluffline on scenic rivers, and 20 feet landward of the bluffline on recreational rivers, the following standards shall apply:
- A. Clear cutting, except for any authorized public services such as roads and utilities, shall not be permitted.
- B. Selective cutting of trees in excess of four inches in diameter at breast height is permitted provided that cutting is spaced in several cutting operations and a continuous tree cover is maintained, uninterrupted by large openings. In

Copyright © 1989 by the Revisor of Statutes, State of Minnesota. All Rights Reserved.

cases where the existing tree cover has been interrupted by large openings in the past, selective cutting should be performed so as to maintain a continuous tree cover in the remaining wooded areas.

- C. The above cutting provisions will not be deemed to prevent:
- (1) the removal of diseased or insect-infested trees, or of rotten or damaged trees that present safety hazards:
- (2) pruning understory vegetation, shrubs, plants, bushes, grasses, or from harvesting crops, or cutting suppressed trees or trees less than four inches in diameter at breast height.
- Subp. 2. Clear cutting restrictions. Clear cutting anywhere in wild, scenic, or recreational river land use districts is subject to the following standards and criteria:
- A. Clear cutting shall not be used as a cutting method where soil, slope, or other watershed conditions are fragile and subject to injury.
- B. Clear cutting shall be conducted only where clear-cut blocks, patches, or strips are, in all cases, shaped and blended with the natural terrain.
- C. The size of clear-cut blocks, patches, or strips shall be kept at the minimum necessary.
- D. Where feasible all clear cuts shall be conducted between September 15 and May 15. If natural regeneration will not result in adequate vegetative cover, areas in which clear cutting is conducted shall be replanted to prevent erosion and to maintain the aesthetic quality of the area. Where feasible, replanting shall be performed in the same spring, or the following spring.

Statutory Authority: MS s 104.34 subd 2

6105.0160 GRADING AND FILLING.

- Subpart 1. In general. Grading and filling in of the natural topography which is not accessory to a permitted or conditional use shall not be permitted in the land use district. Grading and filling in of the natural topography which is accessory to a permitted or conditional use shall be performed in a manner which minimizes earth moving, erosion, tree clearing, and the destruction of natural amenities and shall be controlled by the local ordinance.
- Subp. 2. Additional standards. Grading and filling in of the natural topography shall also meet the following standards:
- A. the smallest amount of bare ground is exposed for as short a time as feasible:
- B. temporary ground cover, such as mulch, is used and permanent ground cover, such as sod, is planted;
 - C. methods to prevent erosion and trap sediment are employed; and
 - D. fill is stabilized to accepted engineering standards.
- Subp. 3. Excavation. Excavation of material from, or filling in a wild, scenic, or recreational river, or construction of any permanent structures or navigational obstructions therein is prohibited, unless authorized by a permit from the commissioner pursuant to Minnesota Statutes, section 105.42.
- Subp. 4. **Draining or filling wetlands prohibited.** No state or local authority shall authorize the drainage or filling in of wetlands within wild, scenic, or recreational river land use districts.

Statutory Authority: MS s 104.34 subd 2

6105.0170 PERMITS FOR UTILITY TRANSMISSION CROSSINGS.

Subpart 1. Requirement. All utility crossings (transmission and distribution) of wild, scenic, or recreational rivers, or of state lands within their land use districts which are under the control of the commissioner, require a permit from the commissioner pursuant to Minnesota Statutes, section 84.415 or 105.42. In

MINNESOTA RULES 1989

6105.0170 WILD, SCENIC, AND RECREATIONAL RIVERS

reviewing permit applications for such crossings, primary consideration shall be given to crossings that are proposed to be located with or adjacent to existing public facilities, such as roads and utilities.

Subp. 2. Conditional use permit. Utility transmission crossings of lands within the jurisdiction of the local authority within wild, scenic, or recreational river land use districts, require a conditional use permit from the local authority. Transmission means electric power, telephone, and telegraph lines, cables, or conduits which are used to transport large blocks of power between two points (with respect to electric power, generally, 69 kilovolts or more) or main or pipeline crossings for gas, liquids, or solids in suspension which are used to transport large amounts of gas, liquids, or solids in suspension between two points. A conditional use permit is not required for high voltage (200 kilovolts or greater) transmission lines under the control of the Environmental Quality Board, pursuant to Minnesota Statutes, section 116C.61.

"Distribution" means lines, cables, or conduits or mains or pipelines used to distribute power, water, gas, or other essential services to the utility company's customers. These are essential services. A conditional use permit is not required for essential services.

Statutory Authority: MS s 104.34 subd 2

6105.0180 STANDARDS AND CRITERIA FOR UTILITY TRANSMISSION CROSSINGS OF LANDS WITHIN THE JURISDICTION OF THE LOCAL AUTHORITY.

Subpart 1. **Policy.** It is essential to regulate utility transmission crossings of lands within the jurisdiction of the local authority within wild, scenic, or recreational river land use districts in order to provide maximum protection and preservation of the natural environment and to minimize any adverse effects which may result from such utility crossings. These standards and criteria provide a basic framework of environmental considerations concerning such a proposed crossing. The considerations deal with route design, structure design, construction methods, safety considerations, and right-of-way maintenance.

Subp. 2. Applicant requirements. For each environmental consideration listed in these standards and criteria, the applicant shall indicate how he is satisfying the consideration, where applicable, or if he is not, why not. In dealing with route design considerations the applicant must, where applicable, also supply data on relevant site conditions. The local authority shall issue a conditional use permit if the applicant shows he has satisfied, to the extent feasible, these environmental considerations.

In general, avoid wild, scenic, and recreational river land use districts, especially wild river land use districts, whenever practicable. But if there is no feasible alternative, the following standards and criteria shall apply.

- Subp. 3. Route design. Route design:
 - A. With regard to topography:
 - (1) avoid steep slopes;
- (2) avoid scenic intrusions into stream valleys and open exposures of water;
 - (3) avoid scenic intrusions by avoiding ridge crests and high points;
- (4) avoid creating tunnel vistas by, for example, building deflections into the route or using acceptable screening techniques.
- B. With regard to location, avoid entering areas within 200 feet of wild, scenic, and recreational rivers and avoid entering areas within 100 feet of designated tributaries with wild, scenic, or recreational river land use districts except where the utility has been authorized by the commissioner to cross wild, scenic, or recreational rivers or tributaries within their land use districts.
 - C. With regard to vegetation:

- (1) avoid wetlands;
- (2) run along fringe of forests rather than through them, but if it is necessary to route through forests, then utilize open areas in order to minimize destruction of commercial forest resources.
 - D. With regard to soil characteristics:
- (1) avoid soils whose high susceptibility to erosion would create sedimentation and pollution problems during and after construction;
- (2) avoid areas of plastic soils which would be subject to extensive slippage;
- (3) avoid areas with high water tables, especially if construction requires excavation.
- E. With regard to crossing of public waters, utility crossings of public waters requires a permit from the commissioner pursuant to Minnesota Statutes, section 84.415 or 105.42.
- F. With regard to open space recreation areas, avoid them whenever practicable.

Subp. 4. Structure design. Structure design:

A. With regard to locating the utility overhead or underground, primary considerations must be given to underground placement in order to minimize visual impact. If the proposal is for overhead placement, the applicant shall explain the economic, technological, or land characteristic factors, which make underground placement infeasible. Economic considerations alone shall not be the major determinant.

If overhead placement is necessary, the crossing should be hidden from view as much as practicable.

- B. With regard to the appearance of the structures, they shall be made as compatible as practicable with the natural area with regard to height and width, materials used, and color.
- C. With regard to the width of the right-of-way, the cleared portion of the right-of-way should be kept to a minimum.
 - Subp. 5. Construction methods. Construction methods:
- A. Construct across wetlands in the winter in order to minimize damage to vegetation, and in order to prevent erosion and sedimentation.
- B. Construct at times when local fish and wildlife are not spawning or nesting.
- C. Effective erosion and sedimentation control programs shall be conducted during all clearing, construction, or reconstruction operations in order to prevent the degradation of the river and adjacent lands.
- Subp. 6. Safety considerations. Applicants must adhere to applicable federal and state safety regulations, both with regard to prevention (such as safety valves and circuit breakers) and with regard to emergency procedures in the event of failure (fire suppression, oil spill cleanup).
 - Subp. 7. Right-of-way maintenance. Right-of-way maintenance:
- A. If possible, natural vegetation of value to fish or wildlife, and which does not pose a hazard to or restrict reasonable use of the utility, shall be allowed to grow in the right-of-way.
- B. Where vegetation has been removed, new vegetation consisting of native grasses, herbs, shrubs, and trees, should be planted and maintained on the rights-of-way.
- C. Chemical control of vegetation is discouraged. But where such methods are justified, chemicals used and the manner of their use must be in accordance with rules and other requirements of all state and federal agencies with authority over the use.

D. The management plan may identify areas suitable for utility corridors.

Statutory Authority: MS s 104.34 subd 2

6105.0190 PUBLIC ROAD PERMITS.

Subpart 1. Requirement. A permit as established in Minnesota Statutes, section 105.42, is required for the construction or reconstruction, removal, or abandonment of any road or railroad crossing, of a public water.

In reviewing permit applications required for road or railroad crossings, primary consideration shall be given to crossings located with or adjacent to existing facilities, such as roads and utilities.

Subp. 2. Conditional use permit. A conditional use permit from the local authority shall be required for any construction of new public roads, or the reconstruction of any existing public roads within wild, scenic, or recreational river land use districts. Public roads include township, county, and municipal roads and highways which serve or are designed to serve flows of traffic between communities or other traffic generating areas. Public roads also include public streets and roads which serve as feeders or traffic-ways between minor public streets and major roads. A conditional use permit is not required for minor public streets which are streets intended to serve primarily as an access to abutting properties.

Statutory Authority: MS s 104.34 subd 2

6105.0200 STANDARDS AND CRITERIA FOR CONSTRUCTION OF NEW PUBLIC ROADS OR RECONSTRUCTION OF EXISTING ROADS.

Subpart. 1. Policy. It is essential to regulate the construction of new public roads and reconstruction of existing public roads within wild, scenic, and recreational river land use districts in order to provide maximum protection and preservation of the natural environment and to minimize any adverse effects which may result from such development. These standards and criteria provide a basic framework of environmental considerations concerning such proposed road construction. The considerations deal with route design, construction methods, safety considerations, right-of-way maintenance, and waysides.

Subp. 2. Applicant's requirement. For each environmental consideration listed below, the applicant shall indicate how he is satisfying the consideration, where applicable, or if he is not, why not. In dealing with route design considerations, the applicant must, where applicable, also supply data on relevant site conditions. The local authority shall issue a conditional use permit if the applicant shows he has satisfied, to the extent feasible, these environmental considerations

In general, avoid wild, scenic, and recreational river land use districts, especially wild river land use districts, whenever practicable. But if there is no feasible alternative, the following standards and criteria shall apply.

- Subp. 3. Route design. Route design:
 - A. With regard to topography:
 - (1) avoid steep slopes;
- (2) avoid scenic intrusion into stream valleys and open exposures of water; and
 - (3) avoid scenic intrusion by avoiding ridge crests and high points.
- B. With regard to location, avoid new public road construction within 200 feet of wild, scenic, and recreational rivers and avoid new public road construction within 100 feet of designated tributaries within wild, scenic, or recreational river land use districts, except where a crossing of a wild, scenic, or recreational river has been authorized by the commissioner.
 - C. With regard to vegetation:

- (1) avoid wetlands; and
- (2) run along fringes of forests rather than through them, but if it is necessary to route through forests, then utilize open areas in order to minimize destruction of commercial forest.
 - D. With regard to soil characteristics:
- (1) avoid soils whose high susceptibility to erosion would create sedimentation and pollution problems during and after construction;
- (2) avoid areas of plastic soils which would be subject to extensive slippage; and
- (3) avoid areas with high water tables, especially if construction requires excavation.
- E. With regard to crossing of public waters, a permit from the commissioner is required for a road or railroad crossing, or reconstruction, removal, or abandonment of any existing road or railroad crossing, of a public water.
- F. With regard to open space recreation areas, avoid them whenever practicable.

Subp. 4. Construction methods. Construction methods:

- A. Construct new roads so they rest as lightly on the land as feasible, avoiding cuts and fills so as to blend into the natural terrain so that it appears to be a part of the natural landscape.
- B. Reconstruction of an existing public road or railroad should be performed in a manner that would minimize any adverse effect on the natural beauty and environment of the river.
- C. Effective erosion and sedimentation control programs shall be conducted during all clearing, construction, or reconstruction operations in order to prevent the degradation of the river and its adjacent lands.
- D. Construct across wetlands in a manner which minimizes damage to vegetation, and in a manner preventing erosion and sedimentation.
- E. Construct at times when local fish and wildlife are not spawning or nesting.
- Subp. 5. Safety considerations. Applicants must adhere to applicable federal and state safety regulations with regard to new road construction or reconstruction of an existing road.

Subp. 6. Right-of-way maintenance. Right-of-way maintenance:

- A. If possible, natural vegetation of value to fish or wildlife, and which does not pose a safety hazard, shall be allowed to grow in the roadside right-of-way.
- B. Where vegetation has been removed, new vegetation consisting of native grasses, herbs, shrubs, and trees should be planted and maintained on the roadside right-of-way.
- C. Chemical control of vegetation is discouraged. But where such methods are justified, chemicals used and the manner of their use must be in accordance with rules, regulations, and other requirements of all state and federal agencies with authority over their use.
- Subp. 7. Highway waysides. Highway waysides shall be designed in such a manner so as to harmonize with the surroundings.

Statutory Authority: MS s 104.34 subd 2

6105.0210 PUBLIC USE OF WATERS AND LANDS WITHIN WILD, SCENIC, AND RECREATIONAL RIVER LAND USE DISTRICTS.

Subpart 1. Policy. In order to protect the rights of private landowners, to ensure quietude, to prohibit trespassing, to prevent littering, and to maintain the essential quality of wild, scenic, and recreational rivers and their land use

6105.0210 WILD, SCENIC, AND RECREATIONAL RIVERS

districts, the commissioner and local governments shall adopt measures to manage the use and enjoyment of the rivers and their land use districts by the public.

The public use and enjoyment of wild, scenic, and recreational rivers and their land use districts is limited to the public waters and designated publicly owned lands and interests in land within the land use districts. Private lands which may be located within the land use district do not become public in any sense. As otherwise provided in parts 6105.0010 to 6105.0070, private landowners may grant scenic easements in their land to the state of Minnesota. However, unless specifically provided by the parties, no such easement shall give the holder or any beneficiary the right to enter on the land except for enforcement of the easement.

The restrictions set forth in subpart 2 shall not apply to persons who have been authorized by the commissioner or by the appropriate local government to possess such items for the sole purpose of removing such items from the area.

Subp. 2. Restrictions. Restrictions:

- A. Pursuant to Minnesota Statutes, section 609.68, whoever unlawfully deposits garbage, rubbish, offal, or the body of a dead animal, or other litter in or upon any public highway, public waters or the ice thereon, public lands, or without the consent of the owner, private lands or water or ice thereon, may be sentenced to imprisonment for not more than 90 days or to payment of a fine of not more than \$100.
- B. No person shall discharge a firearm while traveling on or using a wild, scenic, or recreational river, except for the purpose of hunting during those times and in those areas in which hunting for protected animals is allowed.
- C. No person traveling over or using publicly owned lands within wild, scenic, or recreational river land use districts shall use trail bikes, all terrain vehicles, or vehicles of a similar nature, provided that snowmobiles may be provided for in accordance with the management plan. This provision shall not apply to the lawful use of such vehicles on public roads and public streets.
- D. Overnight camping, fires, or campfires shall not be allowed on publicly owned lands within wild, scenic, or recreational river land use districts, except in areas posted or designated by the commissioner for such purposes.
- E. No person traveling on or using a wild, scenic, or recreational river shall enter upon private lands within the land use district unless he has permission from the landowner, lessee, or occupant.
- F. Anyone violating any of the provisions of this subpart shall be guilty of a misdemeanor.
- Subp. 3. Water surface zoning. Any regulations which may be necessary to reduce conflicts among users of a particular river, or between users and nearby residents, shall be promulgated as part of the management plan for the river, or as amendments thereto. The boundaries of such areas shall be described with particularity in the management plan.

Statutory Authority: MS s 104.34 subd 2

6105.0220 IMPLEMENTATION OF PROPOSED MANAGEMENT PLAN.

Adoption of the management plan, and adoption or amendment of local ordinances to comply with the management plan, shall be carried out pursuant to the procedures described in Laws of Minnesota 1973, chapter 271, sections 5 and 6.

When the commissioner deems it necessary to expedite the preservation and protection of the designated river, he may request the local authority to initially implement the land use controls described in the adopted management plan by passing an interim zoning resolution, providing such a resolution would be otherwise lawful.

Statutory Authority: MS s 104.34 subd 2

6105.0230 REVIEWS AND CERTIFICATION OF LOCAL LAND USE DECISIONS.

- Subpart 1. Procedure established. In order to ensure that the standards herein are not nullified by unjustified exceptions in particular cases, and to promote uniformity in the treatment of applications for such exceptions, a review and certification procedure is hereby established for certain local land use decisions. These certain decisions consist of any decisions which directly affect the use of land within a wild, scenic, or recreational river land use district, and are one of the following types of action:
- A. Adopting or amending an ordinance regulating the use of land, including rezoning of particular tracts of land.
- B. Granting a variance from a provision of the local land use ordinance which relates to the zoning dimension provisions of part 6105.0110 and any other zoning dimension provisions established in the management plan.
- C. Approving a plat which is inconsistent with the local land use ordinance.
- Subp. 2. Compliance with decision guides. No such action shall be effective unless and until the commissioner has certified that the action complies with the Minnesota Wild and Scenic Rivers Act, the statewide standards and criteria, and the management plan; and conforms to the following decision guides:
- A. A land use ordinance or amendment must comply with the act, the statewide standards and criteria, and the management plan.
 - B. The grant of a variance requires the presence of these conditions:
- (1) The strict enforcement of the land use controls will result in unnecessary hardship. "Hardship" as used in connection with the granting of a variance means the property in question cannot be put to a reasonable use under the conditions allowed by the zoning provisions. Economic considerations alone shall not constitute a hardship if any reasonable use for the property exists under the terms of the ordinance.
- (2) Granting of the variance is not contrary to the purpose and intent of the zoning provisions herein established by these standards and criteria, and is consistent with the comprehensive management plan adopted by the commissioner.
- (3) There are exceptional circumstances unique to the subject property which were not created by the landowner.
- (4) Granting of the variance will not allow any use which is neither a permitted or conditional use in the land use district in which the subject property is located.
- (5) Granting of the variance will not alter the essential character of the locality as established by the management plan.
- (6) Exception: where a setback pattern from the normal high water mark has already been established on both sides of the proposed building site, the setback of the proposed structure may be allowed to conform to that pattern. This provision shall apply only to lots which do not meet the minimum lot width restrictions of the ordinance.
- C. Approval of a plat which is inconsistent with the local land use ordinance is permissible only if the detrimental impact of the inconsistency is more than overcome by other protective characteristics of the proposal.
 - Subp. 3. Procedures for the certification process. Procedures:
- A. A copy of all notices of any public hearings, or where a public hearing is not required, a copy of the application to consider zoning amendments, variances, or inconsistent plats under the local ordinance shall be received by the commissioner at least 30 days prior to such hearings or meetings to consider such actions. The notice or application shall include a copy of the proposed ordinance

6105.0230 WILD, SCENIC, AND RECREATIONAL RIVERS

or amendment, or a copy of the proposed inconsistent plat, or a description of the requested variance.

- B. The local authority shall notify the commissioner of its final decision on the proposed action, within ten days of the decision.
- C. The commissioner shall, no later than 30 days from the time he receives notice of the final decision, communicate to the local authority either certification of approval, with or without conditions, or notice of nonapproval.
 - D. The action becomes effective when and only when either:
- (1) the final decision taken by the local authority has previously received certification of approval from the commissioner; or
- (2) the local authority receives certification of approval after its final decision; or
- (3) thirty days have elapsed from the day the commissioner received notice of the final decision, and the local authority has received from the commissioner neither certification of approval nor notice of nonapproval; or
- (4) the commissioner certifies his approval after conducting a public hearing.
- E. In the case of notice of nonapproval of an ordinance or a variance or an inconsistent plat, either the applicant, or the chief executive officer of the county or municipality, may, within 30 days of said notice, file with the commissioner a demand for hearing. If the demand for hearing is not made within the 30 days, the notice of nonapproval becomes final. Also:
- (1) The hearing shall be held in an appropriate local community within 60 days of the demand for it but not before two weeks' published notice. Notice and the conduct of the hearing and the allocation of costs of the hearing shall be accomplished in the same manner as provided in Minnesota Statutes 1971, section 105.44, subdivisions 5 and 6 as amended.
- (2) Within 30 days after the hearing, the commissioner shall either certify his approval of the proposed action, or deny it. His decision shall be based upon findings of fact made on substantial evidence found in the hearing record. If the commissioner concludes that the proposed action satisfies the standards and criteria of part 6105.0230, subpart 2, then he shall certify his approval; otherwise, he shall deny it.

Statutory Authority: MS s 104.34 subd 2

6105.0240 REVIEW OF APPLICATIONS FOR CONDITIONAL USE PERMITS.

A copy of all notices of any public hearings, or where a public hearing is not required, a copy of the application to consider issuance of a conditional use permit shall be received by the commissioner at least 30 days prior to such hearings or meetings to consider issuance of a conditional use permit. A copy of the decision shall be forwarded to the commissioner within ten days of such action.

Statutory Authority: MS s 104.34 subd 2

6105.0250 COPIES OF PLATS SUPPLIED TO COMMISSIONER.

Copies of all plats within the boundaries of wild, scenic, or recreational river land use districts shall be forwarded to the commissioner within ten days of approval by the local authority.

Statutory Authority: MS s 104.34 subd 2

LOWER SAINT CROIX WATER SURFACE USE

6105.0300 STATUTORY AUTHORITY AND PURPOSE.

These parts are authorized by Minnesota Statutes, section 361.26, subdivi-

sion 2, and are promulgated in order to promote the full use by all of the people, now and in the future, of the water surface of the Lower Saint Croix River in a manner consistent with safety for persons and property and with the enjoyment of the scenic and recreational values which caused the river to be designated a national scenic riverway.

Statutory Authority: MS s 104.25

6105.0310 SCOPE.

These parts apply to the waters of the Lower Saint Croix River from the dam at Taylors Falls to its confluence with the Mississippi River.

Statutory Authority: MS s 104.25

6105.0320 DEFINITIONS.

- Subpart 1. Scope of terms; shall. For the purpose of these rules the word "shall" is mandatory, not permissive, and certain words or terms shall be interpreted as follows.
- Subp. 2. Mile. "Mile" means distance in miles above the confluence of the Saint Croix River with the Mississippi River.
- Subp. 3. Motorboat. "Motorboat" means any watercraft propelled in any respect by machinery, including watercraft temporarily equipped with detachable motors.
- Subp. 4. Slow-no wake. "Slow-no wake" means operation of a motorboat at the slowest possible speed necessary to maintain steerage.
- Subp. 5. Slow speed. "Slow speed" means operation of a motorboat at a leisurely speed, less than planing speed, whereby the wake or wash created by the motorboat is minimal.
- Subp. 6. Watercraft. "Watercraft" means any contrivance used or designed for navigation on water other than duck boat during the duck hunting season, rice boat during the harvest season, or seaplane.

Statutory Authority: MS s 104.25

6105.0330 RESTRICTED SPEED ZONES.

Subpart 1. Slow speed zone. No motorboat shall at any time be operated in excess of a slow speed from the dam at Taylors Falls to the sandbars located approximately at mile 31.0.

- Subp. 2. Slow-no wake speed. No motorboat shall be operated in excess of a slow-no wake speed in the following areas:
- A. at the narrows located approximately at mile 28.6, which is 0.4 miles downstream from the Arcola high bridge;
- B. between the Coast Guard navigational buoys designating location of the navigation channel from the railroad swing bridge located at approximately mile 17.3 to the south side of the southernmost island in the chain of islands located at approximately mile 16.5;
- C. between the Coast Guard navigational buoys designating the Kinnickinnic River delta narrows from approximately mile 6.6 to approximately mile 6.0:
- D. at the Prescott Narrows from the north side of U.S. Highway No. 10 bridge located approximately at mile 0.3 to the confluence of the Saint Croix River with the Mississippi River;
- E. within 100 feet of shore (including the shores of islands) and of swimmers, from sandbars located approximately at mile 31.0 to the confluence of the Saint Croix River with the Mississippi River; and
- F. in that area known as Andersen Bay, located approximately at mile 20.0.

6105.0330 WILD, SCENIC, AND RECREATIONAL RIVERS

Subp. 3. Exception. Any motorboat designated for law enforcement shall be exempt from this part in circumstances involving emergencies or violation of law

Statutory Authority: MS s 104.25

6105.0340 WATER SKIING.

- Subpart 1. Between sunrise and sunset. No watercraft towing a person on water skis, aquaplane, or similar device shall be operated between sunset and sunrise on the Saint Croix River from the dam at Taylors Falls to its confluence with the Mississippi River.
- Subp. 2. Restricted speed zone. No watercraft towing a person on water skis, aquaplane, or similar device shall be operated at any time in any zone designated a restricted speed zone under part 6105.0330; provided, however, that any watercraft launching or landing a person on water skis, aquaplane, or similar device by the most direct route to open water shall be exempt from part 6105.0320, subpart 2, item E.
- Subp. 3. At sandbars. From May 15 through September 15, inclusive, no watercraft towing a person on water skis, aquaplane, or similar device shall operate after 12:00 noon on Saturdays, Sundays, and legal holidays, from the sandbars located approximately at mile 31.0 to the upper end of the federal nine-foot navigation channel approximately at mile 24.5.

Statutory Authority: MS s 104.25; 361.26 subd 2

History: 9 SR 2476

6105.0350 PENALTY.

Any person violating any of the provisions of parts 6105.0300 to 6105.0340 shall be guilty of a misdemeanor.

Statutory Authority: MS s 104.25

LOWER SAINT CROIX NATIONAL SCENIC RIVERWAY

6105.0351 STATEMENT OF POLICY.

In order to protect and preserve the outstanding scenic, recreational, geologic, fish and wildlife, historic, cultural, and other similar values of the Lower Saint Croix National Scenic Riverway in a manner consistent with the National Wild and Scenic Rivers Act, Public Law Number 90-542, and the Federal Lower Saint Croix River Act, Public Law Number 92-560, the commissioner of natural resources does hereby provide minimum standards and criteria for the management and development of the Lower Saint Croix National Scenic Riverway in Minnesota, as authorized by Minnesota Statutes, section 104.25, subdivision 3.

Statutory Authority: MS s 104.25 subd 3

6105.0352 SCOPE.

Subpart 1. Standards and criteria. To achieve the policies declared in part 6105.0351, the commissioner hereby sets forth minimum standards and criteria for the wise management and development of the Lower Saint Croix National Scenic Riverway in parts 6105.0351 to 6105.0550 which include:

- A. designation of the Saint Croix Riverway and establishing rural and urban districts;
- B. rules designating types of land uses compatible with the Saint Croix Riverway;
- C. rules providing minimum dimensions for the size and width of lots suitable for building sites;
- D. rules governing the placement of structures in relation to shorelines, slopes, and blufflines;

- E. rules governing the height and color of structures;
- F. rules governing the alteration of natural shorelands and blufflands;
- G. rules governing the type and placement of sanitary and waste disposal facilities;
 - H. rules governing the subdivision of shorelands and blufflands;
 - I. rules governing marinas and other intrusions in public waters; and
- J. provisions for the administration and enforcement of Saint Croix Riverway ordinances.
- Subp. 2. Adopting ordinances. These standards and criteria provide minimum requirements for the Lower Saint Croix National Scenic Riverway in Minnesota. Local units of government shall have 90 days from the date of promulgation of the standards and criteria for the Lower Saint Croix National Scenic Riverway by the commissioner to adopt Saint Croix Riverway ordinances which reflect local needs and existing conditions, and which are in compliance with these standards and criteria. On the date of adoption of a Saint Croix Riverway ordinance by the local unit of government after approval by the commissioner, the critical area designation and the interim development regulations are no longer in effect for lands and waters under their jurisdiction. If any local unit of government fails to adopt an adequate Saint Croix Riverway ordinance within the 90-day period, the commissioner may adopt such an ordinance for the local unit of government in the manner and with the effect specified in Minnesota Statutes, section 105.485, subdivisions 4 and 5. Nothing shall prevent the local units of government from adopting Saint Croix Riverway ordinances or applying other existing rules or ordinances which are more protective than these minimum standards and criteria.

Statutory Authority: MS s 104.25 subd 3

6105.0353 JURISDICTION.

The standards and criteria for the Lower Saint Croix National Scenic Riverway in Minnesota, as hereby set forth in parts 6105.0351 to 6105.0550, apply to both incorporated and unincorporated areas, public and private lands, and public waters within the riverway boundary established in the Lower Saint Croix River master plan prepared pursuant to Public Law Number 92-560 and Minnesota Statutes, section 104.25.

All federal, state, local, and special governmental units, councils, commissions, boards, districts, agencies, departments, and other authorities shall exercise their powers so as to further the purposes of the federal and state Lower Saint Croix River acts, the master plan, and these standards and criteria.

Statutory Authority: MS s 104.25 subd 3

6105.0354 DEFINITIONS.

- Subpart 1. Scope. For the purpose of these standards and criteria, certain terms or words used herein shall be interpreted as follows: the word "shall" is mandatory, not permissive. All distances, unless otherwise specified, shall be measured horizontally.
- Subp. 2. Accessory use. "Accessory use" means a use subordinate to and serving the principal use on the same lot and customarily incidental thereto, such as vegetative cutting and grading and filling.
- Subp. 3. Agriculture. "Agriculture" means the utilization of land for production of farm crops such as vegetables, fruit trees, grain, and other crops, as well as for the raising of poultry and domestic farm animals.
- Subp. 4. Appurtenance. "Appurtenance" means a structure subordinate to and serving the principal structure on the same lot and customarily incidental thereto such as garages, decks, essential services, signs, docks, and stairways and lifts, except that appurtenance does not include private water supply and sewage and waste disposal systems below the ground.

6105.0354 WILD, SCENIC, AND RECREATIONAL RIVERS

- Subp. 5. **Bluffline.** "Bluffline" means a line along the top of a slope connecting the points at which the slope, proceeding away from the river or adjoining watershed channel, becomes less than 12 percent; except that bluffline does not include the tops of slopes not visible from the river assuming no vegetation cover or the tops of slopes associated with minor undulations or roadside ditches, provided that the construction and presence of any proposed structure near the tops of such slopes will not cause erosion and that the structure will not be visible from the river. The location of the bluffline for any particular property shall be certified by a registered land surveyor or the local authority. More than one bluffline may be encountered proceeding away from the river or adjoining watershed channel. All setbacks required herein shall be applicable to each bluffline.
- Subp. 6. **Building line.** "Building line" means a line measured across the width of the lot at that point where the principal structure is placed in accordance with setback provisions.
- Subp. 7. Channel. "Channel" means a natural or artificial depression of perceptible extent, with a definite bed and banks to confine and conduct flowing water either continuously or periodically.
- Subp. 8. Commissioner. "Commissioner" means the commissioner of natural resources.
- Subp. 9. Conservancy. "Conservancy" means the practice or implementation of policies for the protection and preservation of the natural character of lands for their value to scenic enjoyment, wildlife, water and soil conservation, flood plain management, forestry, and other such purposes.
- Subp. 10. **Dwelling unit.** "Dwelling unit" means a residential accommodation which is arranged, designed, used, or intended for use exclusively as living quarters for one family.
- Subp. 11. Harbor. "Harbor" means a portion of a body of water along or landward of the natural shoreline deep enough for recreational watercraft navigation, and so situated with respect to shoreline features as to provide protection from winds, waves, ice, and currents. Natural harbors consist of bays and estuaries, while artificial harbors are constructed by dredging.
- Subp. 12. Local authority. "Local authority" means that person or body of persons affiliated with a county or municipal government which has authority to take whatever action or decision these standards and criteria are referring to when the term is used, including but not limited to boards of commissioners, councils, boards of adjustment, planning commissions, zoning administrators, and tree inspectors.
- Subp. 13. Lot. "Lot" means a parcel, piece, or portion of land designated by metes and bounds, registered land survey, plat, or other means and separated from other parcels or portions by said description that is recorded in the office of the county register of deeds.
- Subp. 14. Marina. "Marina" means an area of concentrated small craft mooring, where ancillary facilities may be provided for some or all of such services as fueling, sewage pump-out, boat launching, boat repair, and boat storage; except that marina does not mean temporary docks associated with riparian residential development if the mooring area is of a size not to exceed the resource limitations of the site and the needs of the residents of the development.
- Subp. 15. Nonconforming use. "Nonconforming use" means any use of land established before the effective date of a Saint Croix Riverway ordinance which does not conform to the use restrictions of a particular zoning district. This should not be confused with substandard dimensions of a conforming use.
- Subp. 16. Ordinary high-water mark. "Ordinary high-water mark" means a mark delineating the highest water level which has been maintained for a sufficient period of time to leave evidence upon the landscape. The ordinary high-water mark is commonly that point where the natural vegetation changes from predom-

inantly aquatic to predominantly terrestrial. In areas where the ordinary highwater mark is not evident, setbacks shall be measured from the stream bank of the following water bodies that have permanent flow or open water: the main channel, adjoining side channels, backwaters, and sloughs.

- Subp. 17. Planned cluster development. "Planned cluster development" means a pattern of subdivision development which places dwelling units into compact groupings while providing a network of commonly owned or dedicated open space.
- Subp. 18. Public roads. "Public roads" means county, municipal, and township roads and highways which serve or are designed to serve flows of traffic between communities or other traffic-generating areas.
- Subp. 19. Public waters. "Public waters" means any waters of the state which serve a beneficial public purpose as defined in Minnesota Statutes, section 105.37, subdivision 6.
- Subp. 20. Riverway boundary. "Riverway boundary" means a legally described line delineating the landward extent of the Saint Croix Riverway.
- Subp. 21. Saint Croix Riverway. "Saint Croix Riverway" means all lands and public waters within the riverway boundary subject to the standards and criteria for the Lower Saint Croix National Scenic Riverway in Minnesota.
- Subp. 22. Saint Croix Riverway ordinance. "Saint Croix Riverway ordinance" means a set of rules and any amendments thereto, adopted by a local unit of government in accordance with the standards and criteria for the Lower Saint Croix National Scenic Riverway, which regulates the use of land within any particular rural or urban district.
- Subp. 23. Scenic easement. "Scenic easement" means an interest in land, less than fee title, that limits the use of the land for the purpose of protecting the scenic, recreational, and natural characteristics of areas in the Saint Croix Riverway. Unless otherwise expressly and specifically provided by mutual agreement of the parties, the easement shall be: perpetually held for the benefit of the people of Minnesota; specifically enforceable by its holder or any beneficiary; and binding on the holder of the servient estate, his heirs, successors, or assigns. Unless specifically provided by the parties, no such easement shall give the holder or any beneficiary the right to enter on the land except for enforcement of the easement.
- Subp. 24. Screening. "Screening" means the presence of vegetation or topography which makes any structure on any property visually inconspicuous in summer months as viewed from the river.
- Subp. 25. Setback. "Setback" means the minimum horizontal distance between any part of a structure and the ordinary high-water mark or a bluffline.
- Subp. 26. Single family residential. "Single family residential" means the use of a parcel of land for living accommodations including or intending to include a detached building containing one dwelling unit.
- Subp. 27. Slope. "Slope" means all lands between the ordinary high-water mark and the riverway boundary having an angle of ascent or descent of more than 12 percent from the horizontal.
- Subp. 28. Structure. "Structure" means any building or appurtenance thereto, except transmission services.
- Subp. 29. Subdivision. "Subdivision" means improved or unimproved land or lands which are divided for the purpose of ready sale or lease, or divided successively within a five-year period for the purpose of sale or lease, into three or more lots or parcels of less than five acres each, contiguous in area, and which are under common ownership or control.
- Subp. 30. Substandard structure. "Substandard structure" means any structure established before the effective date of a Saint Croix Riverway ordinance

which is permitted within a particular zoning district but does not meet the structure setbacks or other dimensional standards of the ordinance.

- Subp. 31. Transmission services. "Transmission services" means electric power, telephone, and telegraph lines, cables, and conduits that are used to transport large blocks of power, convey intelligence, or transport material between two points. In the case of electrical power, this will generally mean 69 kilovolts or more. For mains or pipelines, this means those conduits used to transport large amounts of gas, liquids, or solids in suspension. This should not be confused with distribution lines, cables, and conduits used to provide power, water, gas, or other essential services to utility company customers.
- Subp. 32. Variance. "Variance" means any modification or variation of the dimensional standards of a Saint Croix Riverway ordinance where it is determined that, because of hardships, strict enforcement of the ordinance is impractical.
- Subp. 33. Visually inconspicuous. "Visually inconspicuous" means difficult to see or not readily noticeable in summer months as viewed from the river.
- Subp. 34. Watercourse. "Watercourse" means a channel in which a flow of water occurs either continuously or intermittently. The term applies to either natural or artificially constructed channels.
- Subp. 35. Wetlands. "Wetlands" means lands which are annually subject to periodic or continual inundation by water and commonly referred to as bogs, swamps, marshes, or sloughs.

Statutory Authority: MS s 104.25 subd 3

6105.0360 ST. CROIX RIVERWAY DESIGNATION AND ESTABLISHMENT OF DISTRICTS.

These standards and criteria designate a Saint Croix Riverway coinciding with the riverway boundary established in the Lower Saint Croix National Scenic Riverway Master Plan. These standards and criteria, as administered by local authorities through the adoption of Saint Croix Riverway ordinances, shall apply to all lands and waters in the Saint Croix Riverway.

For the purpose of these standards and criteria, there shall be two types of districts in the Saint Croix Riverway because of the variation in development patterns:

- A. Rural districts, which consist of those lands in the Saint Croix Riverway in:
 - (1) the unincorporated areas of Chisago County;
 - (2) the unincorporated areas of Washington County;
- (3) Marine-on-Saint Croix, north of the line separating Government Lots 5 and 6 in Section 6; and
- (4) Afton, south of the line separating Government Lots 4 and 5, extended west to the riverway boundary in Sections 22 and 23.
- B. Urban districts, which consist of those lands in the Saint Croix Riverway in the cities of:
 - (1) Taylors Falls;
- (2) Marine-on-Saint Croix, south of the line described in item A, subitem (3);
 - (3) Stillwater;
 - (4) Oak Park Heights;
 - (5) Bayport;
 - (6) Lakeland;
 - (7) Lakeland Shores;
 - (8) Lake Saint Croix Beach;

- (9) Saint Mary's Point; and
- (10) Afton, north of the line described in item A, subitem (4).

The urban and rural districts as established on May 1, 1974, and herein shall not be changed by future incorporation, consolidation, or annexation.

Statutory Authority: MS s 104.25

6105.0370 USE STANDARDS AND CRITERIA.

- Subpart 1. Purpose. The purpose of establishing standards and criteria for uses in the Saint Croix Riverway shall be to protect and preserve existing natural, scenic, and recreational values, to maintain proper relationships between various land use types, and to prohibit new residential, commercial, or industrial uses that are inconsistent with the National Wild and Scenic Rivers Act, and the federal and state Lower Saint Croix River Acts.
- Subp. 2. Permitted uses. All structures associated with the following uses are permitted in the Saint Croix Riverway subject to the dimensional requirements of a Saint Croix Riverway ordinance:
 - A. conservancy;
 - B. agriculture;
 - C. single-family residential;
- D. governmental highway waysides, rest areas, information areas, and scenic overlooks; and
 - E. governmental resource management and interpretive activities.
- Subp. 3. Accessory uses in general. The following standards and criteria are provided to preserve vegetative and topographical screening, and to retard surface runoff, soil erosion, and nutrient loss.
- Subp. 4. Vegetative cutting; permit required. On lands within 200 feet of the ordinary high water mark in rural districts, 100 feet of the ordinary high water mark in urban districts, and 40 feet landward of blufflines and on slopes greater than 12 percent in all districts, there shall be no vegetative cutting of live trees or shrubs without a permit from the local authority. A permit may be issued only if:
- A. the cutting, including topping, involves trees less than six inches in diameter at breast height;
- B. the cutting, including topping, involves vegetation which is not screening any structure from view from the river; and
- C. the essential character, quality, and density of existing growths is preserved and continuous canopy cover is maintained; or
- D. diseased trees are to be removed, and their removal is in the public interest; or
- E. the cutting is necessary for the maintenance of transportation or utility rights-of-way.
- Subp. 5. Vegetative cutting; no permit required. A separate vegetative cutting permit is not required for the following; however, the vegetative cutting shall be accomplished in such a manner that the essential character, quality, and density of existing growths is preserved and continuous canopy cover is maintained as viewed from the river:
- A. clearing the minimum area necessary for a structure, sewage disposal system, and private road and parking area, undertaken pursuant to a validly issued building permit;
- B. maintenance trimming or pruning on any particular property or in transportation or utility rights-of-way;
- C. vegetative cutting in areas of the Saint Croix Riverway not covered under subpart 4, provided that the cutting, including topping, involves vegetation which is not screening any structure from view from the river.

6105.0370 WILD, SCENIC, AND RECREATIONAL RIVERS

- Subp. 6. Grading and filling; permit required. Grading, filling, excavating, or otherwise changing the topography landward of the ordinary high water mark shall not be conducted without a permit from the local authority. A permit may be issued only if:
- A. slopes greater than 12 percent are not altered where erosion and visual scars may result:
- B. earth moving, erosion, vegetative cutting, draining or filling of wetlands, and the destruction of natural amenities is minimized;
- C. the smallest amount of ground is exposed for as short a time as feasible;
- D. temporary ground cover, such as mulch, is used and permanent ground cover, such as sod, is planted;
 - E. methods to prevent erosion and trap sediment are employed; and
 - F. fill is stabilized to accepted engineering standards.
- Subp. 7. Grading and filling; permit not required. A separate grading and filling permit is not required for grading, filling, or excavating the minimum area necessary for a structure, sewage disposal system, and private road and parking area undertaken pursuant to a validly issued building permit. However, the standards and criteria of subpart 6 shall be required as conditions of the building permit.
 - Subp. 8. Conditional uses. Conditional uses:
- A. In urban districts, uses permitted without a rezoning in specific districts by existing local ordinances in effect on May 1, 1974, may be allowed as conditional uses by the local authority, subject to the provisions of part 6105.0510, subpart 2. The local authority shall establish special zoning districts coinciding with the boundaries of zoning districts in effect on May 1, 1974, and shall specify standards and criteria by which conditional uses may be allowed within special zoning districts.
- B. In rural districts, marinas may be allowed as conditional uses by the local authority, subject to the provisions of part 6105.0510, subpart 2, between the Boomsite Highway Wayside and Stillwater, and where provided in part 6105.0410, subpart 1, item B. No other conditional uses shall be allowed in rural districts.
- Subp. 9. Prohibited uses. The following uses shall be prohibited in all districts:
 - A. sand and gravel operations;
 - B. junkyards;
 - C. mobile home parks:
 - D. downhill ski areas:
 - E. marinas upstream from the Boomsite Highway Wayside; and
 - F. all uses not authorized in a Saint Croix Riverway ordinance.
- Subp. 10. Nonconforming uses. Prohibited uses in existence prior to the effective date of adoption of a Saint Croix Riverway ordinance are nonconforming uses and shall not be enlarged or expanded. Under authority permitted by law, local authorities may adopt provisions to regulate and control, reduce the number or extent of, or gradually eliminate nonconforming uses. Local authorities shall provide for the elimination of sanitary facilities inconsistent with part 6105.0390, subpart 3, item B, C, and E over a period of time not to exceed five years from the date of adoption of a Saint Croix Riverway ordinance or where required at an earlier date by existing county shoreland ordinances.
- Subp. 11. Substandard structures. All structures in existence prior to the effective date of adoption of a Saint Croix Riverway ordinance which are permitted within a particular zoning district but do not meet the structure setbacks or

other dimensional standards of the ordinance are substandard structures and shall be subject to the following conditions:

- A. Substandard structures and substandard sanitary facilities shall be allowed to continue.
- B. In no instance shall the extent to which a structure or sanitary facility violates a setback standard be increased.
- C. Any alteration or expansion of a substandard structure which increases the horizontal or vertical riverward building face shall not be allowed unless it can be demonstrated that the structure will be visually inconspicuous in summer months as viewed from the river.
- D. If a substandard structure needs replacing due to destruction, deterioration, or obsolescence, such replacement shall comply with the dimensional standards of a Saint Croix Riverway ordinance.

Statutory Authority: MS s 104.25

6105.0380 DIMENSIONAL STANDARDS AND CRITERIA.

- Subpart 1. Purpose. The purpose of establishing dimensional standards and criteria in the Saint Croix Riverway shall be to protect riverway lands by means of acreage, frontage, setback, and height requirements on development. Specific objectives shall be to maintain the aesthetic integrity of the Saint Croix Riverway's dominant natural setting, to reduce the adverse effects of poorly planned shoreland and bluffland development, to provide sufficient space on lots for sanitary facilities, to minimize flood damage, to prevent pollution of surface and ground water, to minimize soil erosion, and to provide a natural buffer between the river and developed areas.
- Subp. 2. Substandard lots. Lots recorded in the office of the county register of deeds prior to May 1, 1974, that do not meet the requirements of subpart 3, may be allowed as building sites when:
 - A. the proposed use is permitted in the zoning district;
- B. the lot has been in separate ownership from abutting lands since May 1, 1974:
- C. it can be demonstrated that a proper and adequate sewage disposal system can be installed in accordance with the provisions of part 6105.0390, subpart 3; and
- D. the dimensional standards of a Saint Croix Riverway ordinance are complied with to the greatest extent practicable. A Saint Croix Riverway ordinance may, consistent with these standards and criteria, set a minimum size for substandard lots or impose other restrictions on the development of substandard lots.
- Subp. 3. Lot size. For lots created after May 1, 1974, the minimum size shall be:
- A. In rural districts, not less than 2-1/2 acres in area; not less than 200 feet in width at the building line; and not less than 200 feet in width on the side abutting or nearest the river.
 - B. In urban districts:
- (1) where public sewer and water were available as of May 1, 1974: not less than 20,000 square feet in area; not less than 100 feet in width at the building line; and not less than 100 feet in width on the side abutting or nearest the river; and
- (2) where public sewer and water were not available as of May 1, 1974: not less than one acre in area; not less than 150 feet in width at the building line, and not less than 150 feet in width on the side abutting or nearest the river.

Greater densities of development than those specified above may be permitted for planned cluster developments, subject to the provisions of part 6105.0400, subpart 4.

6105.0380 WILD, SCENIC, AND RECREATIONAL RIVERS

- Subp. 4. Number of dwelling units. There shall not be more than one dwelling unit per lot, with the exception of planned cluster developments that shall be subject to the provisions of part 6105.0400, subpart 4.
 - Subp. 5. Structure setbacks. Structure setbacks:
- A. The following minimum setbacks from the ordinary high water mark and blufflines shall apply to all structures and private roads and parking areas, except those specified as exceptions herein:
- (1) In rural districts: not less than 200 feet from the ordinary high water mark and not less than 100 feet from a bluffline.
- (2) In urban districts: not less than 100 feet from the ordinary high water mark and not less than 40 feet from a bluffline.
 - B. Exceptions to the minimum setbacks:
- (1) In rural districts, structure setback from a bluffline may be reduced up to a minimum of 40 feet when it can be demonstrated that no change in the natural appearance of the shoreline, slope, and bluffline will occur and the structure will be visually inconspicuous in summer months as viewed from the river. In reviewing the proposed building site, the local authority, in cooperation with an agent of the commissioner of natural resources, may determine that the structure setback can be varied to within the 40-to-100-foot range from a bluffline if the natural appearance of the shoreline, slope, and bluffline is preserved, and if the applicant agrees to donate a scenic easement to the state. Such scenic easement shall specify that on all land lying from the proposed building line to the river, or property line closest to the river, no destruction, cutting, trimming, or removal of trees, shrubs, bushes, or plants, and no topographic changes of the natural landscape by excavation, drainage, filling, dumping, or any other means shall occur without a written authorization from the commissioner of natural resources.
- (2) Where a substandard setback pattern from the ordinary high water mark or a bluffline has already been established by existing principal dwelling unit structures on adjacent lots on both sides of the proposed building site, the setback of the proposed structure shall be the average setback of the existing dwelling units plus at least 40 feet, or the required minimum setbacks of the particular zoning district, whichever distance is less from the average setback line. This exception shall apply only to substandard lots which do not meet the minimum lot width requirements of part 6105.0380, subpart 3.
- (3) Developments subject to state permits which provide services to the public and which, by their nature, require location on or near public waters shall be subject to the conditions of the state permits as provided in parts 6105.0390 and 6105.0410 to 6105.0440.
- (4) Temporary docks may be allowed as approved by federal, state, or local governments to extend into the water the minimum distance necessary to facilitate the launching or mooring of watercraft during the open-water season.
- (5) Signs may be allowed as approved by federal, state, or local governments which are necessary for the public health and safety. Signs may also be allowed that indicate areas that are available or not available for public use. Outside the minimum setbacks within the Saint Croix Riverway, signs that are otherwise lawful are permitted, provided they will be visually inconspicuous in summer months as viewed from the river.
- (6) Stairways and lifts to enable access from bluffland properties to the water on steep slopes may be allowed by the local authority, provided the disruption of vegetation and topography is kept to a minimum and the structure will be visually inconspicuous in summer months as viewed from the river.
- Subp. 6. Placement of structures. In addition to the setback requirements of subpart 5, placement of structures shall be controlled as follows:
 - A. Structures shall not be permitted on slopes greater than 12 percent,

with the exception of stairways and lifts. Regardless of the number of blufflines on a given property, structures on slopes shall not be permitted. The physical alteration of slopes shall not be permitted for the purpose of overcoming this limitation.

- B. When a floodplain ordinance exists, no structure shall be located in the floodway, as defined in Minnesota Statutes, section 104.02. Outside the floodway, structures shall be placed at an elevation consistent with any applicable floodplain management ordinance. Local units of government lacking such ordinances shall adopt floodplain management regulations in accordance with Minnesota Statutes, section 104.04. Until such adoption, the elevation to which the lowest floor of a structure, including a basement, shall be placed, shall be determined after an evaluation of available flood information, and shall be consistent with the statewide standards and criteria for management of floodplain areas in Minnesota.
- C. The total area of all impervious surfaces on a lot shall not exceed 20 percent of the total lot area.
- Subp. 7. Structure height. The distance between the average ground level at the building line and the uppermost point of the structure shall not exceed 35 feet.
- Subp. 8. Color of structures. The exterior color of new structures, including roofs, shall be of earth or summer vegetation tones, unless completely screened from the river by topography. This standard is recommended when repainting and reroofing existing structures visible from the river.

Statutory Authority: MS s 104.25

6105.0390 SANITARY STANDARDS AND CRITERIA.

- Subpart 1. Purpose. In order to ensure safe and healthful conditions, to prevent pollution and contamination of surface and ground waters, and to guide development compatible with the natural characteristics of blufflands, shorelands, and related water resources, Saint Croix Riverway ordinances shall control individual water supply and waste disposal systems with respect to location, construction, repair, use, and maintenance; and shall control commercial, agricultural, industrial and public waste disposal, and solid waste disposal sites.
- Subp. 2. Water supply. Any public or private supply of water for domestic purposes shall conform to Minnesota Department of Health standards for water quality. Private wells shall be placed in areas not subject to flooding and upslope from any source of contamination.
- Subp. 3. Sewage and waste disposal. Any premises used for human occupancy shall be provided with an adequate method of sewage disposal to be maintained in accordance with acceptable practices.
- A. Public or municipal collection and treatment facilities shall be used where available or feasible.
- B. All private sewage and other sanitary waste disposal systems shall conform to applicable standards, criteria, and rules of the Minnesota Department of Health and the Minnesota Pollution Control Agency, and any applicable local government regulations in terms of size, construction, use, and maintenance.
- C. Location and installation of a septic tank and soil absorption system shall be such that, with reasonable maintenance, it will function in a sanitary manner and will not create a nuisance, endanger the quality of any domestic water supply, nor pollute or contaminate any waters of the state. In determining a suitable location for the system, consideration shall be given to the size and shape of the lot, slope of natural and finished grade, soil permeability, high groundwater elevation, geology, proximity to existing or future water supplies, accessibility for maintenance, and possible expansion of the system.
- D. Septic tank and soil absorption systems shall be set back the following distances:

6105.0390 WILD, SCENIC, AND RECREATIONAL RIVERS

- (1) in rural districts, not less than 200 feet from the ordinary high water mark and not less than 40 feet from a bluffline; and
- (2) in urban districts, not less than 100 feet from the ordinary high water mark and not less than 40 feet from a bluffline.
- E. Soil absorption systems shall not be allowed in the following areas for disposal of domestic sewage:
- (1) low, swampy areas, areas subject to recurrent flooding, or natural spring areas;
- (2) areas where the highest known groundwater table, bedrock, or impervious soil conditions are within four feet of the bottom of the system; and
- (3) areas of ground slope which create a danger of seepage of the effluent onto the surface of the ground.
- F. Saint Croix Riverway ordinances may require or allow alternative methods of sewage disposal, such as holding tanks, privies, electric or gas incinerators, biological and/or tertiary waste treatment plants, or land disposal systems, provided such facilities meet the standards, criteria, and rules of the Minnesota Department of Health and the Minnesota Pollution Control Agency.
- G. Public sewage disposal and commercial, agricultural, and solid waste disposal shall be subject to the standards, criteria, and rules of the Minnesota Pollution Control Agency.

Statutory Authority: MS s 104.25

6105.0400 SUBDIVISIONS.

- Subpart 1. Land suitability. Land may be subdivided only where it is demonstrated by the applicant that all lots are suitable for residential development. No land shall be subdivided which is held unsuitable by the local authority, or the commissioner, for the proposed use because of flooding, inadequate drainage, soil and rock formations with severe limitations for development, severe erosion potential, unfavorable topography, inadequate water supply or sewage disposal capabilities, or any other feature likely to be harmful to the health, safety, or welfare of future residents of the proposed subdivision or of the community.
- Subp. 2. Subdivision standards. The provisions otherwise set forth in parts 6105.0360 to 6105.0440 shall apply to all plats except planned cluster developments.
- Subp. 3. Preliminary plan approval. Preliminary plans for all plats, including planned cluster developments, shall be approved by the commissioner prior to their approval by the local authority.
- Subp. 4. Planned cluster developments. A pattern of subdivision development which places dwelling units into compact groupings may be allowed when the proposed clustering provides a better means of preserving agricultural land, open space, woods, scenic views, wetlands, and other features of the natural environment than traditional subdivision development. Except for minimum setbacks and height limits, altered dimensional standards may be allowed as exceptions to Saint Croix Riverway ordinances for planned cluster developments provided:
- A. the number of dwelling units allowed shall not exceed 50 percent more than the total number of dwelling units allowed if the development was based on the minimum lot size requirements for a single-family residential subdivision;
- B. open space is preserved, including at least 50 percent of the length of shoreland or bluffland frontage as viewed from the river on which the placement of structures is otherwise permitted in part 6105.0380;
- C. temporary docks, if allowed, shall be centralized and of a size not to exceed the needs of the residents of the development;

D. central sewage facilities, if allowed, shall meet the applicable standards, criteria, or rules of the Minnesota Department of Health, the Minnesota Pollution Control Agency, and any applicable local government regulations; and

E. the provisions otherwise set forth in parts 6105.0360 to 6105.0440 shall apply to all planned cluster developments.

Subp. 5. Public hearings required. Public hearings shall be held in accordance with part 6105.0530, subpart 2 to consider all plats, including planned cluster developments.

Statutory Authority: MS s 104.25

6105,0410 MARINAS.

Subpart 1. **District location.** New marinas may only be allowed between the Boomsite Highway Wayside and Stillwater and downstream from the northern city limits of Stillwater in urban districts.

Exception: for rural districts downstream from Stillwater, where marina proposals have water permits pending and/or environmental assessments or impact statements have been ordered under the state or federal environmental impact statement process before the date of notice of hearing for these standards and criteria, the prohibition of marinas does not necessarily apply. These marina proposals may be permitted, modified, or denied on the basis of water permit hearings. This exception shall not be construed to limit or restrict any federal or state agency or court from basing a decision in any permit proceeding on the intent and purposes of the National Wild and Scenic Rivers Act (Public Law Number 92-560); Minnesota Statutes, section 104.25, subdivision 3; and any other applicable state or federal statutes and regulations.

Subp. 2. **Design standards.** New marinas or marina expansions may be permitted only if they are in the public interest, their size does not exceed the resource limitations of the site, and their design involves utilization of existing harbors in the watercourse or construction of harbors landward of the watercourse.

The design of a marina shall allow for screening between the harbor and the main channel of the watercourse so as to make marina facilities visually inconspicuous in summer months as viewed from the river.

An alternative to use of the water surface for new marinas or marina expansions could be the provision of drydocking facilities for the storage of boats during the open-water season.

- Subp. 3. Permit requirements. No construction or development associated with a marina shall begin until all of the following authorizations have been obtained by the applicant:
- A. Land authorization. Marinas must be listed as a conditional use in a Saint Croix Riverway ordinance. For uses and structures above the ordinary high-water mark associated with a marina, a public hearing shall be held by the local authority to consider a marina as a conditional use in accordance with part 6105.0530, subpart 2. The local authority may approve or deny the marina as a result of the public hearing. If the local authority approves the marina, final issuance of the local permit shall be conditioned upon the granting of all state and federal permits required for a marina.
 - B. Water authorization.
- (1) Minnesota Statutes, section 105.42 requires a permit from the commissioner to change the course, current, or cross-section of public waters wholly or partly within the state in the Saint Croix Riverway by any means, including, but not limited to, filling, excavating, or placing of any materials in or on the beds of public waters.
- (2) Under section 10 of the River and Harbor Act of 1899 and/or section 404 of the Federal Water Pollution Control Act Amendments of 1972,

6105.0410 WILD, SCENIC, AND RECREATIONAL RIVERS

a permit for structures and/or fill is also required from the Army Corps of Engineers.

- (3) If the local authority grants the conditional use permit, then prior to the issuance of a permit required by Minnesota Statutes, section 105.42 for the construction, reconstruction, or expansion of a marina in the Saint Croix Riverway, the commissioner may hold a public hearing as provided by Minnesota Statutes, chapter 105.
- (4) Preservation of existing screening, or the establishment of adequate screening shall be a primary consideration of the commissioner in reviewing marina permit applications in the Saint Croix Riverway. Aesthetic incompatibility with the purposes of these standards and criteria shall be adequate justification for denial of a permit application by the commissioner.
- (5) Shoreline protective structures authorized by permit, such as rock riprap revetments, shall be of natural earth color tones so as to be visually inconspicuous from the river.
- (6) Below the ordinary high-water mark in the watercourse outside of harbors, no permanent pilings, piers, docks, levees, jetties, breakwaters, or the like shall be authorized for marinas.
- C. Sanitary authorization. All fueling and sanitary facilities associated with a marina shall conform to applicable standards, criteria, and rules of the Minnesota Department of Health and the Minnesota Pollution Control Agency, and any applicable local government regulations in terms of location, size, construction, use, and maintenance.

Statutory Authority: MS s 104.25

6105.0420 ALTERATIONS IN PUBLIC WATERS.

Changing the course, current, or cross-section of public waters requires a permit from the commissioner of natural resources under Minnesota Statutes, section 105.42. The standards in part 6105.0410, subpart 3, item B, subitems (4) to (6) shall apply to any alterations in public waters.

Under section 10 of the River and Harbor Act of 1899 and/or section 404 of the Federal Water Pollution Control Act Amendments of 1972, a permit for any structure and/or fill is also required from the Army Corps of Engineers.

Prior to the issuance of a permit for alterations in public waters, the commissioner may hold a public hearing in the manner provided by Minnesota Statutes, chapter 105.

Statutory Authority: MS s 104.25

6105.0430 TRANSMISSION SERVICES.

A permit from the commissioner is required pursuant to Minnesota Statutes, section 84.415 or 105.42 before transmission services may cross state-owned lands or public waters.

Rules of the Department of Natural Resources relating to utility crossings of public lands and waters, parts 6135.0100 to 6135.1800, shall apply to proposed transmission services crossings of state-owned lands and public waters. The performance standards in these rules as they relate to transmission services shall apply when securing approval from the local authority to cross other lands in the Saint Croix Riverway.

Prior to the issuance of permit for a transmission services crossing of state-owned lands or public waters in the Saint Croix Riverway, the commissioner may hold a public hearing in the manner provided by Minnesota Statutes, chapter 105.

Statutory Authority: MS s 104.25

6105.0440 PUBLIC ROADS.

A permit from the commissioner is required pursuant to Minnesota Statutes, section 105.42 before construction, reconstruction, removal, or abandonment of any road or railroad crossing of public waters. In reviewing permit applications required for road or railroad crossings, consideration shall be given to crossings with or adjacent to existing facilities, such as roads and utilities.

Rules of the Department of Natural Resources relating to the wild, scenic, and recreational rivers system, part 6105.0200 shall apply to road crossings of public waters. The performance standards in these rules as they relate to public roads shall also apply when securing approval from the local authority to cross other lands in the Saint Croix Riverway.

Prior to the issuance of a permit for road crossing of public waters in the Saint Croix Riverway, the commissioner may hold a public hearing in the manner provided by Minnesota Statutes, chapter 105.

Statutory Authority: MS s 104.25

ADMINISTRATION AND ENFORCEMENT OF SAINT CROIX RIVERWAY ORDINANCES

6105,0500 JOINT EXERCISE OF POWERS.

In order to facilitate more logical, consistent, and efficient administration of Saint Croix Riverway ordinances, counties and cities are encouraged, whenever feasible and practicable, to enter into joint powers agreements with adjacent or otherwise similarly situated local units of government for the purpose of jointly administering and enforcing Saint Croix Riverway ordinances pursuant to the procedures and authority of Minnesota Statutes, sections 394.32 and 471.59.

Statutory Authority: MS s 104.25

6105.0510 LOCAL PERMIT PROCEDURES.

Subpart 1. Permitted uses. In order to facilitate orderly and efficient administration and enforcement of Saint Croix Riverway ordinances, local units of government shall establish permit procedures for permitted and accessory uses and associated structures.

Subp. 2. Conditional uses. In accordance with the provisions of part 6105.0370, subpart 8, conditional uses are subject to the following procedures:

A. establishment of special zoning districts, conditional uses, and specific standards and criteria by which conditional uses may be allowed, shall be approved by the commissioner prior to adoption of a Saint Croix Riverway ordinance; and

B. public hearings shall be held in accordance with part 6105.0530, subpart 2 to consider conditional use permits.

Statutory Authority: MS s 104.25

6105.0520 VARIANCES.

Variances shall only be granted where there are particular hardships which make the strict enforcement of a Saint Croix Riverway ordinance impractical. Hardship means the proposed use of the property and associated structures in question cannot be established under the conditions allowed by a Saint Croix Riverway ordinance; the plight of the landowner is due to circumstances unique to his property, not created by the landowner after May 1, 1974; and the variance, if granted, will not alter the essential character of the locality. Economic considerations alone shall not constitute a hardship if a reasonable use for the property and associated structures exists under the conditions allowed by a Saint Croix Riverway ordinance. In addition, no variance shall be granted that would permit any use that is prohibited in a Saint Croix Riverway ordinance in which the subject property is located. Conditions may be imposed in the granting of

6105.0520 WILD, SCENIC, AND RECREATIONAL RIVERS

variances to ensure compliance and to protect adjacent properties and the public interest, especially in regard to the view from the river.

Statutory Authority: MS s 104.25

6105.0530 PUBLIC HEARINGS.

- Subpart. 1. Requirement. In addition to public hearings required by Minnesota Statutes, sections 375.51 and 462.357, prior to the adoption of a Saint Croix Riverway ordinance or amendments thereto, public hearings shall be held before any conditional use permit, any variance, and any proposal for a subdivision is approved or denied in the Saint Croix Riverway by the local authority.
- Subp. 2. Requirements of the applicant. The applicant shall submit sufficient copies of the following information to the local authority 30 days prior to the public hearing on the application for a conditional use, variance, or subdivision:
- A. Plat of survey showing the property location, boundaries, dimensions, elevations, blufflines, utility and roadway corridors, the ordinary high water mark, floodway, and floodplain.
- B. The most recent aerial photo of the property with property lines drawn in.
- C. Location of existing and proposed structures including height and setback dimensions.
- D. Location of existing and proposed alterations of vegetation and topography.
 - E. Adjoining water-oriented uses.
- F. Suitability of the area for on-site waste disposal. Type, size, and location of the system shall be indicated. If a public or municipal wastewater collection and treatment system is to be utilized, the applicant must submit a written agreement from the municipality or sanitary authority indicating that the system has the capacity to handle the development.
 - G. Water supply system.
 - H. An estimate of permanent and transient residents.
- Subp. 3. Review of application. No less than 20 days prior to the public hearing, the local authority shall send copies of the above information to the following agencies for review and comment: Department of Natural Resources, county or city planning commission, regional planning commission, and Minnesota-Wisconsin Boundary Area Commission.
- Subp. 4. Hearing record and decision. The hearing record shall contain the comments of the agencies listed in subpart 3 and any other interested parties when such comments have been submitted. The decision by the lcoal authority shall address the following items:
- A. preserving the scenic and recreational resources of the Saint Croix Riverway, especially in regard to the view from and use of the river;
 - B. the maintenance of safe and healthful conditions:
- C. the prevention and control of water pollution, including sedimentation;
- D. the location of the site with respect to floodways, floodplains, slopes, and blufflines;
- E. the erosion potential of the site based on degree and direction of slope, soil type, and vegetative cover;
 - F. potential impact on game and fish habitat;
 - G. location of the site with respect to existing or future access roads;
- H. the amount of wastes to be generated and the adequacy of the proposed disposal systems;
- I. the anticipated demand for police, fire, medical, and school services and facilities; and

- J. the compatibility of the proposed development with uses on adjacent land.
- Subp. 5. Forwarding the decision. A copy of the final decision by the local authority on the application for a conditional use, variance, or subdivision shall be forwarded to the commissioner within ten days of such action.

Statutory Authority: MS s 104.25

6105.0540 CERTIFYING CERTAIN ACTIONS.

- Subpart 1. In general. In order to ensure that the standards and criteria herein are not nullified by unjustified exceptions in particular cases, and to promote uniformity in the treatment of applications for such exceptions, a review and certification procedure is hereby established for certain land use decisions. These certain decisions consist of any decisions which directly affect the use of the land in the Saint Croix Riverway, and are one of the following types of action:
- A. Adopting or amending a Saint Croix Riverway ordinance regulating the use of land, including rezoning of particular tracts of land.
- B. Granting a variance from the provisions of a Saint Croix Riverway ordinance which relates to the dimensional standards and criteria of part 6105.0380.
- Subp. 2. Effective date of action. No such action becomes effective unless and until the commissioner has certified that the action complies with the intent of the National Wild and Scenic Rivers Act, the federal and state Lower Saint Croix River acts and the master plan adopted thereunder, and these standards and criteria. In determining the acceptability of the proposed action, the items in part 6105.0530, subpart 4 shall also be considered.
 - Subp. 3. Certification process. Certification process:
- A. A copy of all notices of any public hearings to consider adoption or amendment of a Saint Croix Riverway ordinance, or variance application shall be received by the commissioner at least 20 days prior to such hearings to consider such actions. The notice shall include a copy of the proposed Saint Croix Riverway ordinance or amendments, or a description of the requested variance.
- B. The local authority shall notify the commissioner of its final decision on the proposed action within ten days of the decision.
- C. The commissioner shall, no later than 30 days from the time he receives notice of the final decision, communicate to the local authority either certification of approval, with or without conditions; or notice of nonapproval.
 - D. The action becomes effective when and only when either:
- (1) the final decision taken by the local authority has previously received certification of approval from the commissioner;
- (2) the local authority receives certification of approval after its final decision;
- (3) 30 days have elapsed from the day the commissioner receives notice of the final decision, and the local authority has previously received from the commissioner neither certification of approval nor notice of nonapproval; or
- (4) the commissioner certifies his approval after conducting a public hearing.
- E. In the case of notice of nonapproval of a Saint Croix Riverway ordinance, amendment, or variance, either the local authority or the applicant may, within 30 days of said notice, file with the commissioner a demand for hearing. If the demand for hearing is not made within the 30 days, the notice of nonapproval becomes final. If a public hearing is demanded:
- (1) The hearing shall be held in the appropriate local community within 60 days of the demand for it but not before two weeks' published notice. Notice and the conduct of the hearing and the allocation of costs of the hearing shall be accomplished in the same manner as provided in Minnesota Statutes, section 105.44, subdivisions 5 and 6.

5258

6105.0540 WILD, SCENIC, AND RECREATIONAL RIVERS

(2) Within 30 days after the hearing, the commissioner shall either certify his approval of the proposed action, or deny it. His decision shall be based upon findings of fact made on substantial evidence found in the hearing record. If the commissioner concludes that the proposed action satisfies the criteria of subpart 2, then he shall certify his approval; otherwise he shall deny it.

Statutory Authority: MS s 104.25

6105.0550 IMPLEMENTATION AND ENFORCEMENT ASSISTANCE.

The Department of Natural Resources shall provide assistance to the local units of government under the jurisdiction of the federal and state Lower St. Croix River Acts to implement and enforce St. Croix Riverway ordinances adopted pursuant to these standards and criteria.

Statutory Authority: MS s 104.25

MANAGEMENT PLAN FOR THE KETTLE RIVER

6105.0600 STATUTORY AUTHORITY.

Parts 6105.0600 to 6105.0760 are authorized by Minnesota Statutes 1974, section 104.35.

Statutory Authority: MS s 104.35

6105.0605 DESIGNATION OF RIVER.

That portion of the Kettle River from the Carlton-Pine county line to its confluence with the Saint Croix River is designated a component of the Minnesota wild and scenic rivers system.

Statutory Authority: MS s 104.34; 104.35

History: 12 SR 365

6105.0610 SCOPE.

Parts 6105.0600 to 6105.0760 apply to those portions of the river and its designated wild and scenic river land use districts indicated by the land use district legal descriptions of part 6105.0730.

Statutory Authority: MS s 104.34; 104.35

History: 12 SR 365 6105.0620 PURPOSE.

Parts 6105.0600 to 6105.0760 provide standards and criteria for state and local management of the designated land use districts of the Kettle River wild and scenic river. They establish the manner in which public recreational use of the river and public and private development of the land use districts may take place.

Statutory Authority: MS s 104.34; 104.35

History: 12 SR 365

6105.0625 CLASSIFICATION OF RIVER.

The Kettle River from the Carlton-Pine county line downstream to the Kettle River dam site at Sandstone is classified as scenic. The Kettle River from the dam downstream to its confluence with the Saint Croix River is classified as wild.

Statutory Authority: *MS s 104.34; 104.35*

History: 12 SR 365

6105.0630 RECREATION MANAGEMENT.

Subpart 1. **Policy.** As provided for in the management plan, the recreation management policy is to provide for the orderly use of public lands and waters within the wild and scenic river land use districts. The development of selected

land- and river-oriented recreational facilities and the maintenance of these will help protect the rights of private landowners, ensure quietude, prohibit trespassing, and maintain the essential quality of wild and scenic river land use districts, as provided for in part 6105.0210.

- Subp. 2. **Design specifications.** As provided for in part 6105.0100, subpart 3 and the Kettle River management plan, the development of public or private recreational facilities within the wild or scenic river land use districts shall conform to the design specification guidelines as shown on in part 6105.0760, subparts 1 to 6.
- Subp. 3. Camping. No public river-oriented camping facilities will be provided in close proximity to private recreational developments which are designed to serve the public demand for these.
- Subp. 4. Corridor trails. No Department of Natural Resources state corridor trails shall be established in either the wild or scenic river land use districts other than those identified in the Kettle River management plan.
- A. The Kettle River crossing for the Minnesota-Wisconsin Boundary Trail shall be by a temporary bridge. The exact location, nature, and design of the crossing shall conform to the provisions of parts 6105.0190 and 6105.0200.
- B. If additional recreational trails are desired by local residents and landowners, it is recommended that these be developed through the Department of Natural Resources trail assistance programs. Through the department's trail assistance programs, funds for local trail development and maintenance are made available to local units of government.
- C. Existing state trails will not be closed, and new trails within state management units may be developed in conformity with the guidelines shown in part 6105.0760, subpart 1.
- Subp. 5. Regulation of use. The recreational use of the Kettle River and adjacent public lands will be regulated where necessary to ensure that the use does not adversely affect the values for which the river qualified for designation.
- Subp. 6. Management maps. The commissioner of natural resources adopts the recreation management maps, plates 1 to 8 in part 6105.0700 for the protection recreational use, and management of public lands or interests in land, for the Kettle River and its adjacent lands within the wild and scenic river land use districts.
- Subp. 7. Funds and litter patrols. The Division of Parks and Recreation shall allocate funds for maintenance of the Kettle River, and its adjacent lands, from the department's river development and maintenance account; and that the possibility of using local volunteer litter patrols be investigated as a means of supplementing the department's maintenance program.
- Subp. 8. Allocation of responsibilities. The department's enforcement division shall enter into discussions with the local units of government concerning the delineation of responsibilities for enforcement of applicable wild and scenic river regulations.
- Subp. 9. Use study. The Division of Parks and Recreation shall arrange for a recreational use study of the Kettle River.

Statutory Authority: MS s 104.35

6105.0640 LAND MANAGEMENT.

Subpart 1. Permitted utility crossings. No permit will be issued for a utility crossing of the designated land use districts of the Kettle River, except for those utility crossings identified below:

- A. County State Aid Highway (CSAH) 46 crossing;
- B. CSAH 52 crossing:
- C. CSAH 41 crossing;

6105.0640 WILD, SCENIC, AND RECREATIONAL RIVERS

- D. CSAH 61 crossing;
- E. CSAH 33 crossing;
- F. Section 14-15, Township 40N, Range 20W power line crossing; and
- G. Township road bridge crossing in SW 1/4 Section 10, T44N-R20W.

Further, utility crossings are particularly inappropriate within the wild river land use district. However, additional crossings would be allowed at the existing line crossing (Section 14-15, Township 40N, Range 20W) only if the preferred alternative of using a crossing above the designated area or using one of the corridors in the scenic portion of the river would generate even greater adverse environmental effects and if the crossings can be installed without significant additional right-of-way clearing within the land use district.

- Subp. 2. Tributaries. The designated tributaries referred to in parts 6105.0110, subpart 3, item B, subitem (3) and 6105.0120 shall be:
 - A. Birch Creek:
 - B. Moose River;
 - C. Willow River;
 - D. Pine River;
 - E. Cane Creek:
 - F. Wolf Creek:
 - G. Deer Creek:
 - H. Fox Brook;
 - I. Grindstone River;
 - J. Cedar Creek;
 - K. Deer Brook; and
 - L. Kennedy Brook.
- Subp. 3. Management area. The commissioner of natural resources adopts the land use district legal descriptions of part 6105.0730 according to part 6105.0070, subpart 2 for the protection and management of lands within the wild and scenic river land use districts.
- A. The regulations contained in parts 6105.0010 to 6105.0250 shall be applicable to all unincorporated lands, at the time of designation, within the wild and scenic river land use districts, except for those under federal jurisdiction.
- B. The lands or interests in land recommended to be acquired in this plan will be acquired where funds are available for such purchases from willing sellers, as provided for in Minnesota Statutes, section 104.37.
- C. The land use regulations contained in parts 6120.2600 to 6120.3900 shall be applied to all incorporated lands, and shall be administered in conformity with the provisions of parts 6105.0220 to 6105.0250, as applicable.
- D. Because acquisition of land, or interests in land, is from willing sellers, at the appraised value, some lands recommended for scenic easement acquisition may be purchased in fee title. This change from the recommended acquisition would be based on the mutual agreement by and between the state of Minnesota and the landowner(s). Furthermore, additional lands, or interests in land, may be purchased in order to further the policies established in Minnesota Statutes, chapter 271 and this management plan.
- E. Land exchanges will be expedited, wherever feasible, in order to acquire lands within the land use district boundaries. These exchanges will be expedited in the manner prescribed by state law. However, land exchanges will not be recommended if such exchanges would adversely affect other Department of Natural Resources management programs.

Statutory Authority: MS s 104.34; 104.35

History: 12 SR 365

and

WILD, SCENIC, AND RECREATIONAL RIVERS 6105.0650

6105.0650 ADMINISTRATION OF PLAN.

Subpart 1. Pine County. Pine County shall enact or amend ordinances and maps as necessary to:

A. establish the wild river and scenic river land use districts identified in the land use district legal descriptions of part 6105.0730 within Pine County; and

- B. conform to the provisions of parts 6105.0010 to 6105.0250.
- Subp. 2. Willow River, Rutledge, and Sandstone. The municipalities of Willow River, Rutledge, and Sandstone shall enact or amend ordinances as necessary to:
- A. Establish the scenic river land use districts as delineated for their jurisdictions in the land use district legal descriptions.
- B. Conform to the provisions of parts 6105.0010 to 6105.0090 and 6105.0110 to 6105.0250 with the following exceptions to the dimensional standards and provisions of these parts:
 - (1) Minimum lot size, 20,000 square feet;
 - (2) Minimum structure setback, 75 feet;
 - (3) Minimum lot width at OHW and structure setback, 100 feet;
 - (4) Minimum on-site sewage treatment system setback, 50 feet.

No clearcutting of trees within 75 feet of the OHW of the river and designated tributaries.

- C. Conform to the provisions and administrative procedures of parts 6105.0010 to 6105.0070; 6105.0130 to 6105.0200; and 6105.0210 to 6105.0250.
- Subp. 3. More protective rules. Nothing in parts 6105.0010 to 6105.0250 or this management plan shall preclude Pine county or its subdivisions or the municipalities of Willow River, Rutledge, or Sandstone from adopting regulations more protective than those adopted in this management plan, subject to approval by the commissioner of Natural Resources.
- Subp. 4. Department assistance. The Department of Natural Resources shall assist the local units of government in the implementation of parts 6105.0010 to 6105.0250, in accordance with the provisions of Minnesota Statutes 1974, section 104.36, subdivision 2. The Department of Natural Resources shall delineate the land use district boundaries on the appropriate zoning maps, for the affected local units of government.


Statutory Authority: MS s 104.34; 104.35

History: 12 SR 365

6105.0700 [Repealed, 12 SR 365]

6105.0710 WILD, SCENIC, AND RECREATIONAL RIVERS


6105.0710 RECREATION MANAGEMENT MAPS. Subpart 1. Plate 1.





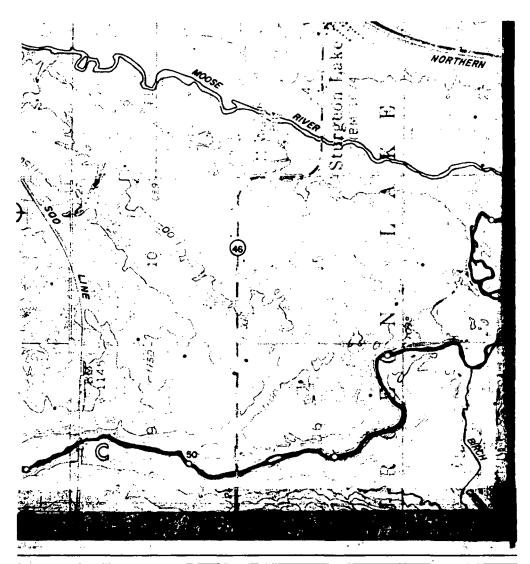


5263



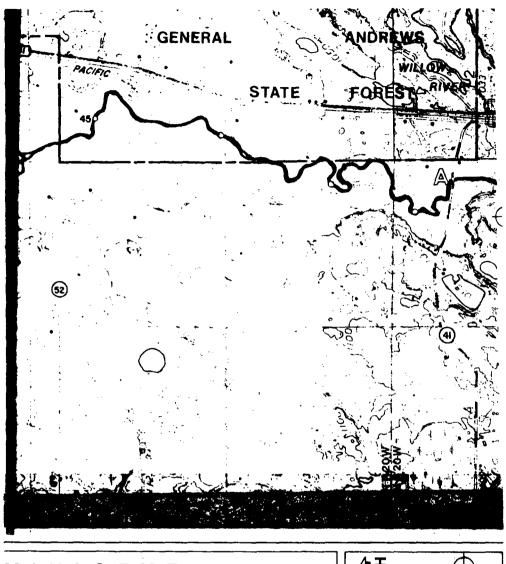
6105.0710 WILD, SCENIC, AND RECREATIONAL RIVERS

Subp. 2. Plate 2.

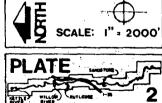




		REC	REAT	ION
	PROPOSED	EXISTING	FACILITY	
	P	P	PORTAGE	•
	Æ	an 🦰 sagar	ACCESS	
•	C .	C	CANOE CAMP	SITE
	H	4 4	HIKING CAMP	








6105.0710 WILD, SCENIC, AND RECREATIONAL RIVERS

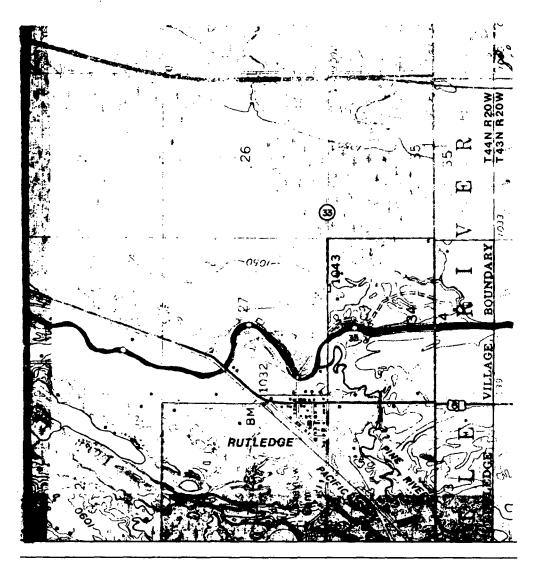
Subp. 3. Plate 3.





	REC	REATION
PROPOSED.	EXISTING	FACILITY
P	P	PORTAGE
Æ.	A	ACCESS
C	C	CANOE CAMPSITE
 	Н	HIKING CAMPSITE

5267 WILD, SCENIC, AND RECREATIONAL RIVERS 6105.0710

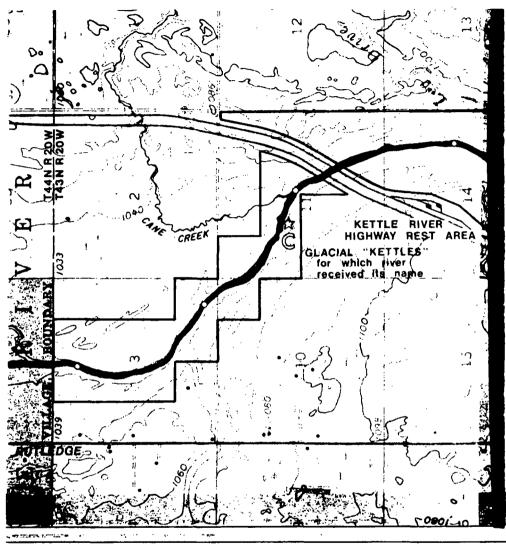


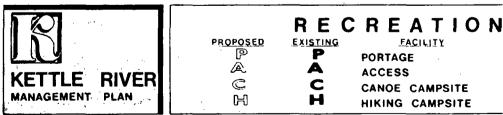
PROPOSED	EXISTING	M E N T	SCALE: 1" = 2000'
* 60 6 0 6 6 6 6 6 6 6 6 6 6 6 6 6 6 6 6		HIKING TRAIL Multi-Use Trail Twin City-Duluth Trail	PLATE
☆	*	HISTORIC SITE	ARTHER WILLOW NUTLEDOR 1-28 3

Copyright © 1989 by the Revisor of Statutes, State of Minnesota. All Rights Reserved.

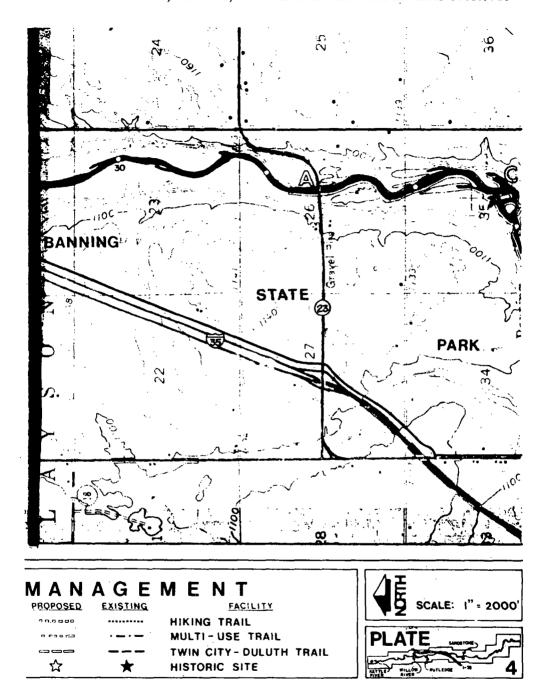
6105.0710 WILD, SCENIC, AND RECREATIONAL RIVERS

Subp. 4. Plate 4.



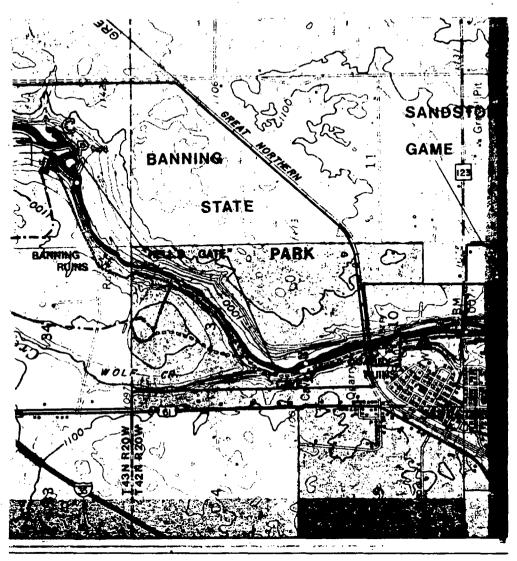


5269



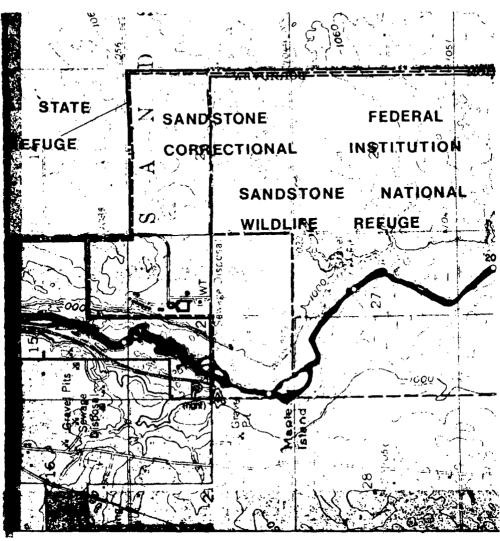
6105.0710 WILD, SCENIC, AND RECREATIONAL RIVERS

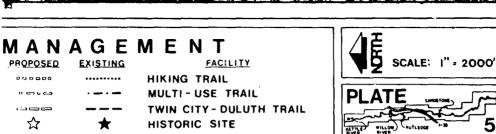
Subp. 5. Plate 5.





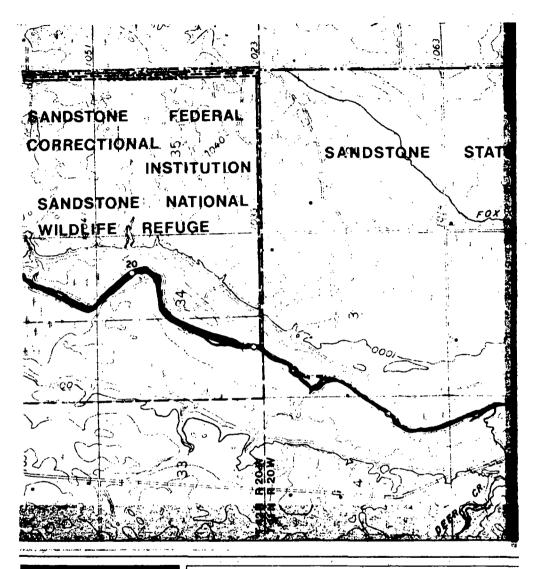
	RECREATION	1
PROPOSED	EXISTING FACILITY	
· P	P PORTAGE	
<u>A</u>	A ACCESS	
. C	C CANOE CAMPSITE	
 	H HIKING CAMPSITE	





6105.0710 WILD, SCENIC, AND RECREATIONAL RIVERS

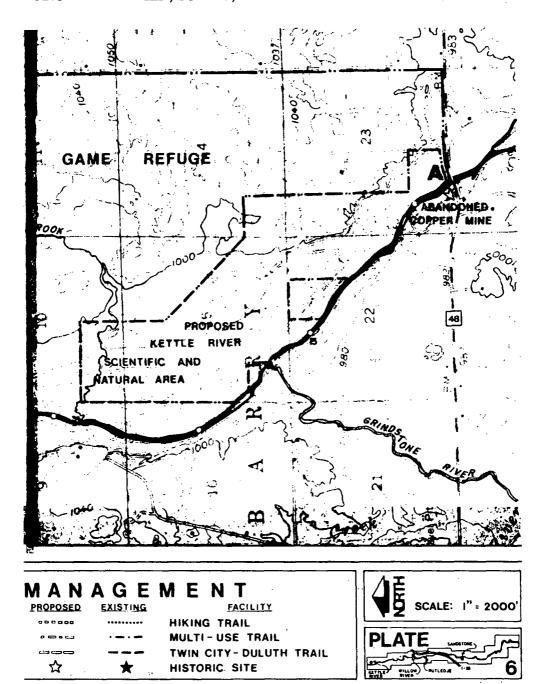
Subp. 6. Plate 6.



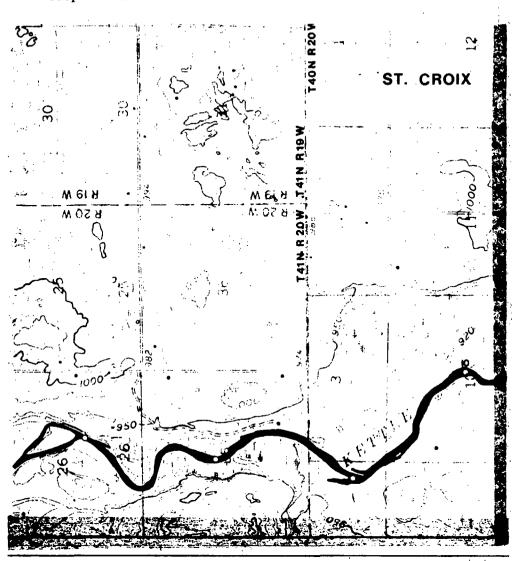


	REC	REATION
PROPOSED	EXISTING	FACILITY
P	P	PORTAGE
Æ	A	ACCESS
C	C	CANOE CAMPSITE
K;		HIKING CAMPSITE

5273

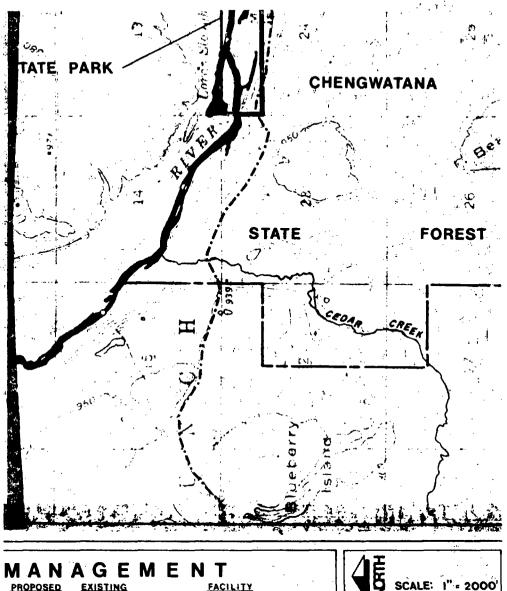


Subp. 7. Plate 7.



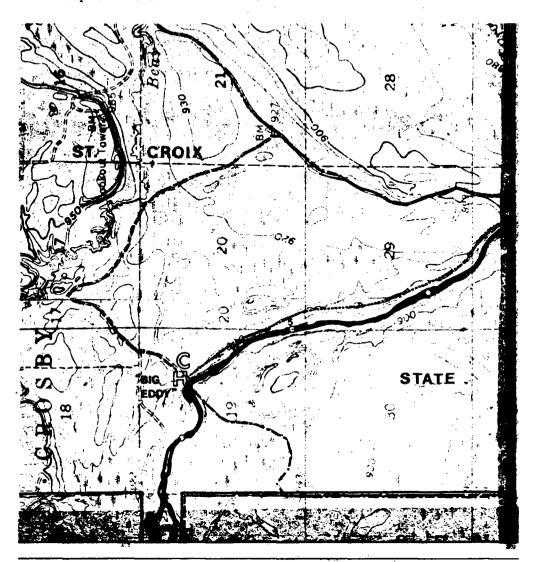


	REC	REATION
PROPOSED	EXISTING	<u>FACILITY</u>
P	P	PORTAGE
A	A	ACCESS
, C	C	CANOE CAMPSITE
0 +0	Н	HIKING CAMPSITE



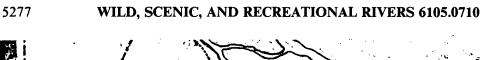
MANAGE PROPOSED EXISTING	MENT FACILITY HIKING TRAIL	SCALE: 1" - 2000'
·	MULTI - USE TRAIL TWIN CITY - DULUTH TRAIL HISTORIC SITE	PLATE 7

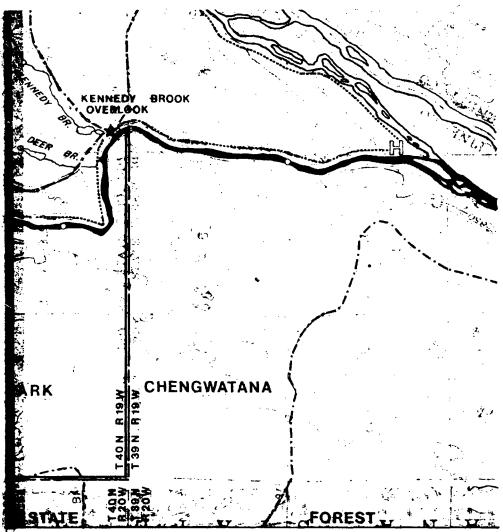
Subp. 8. Plate 8.



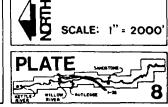


	REC	REATION
PROPOSED	EXISTING	FACILITY
P	P	PORTAGE
/A /	A	ACCESS
. ©	C	CANOE CAMPSITE
H	H	HIKING CAMPSITE









Statutory Authority: MS s 104.35

6105.0720 WILD, SCENIC, AND RECREATIONAL RIVERS

6105.0720 PROPERTY DESCRIPTIONS AND ACREAGE.

River Mile	e Acreage
0-1	106.74
1-2	263.77
2-3	300.20
3-4	316.02
4-5	319.50
5-6	288.05
6-7	301.56
7-8	320.00
8-9	300.00
9-10	320.00
10-11	310.00
11-12	268.45
12-13	320.00
13-14	319.00
. 14-15	317.00
15-16	320.00
16-17	300.00
17-18	310.00
18-19	309.89
19-20	310.00
20-21	310.00
21-22	310.00
22-23	296.00
23-24 24-25	265.00
24-25 25-26	271.50
25-26 26-27	280.00 318.71
27-28	286.36
28-29	316.44
29-30	258.89
30-31	242.11
31-32	305.23
31-32 32-33	316.66
33-34	299.36
34-35	295.49
35-36	265.81
36-37	294.59
37-38	226.81
38-39	301.62
39-40	311.81
40-41 41-42	289.22
41-42	285.66 244.46
43-44	303.37
44-45	317.65
45-46	311.78
46-47	319.11
47-48	310.95
48-49	316.95
49-50	318.27
50-51	289.20
51-52	299.74
	TOTAL 15 208 02

TOTAL - 15,298.93

Statutory Authority: MS s 104.35

6105.0730 LAND USE DISTRICT ACREAGE.

		E DISTRICT ACREAGE.	C T 45 N D 20
		I - R 20 W. The land use district acreage	e for T 45 N - R 20
W is	as follows:		
A.	Section 4	Government Lot 3	45.34 acres
		Government Lot 2	19.20 acres
	•	Government Lot 10	31.96 acres
		W 1/2 SWNE	20.00 acres
			34.54 acres
		Government Lot 9	
		Government Lot 8	26.91 acres
		Government Lot 7	47.50 acres
		Government Lot 6	41.50 acres
	•	Government Lot 5	42.75 acres
		Government Lot 4	25.75 acres
В.	Section 5	Government Lot 1	38.70 acres
C.	Section 9	Government Lot 1	30.63 acres
		Government Lot 2	16.98 acres
	' .	Government Lot 3	26.83 acres
		Government Lot 4	44.12 acres
			31.25 acres
		Government Lot 5	48.75 acres
		Government Lot 6	
		Government Lot 7	37.85 acres
		Government Lot 8	23.75 acres
		E 1/2 NWNW	20.00 acres
		W 1/2 SWNE	20.00 acres
D.	Section 15	W 1/2 W 1/2 SW	40.00 acres
E.	Section 16	W 1/2 NE	80.00 acres
	•	N 1/2 SE	80.00 acres
		Government Lot 1	32.50 acres
		Government Lot 2	20.37 acres
		Government Lot 3	20.93 acres
		Government Lot 4	31.20 acres
		Government Lot 5	19.95 acres
		Government Lot 6	24.55 acres
		Government Lot 7	35.50 acres
	•	E 1/2 SWSW	20.00 acres
		Government Lot 8	35.50 acres
		Government Lot 9	35.60 acres
		Government Lot 10	40.75 acres
F.	Section 21	Government Lot 1	5.50 acres
		Government Lot 2	32.25 acres
		W 1/2 NE	80.00 acres
		NENW	40.00 acres
		Government Lot 3	24.50 acres
		Government Lot 4	13.10 acres
		Government Lot 5	38.60 acres
		NWSE	40.00 acres
		SESE	40.00 acres
G.	Section 22	W 1/2 NWNW	20.00 acres
U .	Section 22	** = = = = = = = = = = = = = = = = = =	-0.00 40105

6105.0730 WILD, SCENIC, AND RECREATIONAL RIVERS

		SWNW	40.00 acres
		Government Lot 12	36.56 acres
		Government Lot 13	23.30 acres
		Government Lot 2	9.35 acres
		Government Lot 3	13.74 acres
		Government Lot 4	4.10 acres
		Government Lot 5	19.35 acres
		Government Lot 6	17.25 acres
		Government Lot 7	39.40 acres
		Government Lot 8	39.90 acres
		Government Lot 3	12.00 acres
		Government Lot 14 Government Lot 9	34.25 acres
		Government Lot 10	17.00 acres
		Government Lot 11	22.00 acres
		\$ 1/2 SW	80.00 acres
		SWSE	40.00 acres
H.	Section 23	Government Lot 5	28.59 acres
11.	Section 25	Government Lot 7	25.00 acres
		SWSESW	10.00 acres
		Government Lot 8	9.61 acres
		Government Lot 6	6.41 acres
I.	Section 26	Government Lot 8	23.93 acres
		SWNW	40.00 acres
	•	Government Lot 7	24.26 acres
		Government Lot 1	51.65 acres
		Government Lot 6	38.99 acres
		Government Lot 3	38.34 acres
		Government Lot 5	36.85 acres
		W 1/2 NWNE	17.50 acres
		Government Lot 2 W 1/2 NWNWSE	42.84 acres
			3.75 acres
		Government Lot 4	32.62 acres
J.	Section 27	E 1/2 E 1/2 E 1/2	80.00 acres
K.	Section 34	W 1/2 SE	80.00 acres
		SWNE	40.00 acres
		Government Lot 1	39.90 acres
		Government Lot 2	28.50 acres
		Government Lot 3	7.50 acres
		Government Lot 4	27.54 acres
		Government Lot 5	8.05 acres
		Government Lot 6	30.44 acres
	•	Government Lot 7	3.40 acres
L.	Section 35	Government Lot 1	5.67 acres
		Government Lot 2	31.25 acres
		Government Lot 3	39.98 acres
		Government Lot 4	0.17 acres
		Government Lot 5	38.80 acres
		Government Lot 6	39.69 acres
		E 1/2 W 1/2	
		West of Road	70.00 acres

Subp. 2. T 44 N - R 20 W. The land use district acreage for T 44 N - R 20 W is as follows:

Α.	Section 2	NWNW	40.93 acres
		SWNW	40.00 acres
		All west of road in	
_		W 1/2 SW	25.00 acres
В.	Section 3	Government Lot 3	47.34 acres
	•	Government Lot 4	23.60 acres
		Government Lot 5	34.03 acres
		Government Lot 6	58.34 acres
		SESW	40.00 acres
	•	Government Lot 7	57.05 acres
	•	Government Lot 8	49.02 acres
		Government Lot 9	25.73 acres
C.	Section 10	W 1/2 NW	80.00 acres
C.	Section 10	Government Lot 1	21.20 acres
		NENE	40.00 acres
	•	Government Lot 2	41.06 acres
		Government Lot 3	27.17 acres
	•	Government Lot 4	50.13 acres
	•	Government Lot 5	25.96 acres
	•	Government Lot 6	47.44 acres
		Government Lot 7	34.94 acres
		Government Lot 8	52.24 acres
		W 1/2 NWSE	20.00 acres
D.	Section 15	Government Lot 1	47.20 acres
		Government Lot 2	23.70 acres
		Government Lot 5	35.15 acres
		Government Lot 6	11.00 acres
		Government Lot 7	43.05 acres
		Government Lot 8	49.53 acres
	1	Government Lot 9	27.91 acres
		W 1/2 NE	
		West of road	70.00 acres
		Government Lot 3	26.69 acres
	•	Government Lot 4	31.05 acres
		W 1/2 NWSW	22.00
	•	East of Road	22.00 acres
E.	Section 16	E 1/2 E 1/2 NENE	10.00 acres
E,	Section 10	E 1/2 E 1/2 NEINE	10.00 acres
F.	Section 22	Government Lot 5	38.58 acres
- •		Government Lot 6	50.52 acres
		Government Lot 8	33.17 acres
	• ,	Government Lot 9	40.66 acres
	:-	Government Lot 1	26.25 acres
	, .	Government Lot 2	21.25 acres
		Government Lot 3	21.85 acres
		Government Lot 4	26.72 acres
	.		
G.	Section 27	W 1/2 E 1/2	160.00 acres
	• • •	Government Lot 1	47.23 acres
	•	Government Lot 2	34.43 acres
	• • •	Government Lot 3	27.83 acres
		Government Lot 4	49.06 acres
	•	Government Lot 5	24.62 acres
	V	Government Lot 6	47.06 acres

6105.0730 WILD, SCENIC, AND RECREATIONAL RIVERS

			20.60
		Government Lot 7	39.68 acres
		Government Lot 8	27.95 acres
**	0 - 4' 24	Co. amana and I and I	40.62
H.	Section 34	Government Lot 1	48.63 acres
		Government Lot 2	48.54 acres
		Government Lot 3	43.93 acres
		Government Lot 4	40.75 acres
		Government Lot 5	32.34 acres
		Government Lot 6	30.33 acres
		Government Lot 7	26.38 acres
		Government Lot 8	25.86 acres
9	Subn 3. T 43 N -	R 20 W. The land use district acreage	
	as follows:	it is the image and another mercular	
Α.		W 1/2 SWSW	20.00 acres
-			
В.	Section 3	Government Lot 2	43.58 acres
		Government Lot 3	49.35 acres
		Government Lot 4	38.56 acres
		Government Lot 5	36.68 acres
		NESE	40.00 acres
	•	Government Lot 6	38.73 acres
	•	E 1/2 SESW	20.00 acres
		Government Lot 7	33.35 acres
		Government Lot 8	25.06 acres
	1	Government Lot 9	28.36 acres
C.	Section 10	Government Lot 2	33.61 acres
C.	Section 10	Government Lot 1	1.75 acres
		E 1/2 NWNE	20.00 acres
	•	•	
		SENE	40.00 acres
D.	Section 11	Government Lot 1	37.63 acres
		NENW	40.00 acres
		Government Lot 2	21.40 acres
		Government Lot 3	34.36 acres
		Government Lot 4	25.24 acres
		Government Lot 5	38.57 acres
			34.85 acres
		Government Lot 6	20.08 acres
		Government Lot 7	
		Government Lot 8	46.75 acres
		E 1/2 SESW	20.00 acres
	•	NESW	40.00 acres
E.	Section 14	Government Lot 1	32.55 acres
L.		Government Lot 2	35.87 acres
		Government Lot 3	54.86 acres
		Government Lot 4	57.25 acres
			37.06 acres
	•	Government Lot 5	
		Government Lot 6	38.66 acres
		Government Lot 7	42.23 acres
F.	Section 23	Government Lot 1	38.98 acres
- •		Government Lot 2	38.40 acres
		Government Lot 3	45.36 acres
		Government Lot 4	28.56 acres
		Government Lot 5	45.00 acres
	•	Government Lot 6	28.45 acres

		Government Lot 7	35.42 acres
		Government Lot 8	33.96 acres
		Government Bot o	55.70 deles
•	Castian 26	Corrommont I at 1	25 40 cores
G.	Section 26	Government Lot 1	35.40 acres
	i	Government Lot 2	66.54 acres
		Government Lot 3	31.55 acres
		Government Lot 4	35.97 acres
		Government Lot 5	40.10 acres
		Government Lot 6	54.86 acres
		E 1/2 E 1/2 W 1/2	80.00 acres
		E 1/2 E 1/2 W 1/2	80.00 acres
H.	Section 34	Government Lot 2	29.43 acres
п.	Section 54		
		NESE	40.00 acres
		Government Lot 1	6.30 acres
т	Castion 25	Covernment I at 1	34.94 acres
I.	Section 35	Government Lot 1	
		Government Lot 2	31.56 acres
		Government Lot 3	29.06 acres
		Government Lot 4	56.15 acres
		Government Lot 5	39.07 acres
		Government Lot 6	35.25 acres
	•		23.24 acres
		Government Lot 7	
		Government Lot 8	42.28 acres
		E 1/2 NENW	20.00 acres .
		S 1/2 NW	80.00 acres
		SWSE	40.00 acres
		W 1/2 NESE	20.00 acres
	0 1 4 50 40 37		
	Subp. 4. T 42 N -	R 20 W. The land use district	ct acreage for 1 42 N - K 2U
W is	as follows:		V • •
		NENE	43.74 acres
W is	as follows:	NENE NWNE	43.74 acres 43.77 acres
W is	as follows:	NENE	43.74 acres
W is	as follows:	NENE NWNE S 1/2 NE	43.74 acres 43.77 acres 80.00 acres
W is	as follows:	NENE NWNE S 1/2 NE N 1/2 SE	43.74 acres 43.77 acres 80.00 acres 80.00 acres
W is	as follows:	NENE NWNE S 1/2 NE N 1/2 SE E 1/2 SW	43.74 acres 43.77 acres 80.00 acres 80.00 acres 80.00 acres
W is	as follows:	NENE NWNE S 1/2 NE N 1/2 SE	43.74 acres 43.77 acres 80.00 acres 80.00 acres
W is	as follows: Section 3	NENE NWNE S 1/2 NE N 1/2 SE E 1/2 SW E 1/2 W 1/2 SW	43.74 acres 43.77 acres 80.00 acres 80.00 acres 80.00 acres 40.00 acres
W is	as follows:	NENE NWNE S 1/2 NE N 1/2 SE E 1/2 SW E 1/2 W 1/2 SW	43.74 acres 43.77 acres 80.00 acres 80.00 acres 80.00 acres 40.00 acres
W is	as follows: Section 3	NENE NWNE S 1/2 NE N 1/2 SE E 1/2 SW E 1/2 W 1/2 SW E 1/2 NW E 1/2 E 1/2 W 1/2 NW	43.74 acres 43.77 acres 80.00 acres 80.00 acres 80.00 acres 40.00 acres 20.00 acres
W is	as follows: Section 3	NENE NWNE S 1/2 NE N 1/2 SE E 1/2 SW E 1/2 W 1/2 SW E 1/2 NW E 1/2 E 1/2 W 1/2 NW SWNE	43.74 acres 43.77 acres 80.00 acres 80.00 acres 80.00 acres 40.00 acres 20.00 acres 40.00 acres
W is	as follows: Section 3	NENE NWNE S 1/2 NE N 1/2 SE E 1/2 SW E 1/2 W 1/2 SW E 1/2 NW E 1/2 E 1/2 W 1/2 NW SWNE W 1/2 SE	43.74 acres 43.77 acres 80.00 acres 80.00 acres 80.00 acres 40.00 acres 20.00 acres 40.00 acres 40.00 acres 80.00 acres
W is	as follows: Section 3	NENE NWNE S 1/2 NE N 1/2 SE E 1/2 SW E 1/2 W 1/2 SW E 1/2 NW E 1/2 E 1/2 W 1/2 NW SWNE	43.74 acres 43.77 acres 80.00 acres 80.00 acres 80.00 acres 40.00 acres 20.00 acres 40.00 acres
W is	as follows: Section 3	NENE NWNE S 1/2 NE N 1/2 SE E 1/2 SW E 1/2 W 1/2 SW E 1/2 NW E 1/2 E 1/2 W 1/2 NW SWNE W 1/2 SE	43.74 acres 43.77 acres 80.00 acres 80.00 acres 80.00 acres 40.00 acres 20.00 acres 40.00 acres 40.00 acres 9.00 acres
W is	as follows: Section 3	NENE NWNE S 1/2 NE N 1/2 SE E 1/2 SW E 1/2 W 1/2 SW E 1/2 PW E 1/2 E 1/2 W 1/2 NW SWNE W 1/2 SE NWNESW	43.74 acres 43.77 acres 80.00 acres 80.00 acres 80.00 acres 40.00 acres 20.00 acres 40.00 acres 40.00 acres 80.00 acres
W is A.	as follows: Section 3	NENE NWNE S 1/2 NE N 1/2 SE E 1/2 SW E 1/2 W 1/2 SW E 1/2 NW E 1/2 E 1/2 W 1/2 NW SWNE W 1/2 SE NWNESW E 1/2 E 1/2 SW	43.74 acres 43.77 acres 80.00 acres 80.00 acres 80.00 acres 40.00 acres 20.00 acres 40.00 acres 40.00 acres 9.00 acres 9.00 acres 9.00 acres 9.00 acres
W is	as follows: Section 3	NENE NWNE S 1/2 NE N 1/2 SE E 1/2 SW E 1/2 W 1/2 SW E 1/2 W 1/2 SW E 1/2 E 1/2 W 1/2 NW SWNE W 1/2 SE NWNESW E 1/2 E 1/2 SW W 1/2 E 1/2 SW	43.74 acres 43.77 acres 80.00 acres 80.00 acres 80.00 acres 40.00 acres 20.00 acres 40.00 acres 40.00 acres 9.00 acres 9.00 acres 9.00 acres 160.00 acres
W is A.	as follows: Section 3	NENE NWNE S 1/2 NE N 1/2 SE E 1/2 SW E 1/2 W 1/2 SW E 1/2 W 1/2 SW E 1/2 E 1/2 W 1/2 NW SWNE W 1/2 SE NWNESW E 1/2 E 1/2 SW W 1/2 E 1/2 SW	43.74 acres 43.77 acres 80.00 acres 80.00 acres 80.00 acres 40.00 acres 20.00 acres 40.00 acres 40.00 acres 40.00 acres 32.50 acres 160.00 acres 80.00 acres
W is A.	as follows: Section 3	NENE NWNE S 1/2 NE N 1/2 SE E 1/2 SW E 1/2 W 1/2 SW E 1/2 P 1/2 W 1/2 NW SWNE W 1/2 SE NWNESW E 1/2 E 1/2 SW W 1/2 E 1/2 SW E 1/2 SW E 1/2 SWSW	43.74 acres 43.77 acres 80.00 acres 80.00 acres 80.00 acres 40.00 acres 20.00 acres 40.00 acres 40.00 acres 20.00 acres 32.50 acres 160.00 acres 80.00 acres 20.00 acres
W is A.	as follows: Section 3	NENE NWNE S 1/2 NE N 1/2 SE E 1/2 SW E 1/2 W 1/2 SW E 1/2 W 1/2 SW E 1/2 E 1/2 W 1/2 NW SWNE W 1/2 SE NWNESW E 1/2 E 1/2 SW W 1/2 E 1/2 SW E 1/2 SW E 1/2 SWSW SENW	43.74 acres 43.77 acres 80.00 acres 80.00 acres 80.00 acres 40.00 acres 20.00 acres 40.00 acres 40.00 acres 30.00 acres 40.00 acres 9.00 acres 9.00 acres 32.50 acres 160.00 acres 80.00 acres 20.00 acres 40.00 acres
W is A.	as follows: Section 3	NENE NWNE S 1/2 NE N 1/2 SE E 1/2 SW E 1/2 W 1/2 SW E 1/2 P 1/2 W 1/2 NW SWNE W 1/2 SE NWNESW E 1/2 E 1/2 SW W 1/2 E 1/2 SW E 1/2 SW E 1/2 SWSW	43.74 acres 43.77 acres 80.00 acres 80.00 acres 80.00 acres 40.00 acres 20.00 acres 40.00 acres 40.00 acres 40.00 acres 32.50 acres 160.00 acres 80.00 acres 20.00 acres 40.00 acres
B.	as follows: Section 3 Section 10	NENE NWNE S 1/2 NE N 1/2 SE E 1/2 SW E 1/2 W 1/2 SW E 1/2 W 1/2 SW E 1/2 E 1/2 W 1/2 NW SWNE W 1/2 SE NWNESW E 1/2 E 1/2 SW W 1/2 E 1/2 SW E 1/2 SW E 1/2 SWSW SENW E 1/2 E 1/2 NENW	43.74 acres 43.77 acres 80.00 acres 80.00 acres 80.00 acres 40.00 acres 20.00 acres 40.00 acres 40.00 acres 9.00 acres 9.00 acres 9.00 acres 9.00 acres 20.00 acres 160.00 acres 80.00 acres 40.00 acres 10.00 acres
W is A.	as follows: Section 3	NENE NWNE S 1/2 NE N 1/2 SE E 1/2 SW E 1/2 W 1/2 SW E 1/2 W 1/2 SW E 1/2 E 1/2 W 1/2 NW SWNE W 1/2 SE NWNESW E 1/2 E 1/2 SW W 1/2 E 1/2 SW E 1/2 SW E 1/2 SWSW SENW E 1/2 E 1/2 NENW E 1/2 NESE	43.74 acres 43.77 acres 80.00 acres 80.00 acres 80.00 acres 40.00 acres 20.00 acres 40.00 acres 40.00 acres 9.00 acres 9.00 acres 9.00 acres 9.00 acres 160.00 acres 80.00 acres 20.00 acres 20.00 acres 20.00 acres 20.00 acres 20.00 acres
B.	as follows: Section 3 Section 10	NENE NWNE S 1/2 NE N 1/2 SE E 1/2 SW E 1/2 W 1/2 SW E 1/2 W 1/2 SW E 1/2 E 1/2 W 1/2 NW SWNE W 1/2 SE NWNESW E 1/2 E 1/2 SW W 1/2 E 1/2 SW E 1/2 SW E 1/2 SWSW SENW E 1/2 E 1/2 NENW	43.74 acres 43.77 acres 80.00 acres 80.00 acres 80.00 acres 40.00 acres 20.00 acres 40.00 acres 40.00 acres 9.00 acres 9.00 acres 9.00 acres 9.00 acres 20.00 acres 160.00 acres 80.00 acres 40.00 acres 10.00 acres
B.	as follows: Section 3 Section 10 Section 15	NENE NWNE S 1/2 NE N 1/2 SE E 1/2 SW E 1/2 W 1/2 SW E 1/2 W 1/2 SW E 1/2 E 1/2 W 1/2 NW SWNE W 1/2 SE NWNESW E 1/2 E 1/2 SW W 1/2 E 1/2 SW W 1/2 E 1/2 SW E 1/2 SWSW SENW E 1/2 E 1/2 NENW E 1/2 NESE SESE	43.74 acres 43.77 acres 80.00 acres 80.00 acres 80.00 acres 40.00 acres 20.00 acres 40.00 acres 40.00 acres 30.00 acres 40.00 acres 9.00 acres 9.00 acres 32.50 acres 160.00 acres 80.00 acres 20.00 acres 10.00 acres 40.00 acres 40.00 acres 40.00 acres 40.00 acres
B.	as follows: Section 3 Section 10	NENE NWNE S 1/2 NE N 1/2 SE E 1/2 SW E 1/2 W 1/2 SW E 1/2 W 1/2 SW E 1/2 E 1/2 W 1/2 NW SWNE W 1/2 SE NWNESW E 1/2 E 1/2 SW W 1/2 E 1/2 SW E 1/2 SW E 1/2 SWSW SENW E 1/2 E 1/2 NENW E 1/2 NESE SESE NW	43.74 acres 43.77 acres 80.00 acres 80.00 acres 80.00 acres 40.00 acres 20.00 acres 40.00 acres 40.00 acres 9.00 acres 9.00 acres 32.50 acres 160.00 acres 20.00 acres 40.00 acres 20.00 acres 40.00 acres 10.00 acres 10.00 acres
B.	as follows: Section 3 Section 10 Section 15	NENE NWNE S 1/2 NE N 1/2 SE E 1/2 SW E 1/2 W 1/2 SW E 1/2 W 1/2 SW E 1/2 E 1/2 W 1/2 NW SWNE W 1/2 SE NWNESW E 1/2 E 1/2 SW W 1/2 E 1/2 SW E 1/2 SWSW SENW E 1/2 E 1/2 NENW E 1/2 NESE SESE NW W 1/2 SW	43.74 acres 43.77 acres 80.00 acres 80.00 acres 80.00 acres 40.00 acres 20.00 acres 40.00 acres 40.00 acres 30.00 acres 40.00 acres 9.00 acres 9.00 acres 32.50 acres 160.00 acres 20.00 acres 40.00 acres 10.00 acres 10.00 acres 40.00 acres 40.00 acres 40.00 acres 40.00 acres
B.	as follows: Section 3 Section 10 Section 15	NENE NWNE S 1/2 NE N 1/2 SE E 1/2 SW E 1/2 W 1/2 SW E 1/2 W 1/2 SW E 1/2 E 1/2 W 1/2 NW SWNE W 1/2 SE NWNESW E 1/2 E 1/2 SW W 1/2 E 1/2 SW E 1/2 SWSW SENW E 1/2 E 1/2 NENW E 1/2 NESE SESE NW W 1/2 SW W 1/2 SW W 1/2 SW W 1/2 SW	43.74 acres 43.77 acres 80.00 acres 80.00 acres 80.00 acres 40.00 acres 20.00 acres 40.00 acres 40.00 acres 30.00 acres 40.00 acres 9.00 acres 9.00 acres 32.50 acres 160.00 acres 20.00 acres 40.00 acres 10.00 acres 10.00 acres 40.00 acres 40.00 acres 40.00 acres 40.00 acres 40.00 acres 40.00 acres
B.	as follows: Section 3 Section 10 Section 15	NENE NWNE S 1/2 NE N 1/2 SE E 1/2 SW E 1/2 W 1/2 SW E 1/2 W 1/2 SW E 1/2 E 1/2 W 1/2 NW SWNE W 1/2 SE NWNESW E 1/2 E 1/2 SW W 1/2 E 1/2 SW E 1/2 SWSW SENW E 1/2 E 1/2 NENW E 1/2 NESE SESE NW W 1/2 SW	43.74 acres 43.77 acres 80.00 acres 80.00 acres 80.00 acres 40.00 acres 20.00 acres 40.00 acres 40.00 acres 30.00 acres 40.00 acres 9.00 acres 9.00 acres 32.50 acres 160.00 acres 20.00 acres 40.00 acres 10.00 acres 10.00 acres 40.00 acres 40.00 acres 40.00 acres 40.00 acres
B.	as follows: Section 3 Section 10 Section 15	NENE NWNE S 1/2 NE N 1/2 SE E 1/2 SW E 1/2 W 1/2 SW E 1/2 W 1/2 SW E 1/2 E 1/2 W 1/2 NW SWNE W 1/2 SE NWNESW E 1/2 E 1/2 SW W 1/2 E 1/2 SW E 1/2 SWSW SENW E 1/2 E 1/2 NENW E 1/2 NESE SESE NW W 1/2 SW W 1/2 SW W 1/2 SW W 1/2 SW	43.74 acres 43.77 acres 80.00 acres 80.00 acres 80.00 acres 40.00 acres 20.00 acres 40.00 acres 40.00 acres 30.00 acres 40.00 acres 9.00 acres 9.00 acres 32.50 acres 160.00 acres 20.00 acres 40.00 acres 10.00 acres 10.00 acres 40.00 acres 40.00 acres 40.00 acres 40.00 acres 40.00 acres 40.00 acres

6105.0730 WILD, SCENIC, AND RECREATIONAL RIVERS

F.	Section 27	NW	160.00 acres
1.	Section 27	E 1/2 NESW	20.00 acres
	•	E 1/2 SESW	20.00 acres
		W 1/2 SE	80.00 acres
	:	W 1/2 SE W 1/2 E 1/2 E 1/2 SE	20.00 acres
		SWNE	40.00 acres
		W 1/2 NWNE	20.00 acres
	•	SENWNE	10.00 acres
		SWNENE	10.00 acres
		W 1/2 SENE	20.00 acres
	•		5.00 acres
		W 1/2 SENENE	10.00 acres
		W 1/2 E 1/2 SENE	40.00 acres
	;	W 1/2 E 1/2 SE	40.00 acres
G.	Section 28	NENE	40.00 acres
H.	Section 34	NE	160.00 acres
		E 1/2 NENW	20.00 acres
		E 1/2 SENW	20.00 acres
		E 1/2 SW	80.00 acres
		NWSE	40.00 acres
		N 1/2 SWSE	20.00 acres
		SWSWSE	10.00 acres
	•	NWNESE	10.00 acres
•		W 1/2 SWNESE	5.00 acres
		SENWSW	10.00 acres
	•	SWSENW	10.00 acres
		E 1/2 SWSW	20.00 acres
		R 20 W. The land use district	
W is	as follows:	R 20 W. The land use district	acreage for T 41 N - R 20
		R 20 W. The land use district N 1/2 NW	acreage for T 41 N - R 20 111.59 acres
W is	as follows:	R 20 W. The land use district N 1/2 NW SWNW	acreage for T 41 N - R 20 111.59 acres 40.00 acres
W is	as follows:	R 20 W. The land use district N 1/2 NW SWNW W 1/2 SENW	111.59 acres 40.00 acres 20.00 acres
W is	as follows:	R 20 W. The land use district N 1/2 NW SWNW W 1/2 SENW W 1/2 W 1/2 SW	111.59 acres 40.00 acres 20.00 acres 40.00 acres
W is	as follows:	R 20 W. The land use district N 1/2 NW SWNW W 1/2 SENW	111.59 acres 40.00 acres 20.00 acres
W is	as follows:	R 20 W. The land use district N 1/2 NW SWNW W 1/2 SENW W 1/2 W 1/2 SW NENWSW E 1/2 NENE	acreage for T 41 N - R 20 111.59 acres 40.00 acres 20.00 acres 40.00 acres 10.00 acres 28.30 acres
W is A.	as follows: Section 3	R 20 W. The land use district N 1/2 NW SWNW W 1/2 SENW W 1/2 W 1/2 SW NENWSW E 1/2 NENE SENE	acreage for T 41 N - R 20 111.59 acres 40.00 acres 20.00 acres 40.00 acres 10.00 acres 28.30 acres 40.00 acres
W is A.	as follows: Section 3	R 20 W. The land use district N 1/2 NW SWNW W 1/2 SENW W 1/2 W 1/2 SW NENWSW E 1/2 NENE SENE E 1/2 SE	acreage for T 41 N - R 20 111.59 acres 40.00 acres 20.00 acres 40.00 acres 10.00 acres 28.30 acres 40.00 acres 80.00 acres
W is A.	as follows: Section 3	R 20 W. The land use district N 1/2 NW SWNW W 1/2 SENW W 1/2 W 1/2 SW NENWSW E 1/2 NENE SENE	acreage for T 41 N - R 20 111.59 acres 40.00 acres 20.00 acres 40.00 acres 10.00 acres 28.30 acres 40.00 acres
W is A.	as follows: Section 3	R 20 W. The land use district N 1/2 NW SWNW W 1/2 SENW W 1/2 W 1/2 SW NENWSW E 1/2 NENE SENE E 1/2 SE E 1/2 W 1/2 SE	acreage for T 41 N - R 20 111.59 acres 40.00 acres 20.00 acres 40.00 acres 10.00 acres 28.30 acres 40.00 acres 80.00 acres 40.00 acres
W is A.	as follows: Section 3	R 20 W. The land use district N 1/2 NW SWNW W 1/2 SENW W 1/2 W 1/2 SW NENWSW E 1/2 NENE SENE E 1/2 SE E 1/2 W 1/2 SE E 1/2 W 1/2 SE	acreage for T 41 N - R 20 111.59 acres 40.00 acres 20.00 acres 40.00 acres 10.00 acres 28.30 acres 40.00 acres 80.00 acres
W is A.	as follows: Section 3	R 20 W. The land use district N 1/2 NW SWNW W 1/2 SENW W 1/2 W 1/2 SW NENWSW E 1/2 NENE SENE E 1/2 SE E 1/2 W 1/2 SE	acreage for T 41 N - R 20 111.59 acres 40.00 acres 20.00 acres 40.00 acres 10.00 acres 28.30 acres 40.00 acres 80.00 acres 40.00 acres
W is A.	as follows: Section 3 Section 4	R 20 W. The land use district N 1/2 NW SWNW W 1/2 SENW W 1/2 W 1/2 SW NENWSW E 1/2 NENE SENE E 1/2 SE E 1/2 W 1/2 SE E 1/2 W 1/2 SE E 1/2 W 1/2 E 1/2 East of road	acreage for T 41 N - R 20 111.59 acres 40.00 acres 20.00 acres 40.00 acres 10.00 acres 28.30 acres 40.00 acres 80.00 acres 40.00 acres 160.00 acres 60.00 acres
W is A.	as follows: Section 3	R 20 W. The land use district N 1/2 NW SWNW W 1/2 SENW W 1/2 W 1/2 SW NENWSW E 1/2 NENE SENE E 1/2 SE E 1/2 W 1/2 SE E 1/2 W 1/2 SE E 1/2 W 1/2 E 1/2 East of road W 1/2 W 1/2 W 1/2	acreage for T 41 N - R 20 111.59 acres 40.00 acres 20.00 acres 40.00 acres 10.00 acres 28.30 acres 40.00 acres 80.00 acres 40.00 acres 160.00 acres 60.00 acres 80.00 acres
W is A. B.	as follows: Section 3 Section 4	R 20 W. The land use district N 1/2 NW SWNW W 1/2 SENW W 1/2 W 1/2 SW NENWSW E 1/2 NENE SENE E 1/2 SE E 1/2 W 1/2 SE E 1/2 W 1/2 SE E 1/2 W 1/2 E 1/2 East of road W 1/2 W 1/2 W 1/2 E 1/2 NWSW	acreage for T 41 N - R 20 111.59 acres 40.00 acres 20.00 acres 40.00 acres 10.00 acres 28.30 acres 40.00 acres 80.00 acres 40.00 acres 160.00 acres 60.00 acres 80.00 acres 20.00 acres
W is A. B.	as follows: Section 3 Section 4	R 20 W. The land use district N 1/2 NW SWNW W 1/2 SENW W 1/2 W 1/2 SW NENWSW E 1/2 NENE SENE E 1/2 SE E 1/2 W 1/2 SE E 1/2 W 1/2 SE E 1/2 W 1/2 E 1/2 East of road W 1/2 W 1/2 W 1/2	acreage for T 41 N - R 20 111.59 acres 40.00 acres 20.00 acres 40.00 acres 10.00 acres 28.30 acres 40.00 acres 80.00 acres 40.00 acres 160.00 acres 60.00 acres 80.00 acres
W is A. B.	as follows: Section 3 Section 4 Section 9 Section 10	R 20 W. The land use district N 1/2 NW SWNW W 1/2 SENW W 1/2 W 1/2 SW NENWSW E 1/2 NENE SENE E 1/2 SE E 1/2 W 1/2 SE E 1/2 W 1/2 SE E 1/2 W 1/2 E 1/2 East of road W 1/2 W 1/2 W 1/2 E 1/2 NWSW SESWNW W 1/2 W 1/2 NW	acreage for T 41 N - R 20 111.59 acres 40.00 acres 20.00 acres 40.00 acres 10.00 acres 28.30 acres 40.00 acres 80.00 acres 40.00 acres 160.00 acres 60.00 acres 80.00 acres 20.00 acres
W is A. B. C.	as follows: Section 3 Section 4 Section 9 Section 10	R 20 W. The land use district N 1/2 NW SWNW W 1/2 SENW W 1/2 W 1/2 SW NENWSW E 1/2 NENE SENE E 1/2 SE E 1/2 W 1/2 SE E 1/2 W 1/2 SE E 1/2 W 1/2 E 1/2 East of road W 1/2 W 1/2 W 1/2 E 1/2 NWSW SESWNW W 1/2 W 1/2 NW	acreage for T 41 N - R 20 111.59 acres 40.00 acres 20.00 acres 40.00 acres 10.00 acres 28.30 acres 40.00 acres 80.00 acres 40.00 acres 160.00 acres 60.00 acres 80.00 acres 10.00 acres
W is A. B. C.	as follows: Section 3 Section 4 Section 9 Section 10	R 20 W. The land use district N 1/2 NW SWNW W 1/2 SENW W 1/2 W 1/2 SW NENWSW E 1/2 NENE SENE E 1/2 SE E 1/2 SE E 1/2 W 1/2 SE E 1/2 W 1/2 SE E 1/2 W 1/2 E 1/2 East of road W 1/2 W 1/2 W 1/2 E 1/2 NWSW SESWNW	acreage for T 41 N - R 20 111.59 acres 40.00 acres 20.00 acres 40.00 acres 10.00 acres 28.30 acres 40.00 acres 80.00 acres 40.00 acres 160.00 acres 60.00 acres 20.00 acres 40.00 acres 40.00 acres 40.00 acres 40.00 acres
W is A. B. C.	as follows: Section 3 Section 4 Section 9 Section 10	R 20 W. The land use district N 1/2 NW SWNW W 1/2 SENW W 1/2 W 1/2 SW NENWSW E 1/2 NENE SENE E 1/2 SE E 1/2 SE E 1/2 W 1/2 SE E 1/2 W 1/2 SE E 1/2 W 1/2 E 1/2 East of road W 1/2 W 1/2 W 1/2 E 1/2 NWSW SESWNW W 1/2 W 1/2 NW W 1/2 SW	acreage for T 41 N - R 20 111.59 acres 40.00 acres 20.00 acres 40.00 acres 10.00 acres 28.30 acres 40.00 acres 80.00 acres 40.00 acres 160.00 acres 60.00 acres 20.00 acres 20.00 acres 40.00 acres 20.00 acres 20.00 acres 10.00 acres 40.00 acres
W is A. B. C.	as follows: Section 3 Section 4 Section 9 Section 10	R 20 W. The land use district N 1/2 NW SWNW W 1/2 SENW W 1/2 W 1/2 SW NENWSW E 1/2 NENE SENE E 1/2 SE E 1/2 SE E 1/2 W 1/2 SE E 1/2 W 1/2 SE E 1/2 W 1/2 E 1/2 East of road W 1/2 W 1/2 W 1/2 E 1/2 NWSW SESWNW W 1/2 W 1/2 NW W 1/2 SW SESW	acreage for T 41 N - R 20 111.59 acres 40.00 acres 20.00 acres 40.00 acres 10.00 acres 28.30 acres 40.00 acres 80.00 acres 40.00 acres 160.00 acres 60.00 acres 20.00 acres 40.00 acres 40.00 acres 40.00 acres 40.00 acres
B. C. D.	as follows: Section 3 Section 4 Section 9 Section 10 Section 15	N 1/2 NW SWNW W 1/2 SENW W 1/2 W 1/2 SW NENWSW E 1/2 NENE SENE E 1/2 SE E 1/2 SE E 1/2 W 1/2 SE E 1/2 W 1/2 SE E 1/2 W 1/2 E 1/2 East of road W 1/2 W 1/2 W 1/2 E 1/2 NWSW SESWNW W 1/2 W 1/2 NW W 1/2 SW SESW W 1/2 NWSW W 1/2 SWSE	acreage for T 41 N - R 20 111.59 acres 40.00 acres 20.00 acres 40.00 acres 10.00 acres 28.30 acres 40.00 acres 80.00 acres 40.00 acres 160.00 acres 60.00 acres 20.00 acres 10.00 acres 20.00 acres
W is A. B. C.	as follows: Section 3 Section 4 Section 9 Section 10	N 1/2 NW SWNW W 1/2 SENW W 1/2 W 1/2 SW NENWSW E 1/2 NENE SENE E 1/2 SE E 1/2 SE E 1/2 W 1/2 SE E 1/2 W 1/2 SE E 1/2 W 1/2 E 1/2 East of road W 1/2 W 1/2 W 1/2 E 1/2 NWSW SESWNW W 1/2 W 1/2 NW W 1/2 SW SESW W 1/2 NWSW	acreage for T 41 N - R 20 111.59 acres 40.00 acres 20.00 acres 40.00 acres 10.00 acres 28.30 acres 40.00 acres 80.00 acres 40.00 acres 160.00 acres 60.00 acres 20.00 acres 20.00 acres 10.00 acres 20.00 acres 20.00 acres 20.00 acres 20.00 acres 20.00 acres 20.00 acres

		E 1/2 W 1/2 W 1/2 NE	20.00 acres
~	G = -4' = 22	NIMCENIM	10.00
G.	Section 22	NWSENW	10.00 acres
		N 1/2 NW	80.00 acres
		E 1/2 SENW	20.00 acres
		S 1/2 NE	80.00 acres
		W 1/2 NWNE	20.00 acres
		SENWNE	10.00 acres
	•	NESE	40.00 acres
		NENWSE	10.00 acres
		NESESE	10.00 acres
		NEGESE	· ·
H.	Section 23	S 1/2 SW	80.00 acres
		S 1/2 N 1/2 SW	40.00 acres
		N 1/2 NWSW	20.00 acres
		NWNESW	10.00 acres
		S 1/2 SWNW	20.00 acres
		3 1/2 3WNW	20.00 acres
I.	Section 26	NWNWNW	
	•	North of road	6.00 acres
		W 1/2 E 1/2	160.00 acres
		E 1/2 W 1/2	160.00 acres
	:	E 1/2 NWNW	20.00 acres
		W 1/2 SENE	20.00 acres
		E 1/2 SWSW	20.00 acres
		E 1/2 5W5W	20.00 acres
J.	Section 35	W 1/2 E 1/2	160.00 acres
•	20000000	W 1/2 SESE	20.00 acres
		E 1/2 W 1/2	160.00 acres
		E 1/2 NWNW	20.00 acres
	Subp. 6. T 40 N · as follows:	- R 20 W. The land use district a	creage for 1 40 N - R 20
	Section 3	swsw	40.00 acres
A.	Section 5	NWSW	34.49 acres
		1446.544	34.47 acres
В.	Section 4	SESE	40.00 acres
		NESE	
			33.90 acres
			33.96 acres
C.	Section 9	NENE	40.00 acres
			40.00 acres
C. D.	Section 9 Section 10	NW	40.00 acres
		NW E 1/2 SW	40.00 acres 160.00 acres 80.00 acres
		NW E 1/2 SW SWNE	40.00 acres 160.00 acres 80.00 acres 40.00 acres
		NW E 1/2 SW SWNE SWNWNE	40.00 acres 160.00 acres 80.00 acres 40.00 acres 10.00 acres
		NW E 1/2 SW SWNE SWNWNE W 1/2 SE	40.00 acres 160.00 acres 80.00 acres 40.00 acres 10.00 acres 80.00 acres
		NW E 1/2 SW SWNE SWNWNE	40.00 acres 160.00 acres 80.00 acres 40.00 acres 10.00 acres
		NW E 1/2 SW SWNE SWNWNE W 1/2 SE	40.00 acres 160.00 acres 80.00 acres 40.00 acres 10.00 acres 80.00 acres
D.	Section 10 Section 13	NW E 1/2 SW SWNE SWNWNE W 1/2 SE W 1/2 SESE S 1/2 S 1/2	40.00 acres 160.00 acres 80.00 acres 40.00 acres 10.00 acres 80.00 acres 20.00 acres
D.	Section 10	NW E 1/2 SW SWNE SWNWNE W 1/2 SE W 1/2 SESE S 1/2 S 1/2 SW	40.00 acres 160.00 acres 80.00 acres 40.00 acres 10.00 acres 20.00 acres 160.00 acres
D.	Section 10 Section 13	NW E 1/2 SW SWNE SWNWNE W 1/2 SE W 1/2 SESE S 1/2 S 1/2 SW S 1/2 SE	40.00 acres 160.00 acres 80.00 acres 40.00 acres 10.00 acres 80.00 acres 20.00 acres 160.00 acres
D.	Section 10 Section 13	NW E 1/2 SW SWNE SWNWNE W 1/2 SE W 1/2 SESE S 1/2 S 1/2 SW S 1/2 SE NWSE	40.00 acres 160.00 acres 80.00 acres 40.00 acres 10.00 acres 80.00 acres 20.00 acres 160.00 acres 160.00 acres 80.00 acres 40.00 acres
D.	Section 10 Section 13	NW E 1/2 SW SWNE SWNWNE W 1/2 SE W 1/2 SESE S 1/2 S 1/2 SW S 1/2 SE NWSE S 1/2 NESE	40.00 acres 160.00 acres 80.00 acres 40.00 acres 10.00 acres 80.00 acres 20.00 acres 160.00 acres 160.00 acres 40.00 acres 20.00 acres
D.	Section 10 Section 13	NW E 1/2 SW SWNE SWNWNE W 1/2 SE W 1/2 SESE S 1/2 S 1/2 SW S 1/2 SE NWSE	40.00 acres 160.00 acres 80.00 acres 40.00 acres 10.00 acres 20.00 acres 160.00 acres 160.00 acres 40.00 acres 20.00 acres 40.00 acres 40.00 acres 40.00 acres
D.	Section 10 Section 13	NW E 1/2 SW SWNE SWNWNE W 1/2 SE W 1/2 SESE S 1/2 S 1/2 SW S 1/2 SE NWSE S 1/2 NESE SWNW	40.00 acres 160.00 acres 80.00 acres 40.00 acres 10.00 acres 80.00 acres 20.00 acres 160.00 acres 160.00 acres 40.00 acres 20.00 acres
D.	Section 10 Section 13	NW E 1/2 SW SWNE SWNWNE W 1/2 SE W 1/2 SESE S 1/2 S 1/2 SW S 1/2 SE NWSE S 1/2 NESE	40.00 acres 160.00 acres 80.00 acres 40.00 acres 10.00 acres 20.00 acres 160.00 acres 160.00 acres 40.00 acres 20.00 acres 40.00 acres 40.00 acres 40.00 acres

6105.0730 WILD, SCENIC, AND RECREATIONAL RIVERS

G.	Section 15	E 1/2 NE	80.00 acres
		NWNE	40.00 acres
		E 1/2 SWNE	20.00 acres
		E 1/2 NENW	20.00 acres
		E 1/2 NESE	20.00 acres
**	G 41 22	A I PA I P	40.00
H.	Section 23	NENE	40.00 acres
		E 1/2 NWNE	20.00 acres
I.	Section 24	N 1/2 N 1/2	160.00 acres
		N 1/2 S 1/2 NE	40.00 acres
:	Subp. 7. T 40 N	- R 19 W. The land use district acreage	
	as follows:		
A.	Section 18	S 1/2 SWSW	19.56 acres
В.	Section 19	Government Lot 1	12.40 acres
		Government Lot 2	28.20 acres
		Government Lot 3	49.80 acres
		Government Lot 4	38.20 acres
		Government Lot 5	15.80 acres
		Government Lot 6	33.60 acres
		Government Lot 7	56.70 acres
	•	Government Lot 8	20.00 acres
		Government Lot 9	37.90 acres
		Government Lot 10	35.50 acres
		30 v 01 mmem 200 10	22.20 42.03
C.	Section 20	Government Lot 1	37.50 acres
		W 1/2 NWSW	20.00 acres
D	C	C	10.00
D.	Section 29	Government Lot 7	18.90 acres
	•	Government Lot 6	45.50 acres
		W 1/2 NENW	20.00 acres
		Government Lot 5	47.50 acres
		Government Lot 4	21.84 acres
		SWSE	40.00 acres
		Government Lot 3	48.60 acres
		Government Lot 2	22.65 acres
		Government Lot 1	9.40 acres
E.	Section 30	E 1/2 NE	80.00 acres
		E 1/2 E 1/2 SE	40.00 acres
т.	C 22	NI 1/2 NIW/NIW/	20.00
F.	Section 32	N 1/2 NWNW	20.00 acres
		Government Lot 9	24.90 acres
		Government Lot 8	19.60 acres
	•	Government Lot 6	33.70 acres
		Government Lot 7	34.66 acres
		Government Lot 5	21.30 acres
		Government Lot 4	60.80 acres
		Government Lot 3	49.60 acres
		Government Lot 2	53.40 acres
	•	Government Lot 1	45.55 acres
G.	Section 33	Government Lot 1	5.20 acres
		Government Lot 2	29.80 acres
		S 1/2 NWSW	20.00 acres
9	Subp. 8. T 39 N	- R 19 W. The land use district acreage	for T 39 N - R 19
W is as follows:			

5287	WILD	, SCENIC, AND RECREATIONAL F	RIVERS 6105.0740
A.		Government Lot 7 Government Lot 9 Government Lot 10	16.00 acres 30.30 acres 35.60 acres
		Government Lot 11 Government Lot 8	38.87 acres 13.40 acres
В.	Section 5	Government Lot 1 Government Lot 2 SENE NENE NWNE NENW	36.54 acres 35.78 acres 40.00 acres 34.55 acres 34.85 acres 35.15 acres
C.	Section 8	Government Lot 7 Government Lot 1 Government Lot 6	26.64 acres 9.40 acres 30.70 acres
D.		NWNW	40.00 acres
	Statutory Authori	ne total land use acreage for this part is	s 15,288.93 acres.
	•	ASEMENT ACREAGE.	
W is	Subpart 1. T 45 N as follows:	- R 20 W. The scenic easement acreage	e for T 45 N - R 20
A. S	Section 4 -	Government Lot 3 Government Lot 10 Government Lot 9 Government Lot 8	45.34 acres 31.96 acres 34.50 acres 26.91 acres
В. \$	Section 9 -	Government Lot 1 Government Lot 2 Government Lot 3 W 1/2 SWNE Government Lot 4 Government Lot 5	30.63 acres 16.98 acres 26.83 acres 20.00 acres 44.12 acres 31.25 acres
C. S	Section 15 -	W 1/2 SWSW	20.00 acres
D. 3	Section 16 -	Government Lot 4 Government Lot 5 Government Lot 3	31.20 acres 19.95 acres 20.93 acres
E. S	Section 21 -	N 1/2 NWNE N 1/2 NENW Government Lot 1 Government Lot 2	20.00 acres 20.00 acres 5.50 acres 16.13 acres
F. S	Section 22 -	W 1/2 NWNW Government Lot 2 Government Lot 5	20.00 acres 19.35 acres 19.35 acres
G. 3	Section 23 -	Government Lot 5 Government Lot 7 Government Lot 6	28.59 acres 25.00 acres 6.41 acres
Н.	Section 26 -	Government Lot 1 Government Lot 3	39.15 acres 18.34 acres

6105.0740 WILD, SCENIC, AND RECREATIONAL RIVERS

Subp. 2. T 44 N	Government Lot 4 - R 20 W. The scenic easeme	19.62 acres ent acreage for T 44 N - R 20
W is as follows: A. Section 2 -	SWNWSWNW	2.50 0.000
A. Section 2 -	W 1/2 SWSWNW	2.50 acres 5.00 acres
	W 1/25W5WNW	5.00 acres
B. Section 3 -	Government Lot 3	47.34 acres
	Government Lot 4	10.00 acres
	Government Lot 5	34.03 acres
C. Castian 10	Carram mand I at 1	21.20
C. Section 10 -	Government Lot 1	21.20 acres
	NENE	40.00 acres
	Government Lot 2	20.53 acres
	Government Lot 3	27.17 acres
•	Government Lot 6	47.44 acres
•	Government Lot 7	34.94 acres
	Government Lot 8	32.24 acres
	W 1/2 NWSE	20.00 acres
D. Section 27 -	Government Lot 2	34.43 acres
E. Section 34 -	Government Lot 2	28.54 acres
2. 50011011 5 .	Government Lot 3	23.93 acres
	Government Lot 4	20.75 acres
Subm 2 T 41 N		ent acreage for T 41 N - R 20
W is as follows:	R 20 W. The scenic easeme	ent acreage for 1 41 N - R 20
A. Section 9 -	E 1/2 E 1/2	
A. Section 9 -	west of river	144.00 acres
	E 1/2 W 1/2 E 1/2	65.00 acres
	E 1/2 W 1/2 E 1/2	65.00 acres
B. Section 15 -	S 1/2 SESW	20.00 acres
C. Section 16 -	NESE	
	west of river	34.00 acres
	W 1/2 W 1/2 NE	40.00 acres
	E 1/2 SESE	20.00 acres
D. Section 22 -	N 1/2 NW	80.00 acres
	N 1/2 SENW	20.00 acres
	SESENW	10.00 acres
	S 1/2 NE	80.00 acres
	W 1/2 NWNE	20.00 acres
	SENWNE	10.00 acres
	NESE	40.00 acres
	NESESE	10.00 acres
E. Section 23 -	W 1/2 W 1/2 SW	40.00 acres
L. Section 23 -	SWSWNW	10.00 acres
	E 1/2 SWSW	10.00 acres
	west of river	13.00 acres
	MOST OI 11401	13.00 acres
F. Section 26 -	E 1/2 NWNW	20.00 acres
·	E 1/2 SESW	
•	east of river	13.00 acres
	SWSESW	
	east of river	3.00 acres
•	NWNWNW	

	north of road W 1/2 NENW	3.50 acres
	west of river	16.00 aanaa
		16.00 acres
	SENW	40.00 acres
G. Section 35 -	W 1/2 W 1/2 E 1/2 NE	40.00 acres
	N 1/2 NENW	
	east of river	10.00 acres
	E 1/2 SWSE	20.00 acres
	SENWSE	10.00 acres
Subp. 4, T 40 N	I - R 20 W. The scenic easement	t acreage for T 40 N - R 20
W is as follows:		
A. Section 3 -	N 1/2 NWSW	25.86 acres
	SWNWSW	10.00 acres
B. Section 4 -	SESE	40.00 acres
C. Section 9 -	S 1/2 NENE	20.00 acres
0. 200.0	NWNENE	10.00 acres
D. Section 10 -	NWNW	· .
2. 50000110	south of river	21,00 acres
	NESWNW	10.00 acres
	E 1/2 NESW	10.00 40105
	west of river	17.00 acres
	N 1/2 SENW	17,00 40105
	west of river	15.00 acres
	SESENW	9.00 acres
Subn 5 Total	The total scenic easement acres	

Subp. 5. Total. The total scenic easement acreage for this part is 2,117.44 acres; this equals 13.84 percent of the land use district.

Statutory Authority: MS s 104.35

6105.0750 ACQUISITION ACREAGE.

Subpart 1. T 44 N - R 20 W. The acquisition acreage for T 44 N - R 20 W is as follows:

Section 3 - Government Lot 4 13.60 acres Subp. 2. T 43 N - R 20 W. The acquisition acreage for T 43 N - R 20 W is

as io	mows:		
A.	Section 3 -	Government Lot 2	37.58 acres
		Government Lot 3	43.35 acres
		Government Lot 4	32.56 acres
		Government Lot 5	30.68 acres
		Government Lot 6	32.73 acres
		Government Lot 7	27.35 acres
		Government Lot 8	19.06 acres
		Government Lot 9	22.36 acres
В.	Section 11 -	Government Lot 1	37.63 acres
		Government Lot 3	34.36 acres
		Government Lot 7	20.08 acres
		Government Lot 2	5.00 acres
C.	Section 34 -	Government Lot 2	12.00 acres
J.		NESE	40.00 acres

Subp. 3. T 42 N - R 20 W. The acquisition acreage for T 42 N - R 20 W is as follows:

5290

6105.0750 WILD, SCENIC, AND RECREATIONAL RIVERS

A.	Section 3 -	NENWSW	10.00 acres
	•	E 1/2 SWSW	20.00 acres
	•	S 1/2 NE	80.00 acres
	;	N 1/2 SE	80.00 acres
		SESW	40.00 acres
В.	Section 10 -	E 1/2 E 1/2 W 1/2 NW	20.00 acres
		E 1/2 W 1/2 E 1/2 W 1/2 NW	10.00 acres
	·	W 1/2 SE	80.00 acres
		NWNESW	9.00 acres
		S 1/2 SWNE	
		south of railroad	17.00 acres
		S 1/2 SENW	
	4	south of railroad	13.00 acres
C.	Section 15 -	NWNE	40.00 acres
	***	NESW	40.00 acres
		SENW	40.00 acres
			•
D.	Section 22 -	NWNW	40.00 acres
S	Subp. 4. T 41 N -	R 20 W. The acquisition acreage for T	41 N - R 20 W is
as fol	lows:		
	Section 23	SWSESW	10.00 acres
S	lubn 5 T 40 N -	R 20 W. The acquisition acreage for T	40 N - R 20 W is
as fol		it 20 vv. The acquisition acreage for a	1011 1120 11 15
45 101	Section 9 -	NENENE	10.00 acres
9		R 19 W. The acquisition acreage for T	
as fol		it is we the acquisition acreage for i	1011 1017 11 15
45 101		Government Lot 2	29.80 acres
	bootion 55	S 1/2 NWSW	20.00 acres
9	ubn 7 T 30 N -	R 19. The acquisition acreage for T 39	
follov		K 19. The acquisition acreage for 1 3	711 - IC 17 W 13 d3
	Section 4 -	Government Lot 7	16.00 acres
71.	Section 4	Government Lot 9	30.30 acres
	•	Government Lot 10	35.60 acres
		Government Lot 11	38.87 acres
		Government Lot 8	13.40 acres
		Government Lot o	15.10 40105
В.	Section 5 -	Government Lot 1	36.54 acres
٥.		Government Lot 2	35.78 acres
		SENE	40.00 acres
	•	NENE	34.55 acres
		NWNE	34.85 acres
		NENW	35.15 acres
		•	
C.	Section 8 -	Government Lot 7	26.64 acres
	•	Government Lot 1	9.40 acres
		Government Lot 6	30.70 acres

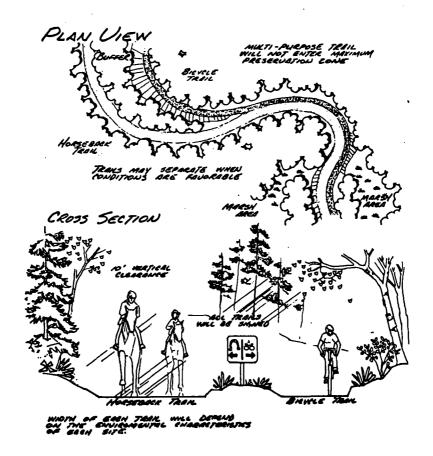
Subp. 8. Total. The total acquisition acreage for this part is 1,342.92 acres; this equals 8.78 percent of the land use district.

Statutory Authority: MS s 104.35

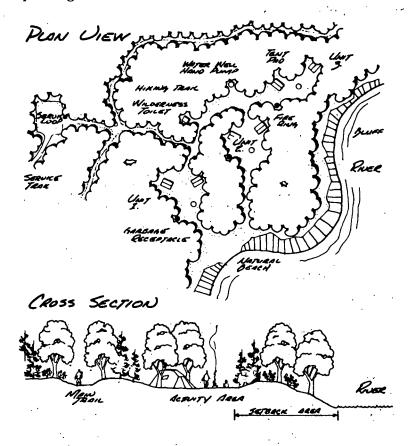
6105.0760 TYPICAL TRAIL DESIGN.

Subpart 1. Trail design typical.

TRAIL DESIGN

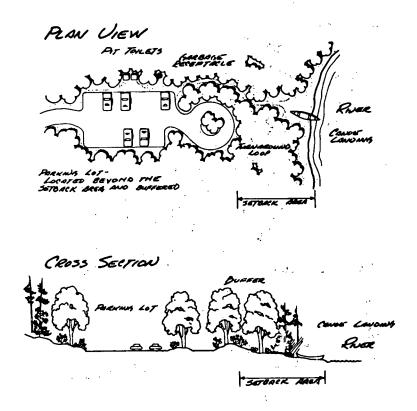


Subp. 2. Figure 2.

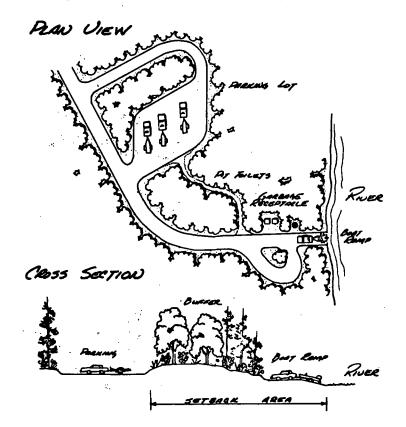


5293 WILD, SCENIC, AND RECREATIONAL RIVERS 6105.0760

Subp. 3. Figure 3.

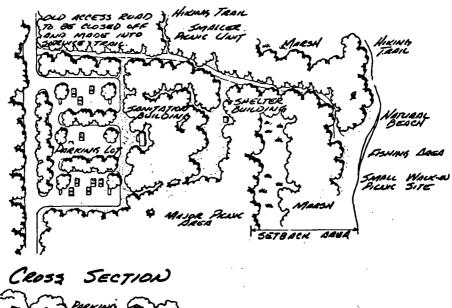


Subp. 4. Figure 4.



Subp. 5. Figure 5.



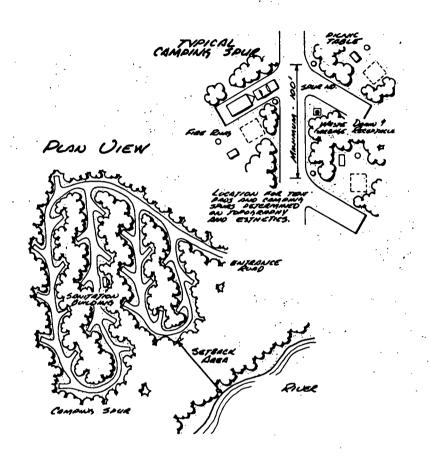




6105.0760 WILD, SCENIC, AND RECREATIONAL RIVERS

Subp. 6. Figure 6.

CAMPGROUND



Statutory Authority: MS s 104.35

MANAGEMENT PLAN FOR PARTS OF THE MISSISSIPPI RIVER

6105,0800 DESIGNATION OF RIVER.

That portion of the Mississippi River from the county state aid highway No. 7 bridge at Saint Cloud to the northwestern boundaries of the city of Anoka and the city of Champlin is hereby designated a component of the Minnesota wild, scenic, and recreational rivers system.

Statutory Authority: MS s 104.35

6105.0810 STATUTORY AUTHORITY.

This designation is made by the commissioner of natural resources pursuant to the authority of the Minnesota Wild and Scenic Rivers Act, Minnesota Statutes, sections 104.31 to 104.40.

Statutory Authority: MS s 104.35

6105.0820 SCOPE.

The designation and parts 6105.0800 to 6105.0960 apply to the river and the adjacent lands as provided in the land management maps in part 6105.0950, plates 1 to 9 and the property descriptions for the land use districts.

Statutory Authority: MS s 104.35

6105.0830 CLASSIFICATION: SCENIC RIVER.

That portion of the Mississippi River and adjacent lands from the county state aid highway No. 7 bridge at Saint Cloud to the county line at the Clearwater River between Stearns and Wright counties, and state highway No. 24 in Sherburne County, is classified as scenic.

Statutory Authority: MS s 104.35

6105.0840 CLASSIFICATION: RECREATIONAL.

That portion of the designated river and adjacent lands from the county line at the Clearwater River between Stearns and Wright counties, and state highway No. 24 in Sherburne County, to the northwestern boundaries of the city of Anoka and the city of Champlin is classified as recreational, in accordance with the provision of Minnesota Statutes, section 104.33, subdivision 2, and part 6105.0060.

Statutory Authority: MS s 104.35

6105.0850 RECREATION MANAGEMENT.

- Subpart 1. **Policy.** As provided for in the management plan, the recreation management policy is to provide for the orderly use of public lands and waters within the scenic and recreational river land use district. The development of selected land and river-oriented recreational facilities and the maintenance of these will help protect the rights of private landowners, ensure quietude, prohibit trespassing, and maintain the essential quality of wild and scenic river land use districts as provided in part 6105.0210, subpart 1.
- Subp. 2. Design specifications. As provided for in part 6105.0100, subpart 3 and the management plan, the development of public or private recreational facilities within the scenic and recreational river land use districts shall conform to the design specification guidelines as shown on figures 1 to 6 in part 6105.0940.
- Subp. 3. Camping. No public river-oriented camping facilities will be provided in close proximity to private recreational developments which are designed to serve the public demand for these.
- Subp. 4. Regulated use. The recreational use of the Mississippi scenic and recreational river and adjacent public lands will be regulated where necessary to ensure that the use does not adversely affect the values for which the river qualified for designation.
 - Subp. 5. Management maps. The commissioner of natural resources adopts

6105.0850 WILD, SCENIC, AND RECREATIONAL RIVERS

the recreation management maps, plates 1 to 9 in part 6105.0950, for the protection, recreational use, and management of public lands or interests in land, for the Mississippi scenic and recreational river and its adjacent lands within the recreational river land use districts.

- Subp. 6. Funds. The division of parks and recreation shall allocate funds for maintenance of the Department of Natural Resources' recreational facilities within the Mississippi river land use districts from the department's river development and maintenance account.
- Subp. 7. Division of responsibilities. The department's enforcement division shall enter into discussions with the local units of government concerning delineation of responsibility for enforcement of applicable wild, scenic, and recreational river regulations.
- Subp. 8. Islands. All islands acquired by or transferred to the Department of Natural Resources, shall be managed in a manner consistent with the policy established in the Minnesota Wild and Scenic Rivers Act, Minnesota Statutes 1974, sections 104.31 to 104.40.
- Subp. 9. Wildlife studies. Wildlife studies will be completed, if possible, in cooperation with local groups and individuals before permanently siting any Department of Natural Resources recreational facilities within the Mississippi scenic and recreational river area.
- Subp. 10. Volunteers. The assistance of volunteer groups will be encouraged to help in the removal of litter from Department of Natural Resources water access campsites and rest areas.

Statutory Authority: MS s 104.35

6105.0860 LAND MANAGEMENT.

Subpart 1. Tributaries. The designated tributaries referred to in parts 6105.0110, subpart 3, item B, subitem (3) and 6105.0120 shall be:

- A. Saint Augusta Creek (Johnson Creek on USGS quadrangles);
- B. Plum Creek;
- C. Clearwater River:
- D. Bend Creek (Fish Creek on USGS quadrangles);
- E. Silver Creek:
- F. Otter Creek:
- G. Creek at Otsego;
- H. Elk River: and
- I. North Fork Crow River.
- Subp. 2. Management maps. The commissioner of natural resources hereby adopts the land management maps, plates 1 to 9 in part 6105.0950 to the area identified in the legal description and according to part 6105.0070, subpart 2, item B for the protection and management of lands within the scenic and recreational river land use districts.
- A. Parts 6105.0010 to 6105.0250 shall apply to all lands within the scenic and recreational river land use districts that are within unincorporated areas of the counties at the time of designations. Federal lands, however, are not subject to these parts.
- B. The land or interests in land recommended to be acquired in this plan will be acquired where funds are available for such purchases, in the manner as provided for in Minnesota Statutes 1974, section 104.37.
- C. Portions of the scenic or recreational land use districts which are within the boundaries of municipalities on the date of designation shall be covered by various provisions of parts 6105.0010 to 6105.0250 and parts 6120.2600 to 6120.3900, as specified in part 6105.0870, subparts 5 to 9.

- D. Because acquisition of land, or interests in land, is from willing sellers, at the appraised value, some lands recommended for scenic easement acquisition may be purchased in fee title. This change from the recommended acquisition would be based on the mutual agreement by and between the state of Minnesota and the landowner(s). Furthermore, additional lands, or interests in land, may be purchased in order to further the policies established in Minnesota Statutes 1974, section 104.32 and this management plan.
- E. Land exchanges will be expedited, wherever feasible, in order to acquire lands within the land use district boundaries. These exchanges will be expedited in the manner described by law. However, land exchanges will not be recommended if such exchanges would adversely affect other Department of Natural Resources management programs.

Statutory Authority: MS s 104.35

6105.0870 ADMINISTRATION OF MANAGEMENT PLAN.

Subpart 1. Scope. The land use controls referenced herein shall apply to the entire area within the land use district boundaries as identified on the land management maps, plates 1 to 9 in part 6105.0950, and the land use district property descriptions and determined in accordance with part 6105.0070, subpart 2, item B. In accordance with the Minnesota wild and scenic rivers act, Minnesota Statutes 1974, section 104.36 each local government shall, within six months of designation of the scenic and recreational river, adopt or amend its local ordinances and land use district maps to the extent necessary to comply with the statewide standards and criteria and the management plan as follows.

- Subp. 2. Stearns County. Stearns County shall enact or amend such ordinances and maps as necessary to:
- A. establish a scenic river land use district, as identified on the land management maps, plates 1 to 9 in part 6105.0950, and the land use district property descriptions for Stearns County; and
 - B. conform to the provisions of parts 6105.0010 to 6105.0250.
- Subp. 3. Sherburne County. Sherburne County shall enact or amend such ordinances and maps as necessary to:
- A. establish scenic and recreational river land use districts, as identified on the land management maps, plates 1 to 9 in part 6105.0950, and the land use district property descriptions for Sherburne County; and
 - B. conform to the provisions of parts 6105.0010 to 6105.0250.
- Subp. 4. Wright County. Wright County shall enact or amend such ordinances and maps as necessary to:
- A. establish a recreational river land use district, as identified on the land management maps, plates 1 to 9 in part 6105.0950, and the land use district property descriptions for Wright County; and
 - B. conform to the provisions of parts 6105,0010 to 6105,0250.
- Subp. 5. Saint Cloud. The municipality of Saint Cloud shall enact or amend such ordinances and maps as necessary to:
- A. establish a scenic river land use district as identified on the land management maps, plate 1 in part 6105.0950, subpart 1, and the land use district property descriptions;
- B. adopt the general development standards for lands within the scenic river land use district in accordance with the provisions of parts 6120.2600 to 6120.3900 and administer these provisions according to parts 6105.0220 to 6105.0250, as applicable; and
- C. conform to the provisions and administrative procedures of parts 6105.0010 to 6105.0070; 6105.0150; and 6105.0210 to 6105.0250.
 - Subp. 6. Clearwater, Monticello, and Elk River. The municipalities of Clear-

6105.0870 WILD, SCENIC, AND RECREATIONAL RIVERS

water, Monticello, and Elk River shall enact or amend such ordinances and maps as necessary to:

- A. establish a recreational river land use district as identified on the land management maps, plates 1 to 9 in part 6105.0950 and the land use district property descriptions;
- B. adopt the general development standards for land within the recreational river land use districts in accordance with the provisions of parts 6120.2600 to 6120.3900, as applicable, except that marinas shall not be allowed; and
- C. conform to the provisions and administrative procedures of parts 6105.0010 to 6105.0070; 6105.0150; and 6105.0210 to 6105.0250.
- Subp. 7. Becker, Dayton, and Ramsey. The municipalities of Becker, Dayton, and Ramsey shall enact or amend such ordinances and maps as necessary to:
- A. establish a recreational river land use district as identified on the land management maps, plates 1 to 9 in part 6105.0950, and the land use district property descriptions; and
- B. conform to the provisions of parts 6105.0010 to 6105.0250, except that the lot size requirements of part 6120.3300, subpart 2, item A for natural environment waters under the statewide standards and criteria for the management of municipal shoreland areas of Minnesota shall be substituted for the lot size requirements of part 6105.0110, subpart 2, item A, subitem (3).
- Subp. 8. Elk River Township. Elk River Township, excluding the presently incorporated city of Elk River, shall be subject to parts 6105.0010 to 6105.0250 until such time as it may be consolidated and incorporated. At that time those regulations required for the city of Elk River (see subpart 6) will apply to the newly incorporated area as well. In addition, the minimum setback for any new structure shall be 100 feet rather than 75 feet.
- Subp. 9. Power plants. The Northern States Power Company Sherco and Monticello power plant sites shall be listed in the Sherburne and Wright county ordinances as permitted uses. Northern States Power Company shall work with the Department of Natural Resources in determining the most appropriate location for the development of any structures or related facilities that may be located within the scenic and recreational land use district boundary. Such development shall be consistent with all other provisions of parts 6105.0080 to 6105.0200.
- Subp. 10. Land in annexation area. The portion of the land use district which is within the orderly annexation area established by the Minnesota Municipal Board adjacent to the city of Monticello in 1972 legally described in the land use district as Government Lots 1, 2, 3 and 4 of Section 18 and Government Lots 1, 2 and 3 of Section 8, Township 121 N. Range 24 W. of Wright County, shall be governed by the recreational development standards of parts 6120.2600 to 6120.3900. The zoning authority shall also conform to the provisions of parts 6105.0010 to 6105.0070; 6105.0150 to 6105.0200; and 6105.0210 to 6105.0250.

Statutory Authority: MS s 104.35

6105.0880 INTERAGENCY RECOMMENDATIONS.

Subpart 1. Federal and state relations. As authorized under Minnesota Statutes 1974, section 161.142, subdivision 4 the commissioner of transportation "...may act as agent for any other department of state, public corporation, or political subdivision of the state in accepting federal aid in their behalf for the purposes expressed in subdivisions 1 to 7." This relates to the planning, acquisition, development, maintenance, and overall administration of the Great River Road. Accordingly, it is recommended that a portion of any federal funds made available to the state of Minnesota for expenditure on the Great River Road be accepted by the commissioner of transportation, on behalf of the Department of Natural Resources, for the purposes of land acquisition related to preservation of areas adjacent to the designated recreational river and the Great River Road.

5301

It is further recommended that any proposed development, acquisition or related action concerning the Great River Road be conducted and administered in accordance with this management plan and the provisions of parts 6105.0010 to 6105,0250.

Since the Department of Natural Resources is responsible for administering the Mississippi as a scenic and recreational river, it is recommended that the state of Minnesota, through the appropriate application process, apply for those islands presently administered by the Bureau of Land Management to be transferred to the Department of Natural Resources under the authority granted the commissioner of natural resources in Minnesota Statutes 1974, section 104.35.

The Department of Natural Resources is presently working in cooperation with the Bureau of Outdoor Recreation, U.S. Department of Interior, on their study of the Mississippi River from Itasca to Anoka for possible inclusion in the national wild and scenic rivers system. This study area includes that portion of the river from Saint Cloud to Anoka hereby designated as a state scenic and recreational river. If the entire federal study area is recommended for inclusion in the national wild and scenic rivers system it is recommended that the portion from Saint Cloud to Anoka continue to be administered by the Department of Natural Resources.

Subp. 2. Other governmental units. Other governmental units:

- A. In order to further the purposes of the Minnesota Wild and Scenic Rivers Act, it is recommended that all Department of Transportation lands within the recreational river land use districts be administered in accordance with the provisions of parts 6105.0010 to 6105.0250 and this management plan. In particular, it is stated in part 6105.0100, subpart 3, item C that public accesses within the recreational river land use district will be subject to management plan specifications and will be considered as permitted uses. Also, part 6105.0200, subpart 7 states that highway waysides shall be designed in such a manner so as to harmonize with the surroundings.
- B. No Department of Natural Resources corridor trails are proposed in this management plan for the Mississippi scenic or recreational river area. Local residents and landowners may desire specific recreational trails for their area. If so, it is recommended that such trails be developed through the Department of Natural Resources' trail assistance programs. Through the department's trail assistance programs, funds for local trail development and maintenance are made available to local units of government.
- C. It is recommended that the Minnesota Department of Transportation, in cooperation with the Department of Natural Resources, Governor's Trail Advisory Committee, counties, municipalities, and other agencies and groups, conduct a study to determine an appropriate route for a bicycle route paralleling the Mississippi River from the Twin Cities to Saint Cloud.
- D. To help ensure that the outstanding heritage of the Mississippi River will be protected for future generations, it is recommended that the Minnesota Historical Society conduct an inventory of all historical and archaeological sites within the proposed scenic and recreational river land use districts, and recommend appropriate methods for preservation of those having outstanding historical significance.
- E. It is recommended that the Minnesota Pollution Control Agency be appropriated sufficient funds to conduct ongoing analysis and monitoring of water quality information, and to allow for appropriate measures to ensure that water quality regulations and standards be maintained for the Mississippi River.
- F. It is recommended that Stearns County and the city of Saint Cloud work with local groups and the Department of Natural Resources to determine the best site for location of an access to the river below the Saint Cloud dam.

Statutory Authority: MS s 104.35

6105.0900 WILD, SCENIC, AND RECREATIONAL RIVERS

6105.0900 LAND MANAGEMENT TOTALS.

Subpart 1. Land use district acreages. Land use district acreages are as follows:

Δ	Fact	Bank:
Α.	Casi	Dank.

Sherburne Anoka Co		7,103.57 630.54
Total	· -	7,734.11
B. West Bank:		
Stearns Co	unty	1,537.33
Wright Co	untv	4,714.03
Hennepin		964.25
Total		7,215.61
ta i i i i i i i i i i i i i i i i i i i	٠ _	

Subp. 2. Scenic easement acreages. Scenic easement acreages are as follows:

14,949.72

A. East Bank:

Sherburne County Anoka County	3,114.07 200.95
Total	3,315.02
B. West Bank:	
Stearns County	603.49
Wright County	1,111.12
Hennepin County	274.26
Total	1,988.87
Grand Total	5,303.89

Grand Total

Subp. 3. Fee title acreages. Fee title acreages are as follows:

A. East Bank:

Sherburne County Anoka County	460.50 9.16
Total	469.66
B. West Bank:	
Stearns County	51.45
Wright County	121.48
Hennepin County	149.96
Total	322.89
Grand Total	792.55

Statutory Authority: *MS s 104.34; 104.35*

History: 13 SR 38

6105.0910 LAND USE DISTRICT ACREAGES.

Subpart 1. T 35 N - R 31 W. The land use district acreages for T 35 N - R 31 W in Sherburne County are as follows:

A. Section 1
Government Lot 4 17.00 acres West of Road

B.: Section 12

Government Lot 1

30.00 acres West of Road

Government Lot 2	3/.20 acres West of Road
Government Lot 3	41.20 acres West of Road
Government Lot 4	23.50 acres West of Road
Government Lot 5	4.73 acres Island
Government Lot 6	15.34 acres Island
Government Lot 7	7.45 acres Island
Government Lot 8	14.88 acres Island
Government Lot 9	44.95 acres Island

C. Section 13

Government Lot 1
Government Lot 2
Government Lot 3
Government Lot 3
Government Lot 4
Government Lot 5
Government Lot 6
Government Lot 7

2.60 acres Island
1.80 acres Island
49.00 acres West
57.10 acres
48.30 acres
23.47 acres West

D. Section 24

Government Lot 1 53.60 acres
Government Lot 2 74.82 acres
Government Lot 3 72.85 acres
Government Lot 4 54.50 acres West

E. Section 25

Government Lot 1 51.38 acres West 59.85 acres West Government Lot 3 54.57 acres West

Subp. 2. T 35 N - R 30 W. The land use district acreages for T 35 N - R 30 W in Sherburne County are as follows:

A. Section 30

NW 1/4 SW 1/4 44.24 acres
Government Lot 1 43.24 acres

B. Section 31

Government Lot 3
Government Lot 2
Government Lot 1
Government Lot 1
Government Lot 1
Government Lot 1
Government Lot 3
Govern

C. Section 32

Government Lot 1 66.58 acres West of Road SW 1/4 SE 1/4 3.00 acres West of Road WW 1/4 SW 1/4 40.00 acres

Subp. 3. T 34 N - R 30 W. The land use district acreages for T 34 N - R 30 W in Sherburne County are as follows:

32.29 acres

A. Section 5

Government Lot 1

NW 1/4 NE 1/4
Government Lot 2
Government Lot 3
Government Lot 3
41.42 acres

Government Lot 3 41.42 acres Government Lot 4 44.00 acres

B. Section 8

Government Lot 1 72.60 acres
Government Lot 2 61.60 acres
Government Lot 3 9.39 acres Island

6105.0910 WILD, SCENIC, AND RECREATIONAL RIVERS

			•
C.	Section 9		
	Government Lot 1	42.75 acres South	
	Government Lot 2	38.40 acres	" ,
			**
	Government Lot 3	50.30 acres	
_			
D.	Section 14		:
	S 1/2 SW 1/4 SW 1/4	20.00 acres .	:
E.	Section 15		
	Government Lot 1	2.52 acres	
	Government Lot 2	48.55 acres South	•
			•
	SE 1/4 NW 1/4	40.00 acres	•
	Government Lot 3	40.20 acres	•
	Government Lot 4	38.60 acres	
	Government Lot 5	39.90 acres	
	Government Lot 6	30.85 acres	
		5 5 1 5 5 6 5 6 5 6 6 6 6 6 6 6 6 6 6 6	•
F.	Section 16	•	·
1.	Government Lot 1	43.00 acres	-
			·
	Government Lot 2	38.70 acres	
_			· *.
G.	Section 22	•	·
	Government Lot 1	11.00 acres	
H.	Section 23		•
	NW 1/4 NW 1/4	40.00 acres	
	Government Lot 1	33.24 acres	
	Government Lot 2	44.30 acres	•
	Government Lot 3	47.80 acres	
	Government Lot 3	47.60 acres	
	G. 41. 25		
I.	Section 25		•
	Government Lot 1	61.68 acres	•
	Government Lot 2	78.50 acres	
	Government Lot 3	31.00 acres South Par	
	Government Lot 4	19.70 acres South Par	t
J.	Section 26		
٠.	Government Lot 1	50.20 acres	
		30.20 40.03	·
K.	Section 36		
K.	Government Lot 1	54.00 00000	
			6
	Subp. 4. T 34 N - R 29 W.	The land use district a	creages for T 34 N - R 29
	Sherburne County are as	follows:	. ,
Α.	Section 30		.**
	Government Lot 1	24.05 acres West	
	Government Lot 2	26.84 acres	
	Government Lot 3	24.00 acres	
		30.57 acres	
	Government Lot 5	34.50 acres	
	Government Lot 5	54.50 deles	
В.	Section 31		
D.		9 29 00000	• • • • • • • • • • • • • • • • • • • •
	Government Lot 2	8.38 acres	
	Government Lot 1	.77 acres	•
_			••
C.	Section 32		
	Government Lot 1	44.25 acres	• • •
	Government Lot 2	58.00 acres	

		·
	Government Lot 3	45.80 acres
	Government Lot 4	35.10 acres
D.	Section 33	33.10 46.65
	S 1/2 SW 1/4 SE 1/4	20.00 acres
	Government Lot 1	36.95 acres
E.	Section 34	
	Government Lot 1	39.70 acres
	SE 1/4 SW 1/4	40.00 acres
	Government Lot 2	31.90 acres
_	Government Lot 3	25.95 acres
F.	Section 35	27.25
	Government Lot 1	
XX 2 1 .	Subp. 5. T 33 N - R 29 W.	The land use district acreages for T 33 N - R 29
	Sherburne County are as	follows:
A.		10.64 somes Telemid
	Government Lot 1 Government Lot 2	10.64 acres Island 21.90 acres
		31.75 acres
	Government Lot 4	17.00 acres West
	Government Lot 5	25.55 acres West
	Government Lot 6	56.20 acres
В.	Section 3	•
	Government Lot 1	18.34 acres
_	S	•
C.	Section 4	24.25
	Government Lot 4 Government Lot 3	34.25 acres 51.32 acres
	NE 1/4 NW 1/4	35.40 acres
	Government Lot 2	19.91 acres
	Government Lot 1	33.38 acres
		33.30 40.03
D.	Section 5	
	Government Lot 1	8.38 acres
_	~	
E.	Section 11	17.00
	Government Lot 1	17.80 acres
F.	Section 12	
••	Government Lot 1	42.35 acres
	Government Lot 2	41.16 acres South
	Government Lot 3	19.28 acres South
	Government Lot 4	56.10 acres
	Government Lot 5	45.33 acres
_		. 12
G.	Section 13	22.55
	Government Lot 1	32.55 acres
		14.44 acres
		The land use district acreages for T 33 N - R 28
	Sherburne County are as	Ioliows:
Α.	Section 18 W 1/2 NW 1/4 NW 1/4	23.40 acres
	W 1/2 NW 1/4 NW 1/4 W 1/2 SW 1/4 NW 1/4	23.40 acres
	Government Lot 2	28.50 acres All but NE 10
	S 1/2 NE 1/4 SW 1/4	20.00 acres
	Government Lot 1	30.90 acres

MINNESOTA RULES 1989

5306

6105.0910 WILD, SCENIC, AND RECREATIONAL RIVERS

	SW 1/4 SE 1/4 All but NE 1/4 of	40.00 acres
	SE 1/4 SE 1/4	30.00 acres
В.	Section 19	•
	Government Lot 3	40.13 acres
	Government Lot 2	14.00 acres Island
	Government Lot 1	2.68 acres Island
C.	Section 20	
	Government Lot 6	52.81 acres Island
	Government Lot 5	32.38 acres South
	Government Lot 4	29.70 acres South
	Government Lot 3	28.40 acres South
	Government Lot 2	25.80 acres South
	Government Lot 1	9.38 acres Island
D.	Section 21	
	Government Lot 6	45.97 acres Island
	Government Lot 5	31.42 acres
	Government Lot 4	39.70 acres
	Government Lot 3	26.74 acres
	Government Lot 2	34.20 acres
	Government Lot 1	56.27 acres
E.	Section 27	
	Government Lot 4	58.87 acres
	Government Lot 3	39.72 acres
	Government Lot 2	36.58 acres
	W 1/2 NW 1/4 SE 1/4	20.00 acres
	Government Lot 1	31.52 acres
	SE 1/4 SE 1/4	40.00 acres
F.	Section 28	
	Government Lot 1	25.20 acres
G.	Section 34	
	Government Lot 1	31.20 acres
H.	Section 35	•
	Government Lot 4	42.72 acres
	Government Lot 3	57.30 acres
	Government Lot 2	41.70 acres
	Government Lot 1	67.00 acres
I.	Section 36	
		55.63 acres
	Government Lot 1	38.50 acres
W in	Subp. 7. T 33 N - R 27 W. Sherburne County are as	The land use district acreages for T 33 N - R 27 follows:
A.	Section 31	
	SW 1/4 SE 1/4	40.00 acres
	Government Lot 1	36.60 acres
В.	Section 32	
_•		30.40 acres
	Government Lot 2	24.60 acres

5307

WILD, SCENIC, AND RECREATIONAL RIVERS 6105.0910

330/	WILD, SCENIC	L, AND RECKEATIONAL RIVERS 6105.0910
	Government Lot 3	26.06 acres
	Government Lot 4	32.37 acres
C.	Section 33	
		39.10 acres
	SE 1/4 SW 1/4	40.00 acres
	SW 1/4 SE 1/4	40.00 acres
	Government Lot 2	37.10 acres
D.	Section 34	
	Government Lot 1	58.80 acres
	Government Lot 2	33.20 acres South
	Government Lot 3	39.80 acres
		20.00 acres
	NE 1/4 SE 1/4	40.00 acres
	Government Lot 4	29.00 acres
E.	Section 35	· · · · · · · · · · · · · · · · · · ·
	Government Lot 1	38.55 acres
	Government Lot 2 Government Lot 3	33.84 acres
	Government Lot 3	19.97 acres South
S		The land use district acreages for T 33 N - R 26
W in	Sherburne County are as	follows:
Α.	Section 33	•
	Government Lot 2	39.97 acres
В.	Section 34	
	Government Lot 1	18.88 acres South
	Government Lot 2	7.00 acres SW of Road
	Government Lot 3	2.00 acres SW of Road
S		The land use district acreage for T 32 N - R 28
	Sherburne County are as a Section 1	
	Government Lot 2	31.88 acres
	Government Lot 1	36.67 acres
		The land use district acreages for T 32 N - R 27
W in A.	Sherburne County are as a Section 1	follows:
71.		31.70 acres
	Government Lot 3	
	Government Lot 2	21.00 acres
	Government Lot 1	25.00 acres
В.	Section 2	
	Government Lot 4	45.25 acres Island
	Government Lot 3	3.93 acres
	Government Lot 2	12.00 acres
	Government Lot 1	26.87 acres
C.	Section 4	
	Government Lot 2	6.20 acres
	Government Lot 1	6.80 acres
D.	Section 6	
	Government Lot 3	48.87 acres
	Government Lot 2	31.40 acres

26

6105.0910 WILD, SCENIC, AND RECREATIONAL RIVERS

	Government Lot 1	11.00 acres
9	Subp. 11. T 32 N - R 26 W	. The land use district acreages for T 32 N - R
	Sherburne County are as	
A.		·.
	Government Lot 4	4.00 acres SW of Road
	Government Lot 3	8.00 acres SW of Road
	Government Lot 2	32.00 acres SW of Road
	Government Lot 1	19.78 acres
	Government Lot 5	6.85 acres
	Government Bot 5	
B.	Section 4	
۵.	Government Lot 6	21.70 acres
	Government Lot 5	16.52 acres
	Government Lot 4	38.50 acres
	Government Lot 3	56.40 acres
	Government Lot 2	33.20 acres
	Government Lot 7	23.80 acres Island
		18.76 acres
	Government Lot 8	2.85 acres Island
	Government Lot 1	2.63 acres Island
C.	Section 5	
C.		24.00 acres South
	Government Lot 5	
	Government Lot 4	17.59 acres South
	Government Lot 3	6.10 acres South
	Government Lot 2	41.27 acres South
	Government Lot 1	8.29 acres Island
ъ	Section 6	•
D.	Section 6	21.02.0000
	Government Lot 4	21.93 acres
	Government Lot 3	24.15 acres
	Government Lot 2	35.32 acres
	Government Lot 1	50.54 acres
E.	Section 10	
E.	Government Lot 2	17.71 acres
	Government Lot 2	3.48 acres
	Government Lot 1	3.40 acres
F.	Section 11	
1.	NW 1/4 NW 1/4	40.00 acres
	SW 1/4 NW 1/4	40.00 acres
	NW 1/4 SW 1/4	40.00 acres
	Government Lot 1	37.00 acres
	Government Bot 1	57.00 deles
G.	Section 13	
٥.	SW 1/4 SW 1/4	40.00 acres
	5	
H.	Section 14	
11.	Government Lot 4	32.77 acres
	Government Lot 3	41.42 acres West Part (less 20 acres)
	Government Lot 2	29.45 acres
	NW 1/4 SE 1/4	30.00 acres All but NE 1/4-10 acres
	Government Lot 1	32.77 acres
	SE 1/4 SE 1/4	40.00 acres
I.	Section 23	•
	Government Lot 1	6.67 acres
	= 3 · -	• • • • • • • • • • • • • • • • • • • •

5309	WILD, SCEN	IIC, AND RECREATIONAL RIVERS 6105.0910
J.	Section 24	
٠.	Government Lot 4	39.07 acres
	Government Lot 3	56.22 acres
	Government Lot 2	22.81 acres
	Government Lot 1	17.00 acres South
9		V. The land use district acreages for T 32 N - R 25
W in	Anoka County are as fo	llows:
A.		
	Government Lot 4	29.00 acres SW of Road
	SW 1/4 NW 1/4	11.00 acres South of Road
	Government Lot 5 Government Lot 6	32.00 acres SW of Road 22.00 acres SW of Road
	SE 1/4 SE 1/4	4.00 acres Sw of Road
	OL 1/4 OL 1/4	4.00 acres south of Road
В.	Section 28	
	Government Lot 1	36.84 acres
~	Cartian 20	•
C.	Section 29	20 60 0000
	Government Lot 1 Government Lot 2	38.60 acres 50.70 acres
	Government Lot 2 Government Lot 3	39.90 acres
	Government Lot 3 Government Lot 4	35.55 acres
		22.22 ₩₩.₩
D.	Section 30	
	Government Lot 1	44.80 acres
	Government Lot 2	45.80 acres
E.	Section 32	
	Government Lot 1	7.20 acres
F.	Section 33	
	Government Lot 1	22.95 acres
	Government Lot 2	40.30 acres
	Government Lot 3	36.10 acres South
G.	Section 34	
	Government Lot 1	29.18 acres
	Government Lot 2	38.30 acres South
	Government Lot 3	27.82 acres South
	Government Lot 4	28.50 acres South
H.	Section 35	
11.	Government Lot 1	10.00 acres
9		W. The land use district acreages for T 124 N - R
28 W	in Stearns County are a	is follows:
A.	Section 13	
	Government Lot 3	3.88 acres
	Government Lot 4	20.12 acres
p	Section 24	
В.	Section 24 Government Lot 1	57.58 acres
	Government Lot 2	29.32 acres
	Government Lot 2 Government Lot 3	22.92 acres
	Government Lot 4	23.65 acres
		·

Section 25

Government Lot 1

17.15 acres East

6105.0910 WILD, SCENIC, AND RECREATIONAL RIVERS

	Government Lot 2	19.82 acres E	ast
	E 1/2 NW 1/4 SW 1/4	15.33 acres L	ess the southerly 300 feet
	Government Lot 3		ess the southerly 300 feet
	Government Lot 4	22.85 acres	·
	Government Lot 5	48.98 acres	
D.	Section 36		
	Government Lot 1	44.66 acres	
	Government Lot 2	26.15 acres	
	Government Lot 3	29.20 acres	
	Government Lot 4	27.96 acres	
9	Subp. 14, T 123 N - R 28 V	V. The land us	e district acreage for T 123 N - R
28 W	in Stearns County is as fo	ollows:	U
	Section 1		•
	Government Lot 1	10.60 acres	(within 300 feet of river)
	Government Lot 2	10.00 acres	(within 300 feet of river)
	Government Lot 3	21.10 acres	(all east of railroad
			right of way)
9	Subp. 15. T 123 N - R 27 W	V. The land use	e district acreages for T 123 N - R
	in Stearns County are as		
Α.	Section 6		
	Government Lot 1	29.10 acres	
В.	Section 7		
	Government Lot 3	30.08 acres	
	SE 1/4 NW 1/4	40.00 acres	
	Government Lot 2	40.00 acres	
	Government Lot 1	20.62 acres	
	NE 1/4 SE 1/4	40.00 acres	
	•		
C.	Section 8		
	Government Lot 2	36.34 acres	
	Government Lot 1	25.82 acres	
	E 1/2 SW 1/4 SW 1/4	20.00 acres	
	_		
D.	Section 17		
	Government Lot 4	40.52 acres	
	Government Lot 3	39.35 acres	
	Government Lot 2	34.65 acres	
	Government Lot 1	25.10 acres	
-	G 20		
E.	Section 20	26 42 25	
	Government Lot 2	26.43 acres	
	N 1/2 SW 1/4 NE 1/4	20.00 acres	
	Government Lot 1	25.18 acres	
	N 1/2 NE 1/4 SE 1/4	20.00 acres	
F.	Section 21		
г.	Government Lot 3	41.92 acres	
	Government Lot 2	37.96 acres	•
	Government Lot 1	48.10 acres	
	Government Lot I	70.10 acies	
G.	Section 26		
J.	Government Lot 2	33.25 acres	
	Government Lot 1	29.42 acres	
	Covernment Lot 1	LJ.7L dolos	
H.	Section 27		·
			

60.97 acres Government Lot 4 Government Lot 3 31.58 acres 11.72 acres North Government Lot 2 Government Lot 1 23.95 acres

I. Section 28

> Government Lot 2 60.62 acres

SE 1/4 NW 1/4 32.00 acres NE of Road

SW 1/4 NE 1/4 40.00 acres Government Lot 1 41.26 acres

J. Section 35

> 40.00 acres Government Lot 5

Subp. 16. T 123 N - R 27 W. The land use district acreage for T 123 N - R 27 W in Wright County are as follows:

Section 35

19.00 acres East of Road Government Lot 4 Government Lot 5 3.65 acres East of Road Government Lot 3 11.00 acres East of Road Government Lot 1 16.45 acres East of Road 27.15 acres East of Road Government Lot 2 SE 1/4 NW 1/4 2.00 acres East of Road

Subp. 17. T 122 N - R 27 W. The land use district acreages for T 122 N - R 27 W in Wright County are as follows:

Section 2

NE 1/4 NE 1/4 36.00 acres

B. Section 1

Government Lot 5 15.95 acres Government Lot 4 39.93 acres Government Lot 3 27.35 acres Government Lot 2 46.10 acres Government Lot 1 41.05 acres

Subp. 18. T 122 N - R 26 W. The land use district acreages for T 122 N - R 26 W in Wright County are as follows:

Section 5

Government Lot 1 14.82 acres

Section 6 В.

> Government Lot 2 58.76 acres Government Lot 1 24.45 acres

Section 7

Government Lot 9 28.20 acres

Government Lot 8 12.00 acres North Half Government Lot 6 11.05 acres North

Government Lot 4 8.65 acres Northwest Corner

Government Lot 3 16.15 acres West

Government Lot 2 19.32 acres All but SE 10

D. Section 8

.33.36 acres Government Lot 5 51.82 acres Government Lot 4 36.00 acres Government Lot 3 56.95 acres Government Lot 2

6105.0910 WILD, SCENIC, AND RECREATIONAL RIVERS

E.	Section 9	
	Government Lot 1	27.56 acres
F.	Section 13	·
	Government Lot 1	21.58 acres
G.	Section 14	
	Government Lot 5	43.30 acres
	Government Lot 4	41.22 acres
	Government Lot 3	40.62 acres
	Government Lot 2	25.18 acres
	Government Lot 1	38.00 acres
	SE 1/4 SE 1/4	40.00 acres
H.	Section 15	
	Government Lot 4	38.56 acres North
	Government Lot 3	30.42 acres
	Government Lot 2	29.90 acres
	Government Lot 1	33.45 acres
I.	Section 16	
	Government Lot 4	59.55 acres
		39.10 acres
	Government Lot 2	34.82 acres
	Government Lot 1	17.85 acres
J.	Section 24	·
	NW 1/4 NW 1/4	40.00 acres
	Government Lot 3	28.35 acres
	Government Lot 2	49.08 acres
	Government Lot 1	29.28 acres 40.00 acres
•	NE 1/4 SE 1/4 Subp. 10 T 122 N - P 25 W	7. The land use district acreages for T 122 N - R
	in Wright County are as f	
A.	Section 19	(c)10 % (c)
	Government Lot 1	16.26 acres
	Government Lot 2	20.32 acres
В.	Section 30	
	Government Lot 1	36.15 acres
	Government Lot 2	55.56 acres
	Government Lot 3	47.48 acres
	Government Lot 4	45.35 acres ALL but SW 10
C.	Section 31	
	Government Lot 1	39.88 acres
D.	Section 32	
	Government Lot 4	22.35 acres
	NW 1/4 SW 1/4 NW 1/4	
	Government Lot 3	29.00 acres
	NW 1/4 NW 1/4 SW 1/4	
	Government Lot 2	19.30 acres North
	Government Lot 1	32.72 acres North
E.	Section 33	
• •	Government Lot 4	32.28 acres

MINNESOTA RULES 1989

5313 WILD, SCENIC, AND RECREATIONAL RIVERS 6105.0910

	,	10, 12, 12, 12, 12, 12, 12, 12, 12, 12, 12
	Government Lot 3	32.05 acres
	Government Lot 3	27.15 acres
	Government Lot 2	48.12 acres
	Government Lot 1	40.12 acres
F.	Section 34	
1.	Government Lot 1	36.26 pares
25 11	Subp. 20. 1 121 N - K 25	W. The land use district acreages for T 121 N - R
	in Wright County are as	s follows:
A.		7.03
	Government Lot 1	7.82 acres
В.	Section 3	
D.	NW 1/4 NW 1/4	41.40 0000
		41.40 acres 33.06 acres
	Government Lot 4	
	Government Lot 3	31.18 acres East
	Government Lot 2	43.75 acres
	Government Lot 1	20.00 acres North of 152 and West & North of Side Streets
		west & North of Side Streets
C.	Section 11	
C.	Section 11	42.00 acres North of Street, one block
		North of Main
		1401th of Walli
D.	Section 12	
٠.	Government Lot 3	10.00 acres North
	Government Lot 2	34.10 acres North
	Government Lot 1	40.65 acres
E.	Section 13	
	NW 1/4 NE 1/4	40.00 acres
	NE 1/4 NE 1/4	40.00 acres
5	Subp. 21. T 121 N - R 24	W. The land use district acreages for T 121 N - R
24 W	in Wright County are as	follows:
A.	Section 7	
	Government Lot 1	0.52 acres
	Government Lot 2	3.69 acres
В.	Section 8	
	Government Lot 1	23.10 acres
	Government Lot 2	39.20 acres
	Government Lot 3	40.48 acres
	Government Lot 4	42.00 acres
~	a .: 0	
C.	Section 9	20.70
	Government Lot 2	29.70 acres
	Government Lot 3	16.22 acres Island
	Government Lot 4	24.47 acres Island
	Government Lot 1	4.00 acres
ъ	Section 10	
D.	Section 10	20.16

E. Section 11

Government Lot 1

Government Lot 2

Government Lot 3

Government Lot 4 N 1/2 SW 1/4 SE 1/4 28.16 acres

41.00 acres

22.10 acres

54.50 acres 20.00 acres

6105.0910 WILD, SCENIC, AND RECREATIONAL RIVERS

	Government Lot 1	57.50 acres			
	Government Lot 2	19.42 acres			:
F.	Section 13				
	Government Lot 4	36.55 acres			
	Government Lot 3	31.87 acres			
		23.75 acres	•		•
	Government Lot 1	34.62 acres			:
G.	Section 14				
G .	N 1/2 NE 1/4 NW 1/4	20.00 acres			
		35.10 acres			
		31.46 acres			
		•			
Η.	Section 15				• .
	NW 1/4 NW 1/4 NW 1/4	10.00 acres			
	S4 16				•
I.	Section 16 NE 1/4 NW 1/4	39.50 acres			
	NE 1/4 NW 1/4 NW 1/4 NE 1/4	39.50 acres 33.62 acres			
	NW 1/4 NE 1/4 NE 1/4 NE 1/4	38.46 acres			
	NE 1/4 NE 1/4	30.40 acres			
J.	Section 18				
٠.		38.08 acres			
	Government Lot 3	22.10 acres			
	Government Lot 2	22.75 acres			
	Government Lot 1	38.42 acres			
5	Subp. 22. T 121 N - R 23 W	. The land use	district acreage:	s for T	121 N - R
	in Wright County are as f				
A.				·	
	Government Lot 1	11.80 acres			
В.	Section 10				•
D,		53.75 acres			
	Government Lot 1	33.73 acres			
C.	Section 14				
•	Government Lot 1	24.18 acres			
	Government Lot 2	32.70 acres			!
D.	Section 15	44.00	•		
	Government Lot 5	44.00 acres			
	Government Lot 4	49.20 acres	•		
	SW 1/4 NE 1/4	40.00 acres			
	Government Lot 3 Government Lot 2	32.22 acres 27.50 acres			
	Government Lot 1	35.87 acres			
	E 1/2 E 1/2 SE 1/4	40.00 acres			
	21/221/2021/	10.00 40105			
E.	Section 16				
	Government Lot 4	37.12 acres			
	Government Lot 3	20.14 acres No	orth		- •
	Government Lot 2	37.00 acres			
	Government Lot 1	40.32 acres			
_	Service 17				
F.	Section 17	20.00			
	Government Lot 4 SW 1/4 NW 1/4	30.00 acres 40.00 acres			
	244 1/4 14 AA 1/4	40.00 acres			

	•	
	Government Lot 3	46.50 acres
	Government Lot 2	36.47 acres
	Government Lot 1	35.86 acres
G.	Section 18	
٠.	Government Lot 5	34.46 acres
	Government Lot 4	61.15 acres
	Government Lot 3	45.20 acres
	N 1/2 SE 1/4 NE 1/4	20.00 acres
	Government Lot 2	25.20 acres
	Government Lot 1	6.57 acres
	Government Bot 1	0.57 40105
Н.	Section 23	
11.	Government Lot 1	38.18 acres
	Government Lot 2	38.20 acres
	Government Lot 2	44.84 acres
	Government Lot 4	46.10 acres
	Government Lot 4	40.10 acres
I.	Section 25	
1.	Government Lot 3	10.90 acres
		18.90 acres
	Government Lot 2	
	Government Lot 1	6.48 acres
J.	Section 26	
	Government Lot 1	East of Minn. Hwy. 101
		and County Hwy. 36
	Government Lot 2	East of County Hwy. 36
	Government Lot 3	36.40 acres
	Government Lot 4	44.07 acres
		•
K.	Section 36	
	Government Lot 2	37.50 acres
	Government Lot 1	36.20 acres
	Government Lot 3	31.00 acres North
	Government Lot 4	31.88 acres North
	NW 1/4 SE 1/4	9.00 acres North of Road
	Government Lot 5	16.70 acres North of Road
9	Subp. 23. T 121 N - R 23	W. The land use district acreage for T 121 N - R
23 W	in Hennepin County are	e as follows:
	Section 36	
	Government Lot 5	10.00 acres
9		W. The land use district acreage for T 121 N - R
22 W	in Hennepin County are	e as follows:
	Section 31	
	Government Lot 1	17.00 acres North of Road
	Government Lot 2	27.00 acres Northeast of Road
	Government Lot 3	43.30 acres Northeast of Road
	Government Lot 4	53.00 acres Island
•		W. The land use district acreages for T 120 N - R
	in Hennepin County are	
A.	Section 4	, , , , , , , , , , , , , , , , , , ,
4 8.	Government Lot 1	9.22 acres
	Government Lot 2	18.17 acres
	Jordinione Lot 2	TOTAL MOTOR

B. Section 5

Government Lot 1 14.46 acres Island

6105.0910 WILD, SCENIC, AND RECREATIONAL RIVERS

Government Lot 2	28.00 acres
NW 1/4 SW 1/4	40.00 acres
Government Lot 3	33.60 acres
Government Lot 4	34.40 acres
Government Lot 5	10.90 acres

C. Section 6

Government Lot 1 11.83 acres Island
Government Lot 2 3.00 acres
Government Lot 3 56.08 acres

D. Section 8

N 1/2 NE 1/4 NE 1/4 20.00 acres

E. Section 9

NW 1/4 NW 1/4 40.00 acres NE 1/4 NW 1/4 40.00 acres Government Lot 1 36.88 acres

F. Section 10

Government Lot 3
Government Lot 4
Government Lot 5
Government Lot 6
Government Lot 1
Government Lot 1
Government Lot 2
NE 1/4 SE 1/4 SW 1/4
Government Lot 3
52.00 acres
28.00 acres
North
30.50 acres North
36.62 acres Island
33.85 acres Island
10.00 acres

G. Section 11

Government Lot 1
Government Lot 2
Government Lot 3
Government Lot 3
SW 1/4 SE 1/4
Government Lot 4
28.82 acres
41.25 acres
29.14 acres
40.00 acres
26.60 acres

H. Section 14

NE 1/4 NE 1/4 40.00 acres

Subp. 26. Total acreages. The total land use district acreages for Sherburne, Anoka, Stearns, Wright, and Hennepin Counties are as follows:

7,103.57
630.54
1,537.33
4,675.23
964.25
7,215.61

East of River Total 7,734.11

14,949,72

Statutory Authority: MS s 104.34; 104.35

History: 13 SR 38

6105.0911 [Amendment merged into 6105.0910, 9 SR 2341]

6105.0920 SCENIC EASEMENTS.

Subpart 1. T 35 N - R 31 W. The scenic easements for T 35 N - R 31 W in Sherburne County are as follows:

Grand Total

A.	Section 13		
	Government Lot 4	49.00	the west
	Government Lot 5	37.10	the south
	Government Lot 6	48.30	
	Government Lot 7	23.47	the south
В.	Section 24		
	Government Lot 1	33.60	
	Government Lot 2	48.82	except the island
	Government Lot 3	30.85	except the island
	Government Lot 4	18.50	except the island (the west)
_		•	
C.	Section 25	0.20	
	Government Lot 1	8.38	except the island (the west)
	Government Lot 2	10.85	except the island
	Government Lot 3	54.57	except the island
			nic easements for T 35 N - R 30 W in
	burne County are as follo	ows:	
Α.	Section 30		:
	Government Lot 1	43.24	
В.	Section 31		
D.	Government Lot 3	27.00	all but NE 40
	Government Lot 2	13.74	an out it to
	Government Lot 1	39.55	the south
	00.00.00.00.00.00	07.00	
C.	Section 32		
	SW 1/4 NW 1/4		
	SW 1/4	10.00	,
	Government Lot 1	41.58	
	a		
			nic easements for T 34 N - R 30 W in
	burne County are as follo	ows:	
A.	Section 5	22.20	
	Government Lot 1	32.29	
	Government Lot 2	27.10	••
	Government Lot 3	21.42	
	Government Lot 4	44.00	
В.	Section 8		•
D.	Government Lot 1	52.60	the west
	Government Lot 1	32.00	· ·
C.	Section 9		
	Government Lot 1	42.75	the south
	Government Lot 2	38.40	
	Government Lot 3	50.30	•
D.	Section 15		
	Government Lot 2	28.55	the south
	S 1/2 SE 1/4		•
	NW 1/4	20.00	
	Government Lot 3	40.20	•
•	Government Lot 4	18.60	the south
	Government Lot 5	9.90	•
	Government Lot 6	30.85	•
			•

Section 16

E.

6105.0920 WILD, SCENIC, AND RECREATIONAL RIVERS

	Government Lot 1 Government Lot 2	43.00 38.70	
			nic easements for T 34 N - R 30 W in
Sner A.	burne County are as follow Section 14	/s:	
л.	S 1/2 SW 1/4		
	SW 1/4	20.00	
_	G .: 00		
В.	Section 22 Government Lot 1	11.00	·
	Government Lot 1	11.00	•
C.	Section 23		
	NW 1/4 NW 1/4	40.00	
	Government Lot 1	33.24	All but Anomae Ctiples are
	Government Lot 3	43.80	All but 4 acres-Stickney wayside
			wayside
D.	Section 25		
	Government Lot 1	21.68	just the SW
	Government Lot 2 Government Lot 3	11.00 31.00	south
	Government Lot 3	19.70	south
		17170	
E.	Section 26	20.20	111 (2)17 20
	Government Lot 1	30.20	all but NE 20 acres
F.	Section 36		
	Government Lot 1		
			nic easements for T 34 N - R 29 W in
	burne County are as follow Section 30	rs:	
Α.	Government Lot 1	24.05	the west
	Government Lot 2	26.84	the west
	Government Lot 3		
	Government Lot 4	30.57	
	Government Lot 5	34.50	
В.	Section 31		
	Government Lot 1	0.77	
	Government Lot 2	8.30	
C.	Section 32		
	Government Lot 1	24.25	the west
	Government Lot 2	18.00	the south
	Government Lot 3	5.80	the south
D.	Section 34		
	Government Lot 2	21.90	
E.	Section 35		
L.	Government Lot 1	14.00	south of road
:		The scer	nic easements for T 33 N - R 29 W in
Sher	burne County are as follow		
Α.		10.00	south of road
	Government Lot 2 Government Lot 3	10.00 3.00	south of road

MINNESOTA RULES 1989

5319 WILD, SCENIC, AND RECREATIONAL RIVERS 6105.0920

	Government Lot 4 Government Lot 5 Government Lot 6	17.00 25.55 56.20	the west			
B.	Section 3 Government Lot 1	18.34				
C.	Section 11 Government Lot 1			•		
~ .	Subp. 7. T 33 N - R 2	9 W. The scen	nic easement	s for T 33 l	N - R 29 W	in
	burne County are as for	ollows:			•	
A.	Section 12 Government Lot 1	42.35	1 to 1			
	Government Lot 1 Government Lot 2	41.16	south		٠.	
	Government Lot 3	19.28	south			
	Government Lot 4	36.10	the west			
	Government Lot 5	15.33	the west			
					•	
В.	Section 13					
	Government Lot 1	32.55			. 1	
_	Government Lot 2	14.44				
	Subp. 8. T 33 N - R 2		nic easement	s for T 33 I	N - R 28 W	in
	ourne County are as for	ollows:		•		
A.	Section 18 W 1/2 NW 1/4					
	W 1/2 NW 1/4 NW 1/4	23.40				
	W 1/2 SW 1/4	23.40				
	NW 1/4	23.40			•	
	Government Lot 2	28.50	•			
	Government Lot 1	30.90				
	S 1/2 NE 1/4					
	SW 1/4	20.00				
	SW 1/4 SE 1/4	40.00	-11.1 . 4 NIC :	114		
	SE 1/4 SE 1/4	30.00	all but NE	1/4		
В.	Section 19		•			
2.	Government Lot 3	40.13				
C.	Section 20		1			
	Government Lot 5	32.38	south			
	Government Lot 4	29.70				
	Government Lot 3	28.40	south			
	Government Lot 2	25.80	south	••		
D.	Section 21					
٠.	Government Lot 5	31.42	• •			
	Government Lot 4	39.70	4.		•	
	Government Lot 3	26.74			•	
	Government Lot 2	34.20				
	Government Lot 1	36.27		2		
_	0 -41 - 27					
E.	Section 27	-58.87		-		
	Government Lot 4 Government Lot 3	19.72	west	;		
	Government Lot 3	36.58	MC21			
	Government Lot 2 Government Lot 1	21.52				

6105.0920 WILD, SCENIC, AND RECREATIONAL RIVERS

_	~	~ ~
F.	Section	') X
	occuon	20

Government Lot 1 25.20

G. Section 34

Government Lot 1 31.20

Subp. 9. T 32 N - R 27 W. The scenic easements for T 32 N - R 27 W in Sherburne County are as follows:

Section 6

Government Lot 2 31.40 Government Lot 1 11.00

Subp. 10. T 33 N - R 27 W. The scenic easements for T 33 N - R 27 W in Sherburne County are as follows:

A. Section 31

SE 1/4 SW 1/4

SE 1/4 10.00 Government Lot 1 36.60

B. Section 32

Government Lot 1 30.40 Government Lot 2 24.60

C. Section 33

Government Lot 1 19.10 south

S 1/2 SE 1/4

SW 1/4 20.00

S 1/2 SW 1/4

SE 1/4 20.00

Government Lot 2 17.10 south

Subp. 11. T 32 N - R 27 W. The scenic easements for T 32 N - R 27 W in Sherburne County are as follows:

Section 4

Government Lot 2 6.20 Government Lot 1 6.80

Subp. 12. T 33 N - R 27 W. The scenic easements for T 33 N - R 27 W in Sherburne County are as follows:

A. Section 34

Government Lot 1 12.80 Government Lot 3 19.80 Government Lot 4 29.00

B. Section 35

Government Lot 2 13.84 south

Subp. 13. T 32 N - R 26 W. The scenic easements for T 32 N - R 26 W in Sherburne County are as follows:

A. Section 4

Government Lot 6 9.00 south Government Lot 3 16.40 south Government Lot 2 33.20 Government Lot 8 18.70

B. Section 5

Government Lot 2 18.00 south

C. Section 10

Government Lot 2 17.71 Government Lot 1 3.48

Subp. 14. T 32 N - R 25 W. The scenic easements for T 32 N - R 25 W in Anoka County are as follows:

Α.	Section	

Government Lot 2 30.70 Government Lot 3 19.90 south

B. Section 32

Government Lot 1 7.20

C. Section 33.

Government Lot 1 22.95
Government Lot 2 20.30 the south
Government Lot 3 16.10 the southwest

D. Section 34

Government Lot 1	19.18	the south
Government Lot 2	28.30	the south
Government Lot 3	17.82	the south
Government Lot 4	18.50	the south

Subp. 15. T 124 N - R 28 W. The scenic easements for T 124 N - R 28 W in Stearns County are as follows:

A. Section 24

Government Lot 3 22.92 Government Lot 4 23.65

B. Section 36

Government Lot 4 27.96

Subp. 16. T 123 N - R 28 W. The scenic easements for T 123 N - R 28 W in Stearns County are as follows:

Section 1

Government Lot 1 11.26

Government Lot 2 12.74 the east

Government Lot 3 35.07

Subp. 17. T 123 N - R 27 W. The scenic easements for T 123 N - R 27 W in Stearns County are as follows:

A. Section 6

Government Lot 1 19.10

B. Section 7

Government Lot 3 10.08

C. Section 17

Government Lot 2 34.65 Government Lot 1 25.10

D. Section 20

Government Lot 2 26.43 Government Lot 1 25.18 N 1/2 SE 1/4 NE 1/4 20.00

E. Section 21

Government Lot 2 6.00 Government Lot 1 8.10

F. Section 26

6105.0920 WILD, SCENIC, AND RECREATIONAL RIVERS

	Government Lot 2	33.25		on the second
_	Service 27			
G.	Section 27 Government Lot 4	60.97		
	Government Lot 3	31.58		
	Government Lot 2	11.72		•
	Government Lot 1	23.85		
	Government Bot 1	23.03		
H.	Section 28			
	Government Lot 2	20.62		1 · 1 · 1 · 1
	E 1/2 SE 1/4			
	NW 1/4	32.00		150 Page 120
	SW 1/4 NE 1/4	40.00		
	Government Lot 1			
			cenic easemen	nts for T 122 N - R 27 W
in W	right County are as foll	ows:		
	Section 1	27.25		•
	Government Lot 3			4- 6 T 122 N D 26 W
in W	right County are as following	ow. The se	cenic easemer	ts for T 122 N - R 26 W
111 W		Ows.		
71.	Government Lot 3	16.15	west	
	Government Lot 2	5.00	***************************************	
В.				
	Government Lot 5	13.36	west	•
	Government Lot 4	11.82		
	Government Lot 3	6.00	•	
	Government Lot 1	16.95		
C.	Section 13			
C.	Government Lot 1	21.58		.*
	Government Lot 1	21.50	·	
D.	Section 14			
	Government Lot 5	23.30	19	· · ·
	Government Lot 2	5.18	·.	
	Government Lot 1	18.00		•
	E 1/2 SE 1/4			
	SE 1/4	20.00		
E.	Section 15			
E.	Government Lot 4	18.56		
	Government Lot 3	30.42		
	Government Lot 2	9.90		A Section of the sect
	Government Lot 1	13.45	•	
F.	Section 16		•	\$**·
	Government Lot 2	34.82		
	Government Lot 1	17.85		
C	Section 24			•
G.	Section 24 NW 1/4 NW 1/4	40.00	•	
	Government Lot 3	28.35		
	Government Lot 3 Government Lot 2	19.08		
	Government Lot 2	19.28		
	E 1/2 NE 1/4	- /		
	SE 1/4	20.00		•

Subp. 20. T 122 N - R 25 W. The scenic easements for T 122 N - R 25 W in Wright County are as follows:

A. Section 19

Government Lot 1 16.26 Government Lot 2 20.32

B. Section 30

Government Lot 1 33.15 NE of road Government Lot 2 26.56 NE of road Government Lot 3 47.48 Government Lot 4 45.35

Government

Section 31
Government Lot 1 9.88

Subp. 21. T 122 N - R 25 W. The scenic easements for T 122 N - R 25 W in Wright County are as follows:

A. Section 32

C.

Government Lot 4 22.35
Government Lot 3 16.00
Government Lot 2 12.56 north
Government Lot 1 12.72

B. Section 33

Government Lot 1 28.12 north

Subp. 22. T 121 N - R 24 W. The scenic easements for T 121 N - R 24 W in Wright County are as follows:

A. Section 9

Government Lot 2 4.00

B. Section 10

Government Lot 2 21.00 Government Lot 3 22.10

C. Section 11

Government Lot 2 9.42

D. Section 13

Government Lot 4 36.55 Government Lot 3 11.87 Government Lot 2 3.75 Government Lot 1 14.62

E. Section 14

Government Lot 2 35.10 Government Lot 1 31.46

F. Section 16

NE 1/4 NW 1/4 19.50 NW 1/4 NE 1/4 13.62

Subp. 23. T 121 N - R 23 W. The scenic easements for T 121 N - R 23 W in Wright County are as follows:

A. Section 18

Government Lot 4 20.00 southern 20 acres Government Lot 3 15.20 Government Lot 2 25.20

6105.0920 WILD, SCENIC, AND RECREATIONAL RIVERS

В.	Section 25 Government Lot 3	5.00	NE of road
C.	Section 26 Government Lot 2 Government Lot 3 Government Lot 4	13.70 10.00 7.00	NE of road NE of road
D.	Government Lot 2 Government Lot 3 Government Lot 4 Government Lot 5	7.00 12.00 32.88 13.00	NE of road North and NE of road North of road & west of Crow River
T	Subp. 24. T 120 N - R 2	2 W. The so	cenic easements for T 120 N - R 22 W
in F	Iennepin County are as for Section 4	oliows:	·
A.	Government Lot 1	9.22	
		7.22	
В.	Section 5 Government Lot 5	9.10	N of road
C.	Section 8 NE 1/4 NE 1/4	2.00	N of road
D.	Section 9 NW 1/4 NW 1/4 NE 1/4 of NW 1/4	12.00 12.00	N of road N of road
E.	Section 10 Government Lot 3 NE 1/4 SE 1/4 SW 1/4 Government Lot 4 Government Lot 5 Government Lot 6	25.00 2.00 16.00 20.63 30.50	NE of road NE of road NE of road North North
F.	Section 11 Government Lot 1 Government Lot 2 Government Lot 3 Government Lot 4	28.82 41.25 29.14 26.20	North
G.	NE 1/4 NE 1/4 NE 1/4	10.00 s. The total	scenic easement district acreages for

Subp. 25. Total acreages. The total scenic easement district acreages for Sherburne, Anoka, Stearns, Wright, and Hennepin Counties are as follows:

Sherburne County Total	3,114.07
Anoka County Total	200.95
Stearns County Total	603.49
Wright County Total	1,111.12
Hennepin County Total	274.26
West Total	1.988.87

East Total 1,988.87

Fast Total 3,315.02

Grand Total 5,303.89

Statutory Authority: MS solves Statutes, State of Minnesota. All Rights Reserved.

6105.0930 FEE ACQUISITIONS.

Subpart 1. T 35 N - R 31 W. The fee acquisitions for T 35 N - R 31 W in Sherburne County are as follows:

Α.	Section	24

Government Lot 2	26.00	Island
Government Lot 3	42.00	Island
Government Lot 4	36.00	Island

B. Section 25

Government Lot 1	43.00	Island
Government Lot 2	29.00	Island
Government Lot 3	10.00	Island

Subp. 2. T 33 N - R 29 W. The fee acquisitions for T 33 N - R 29 W in Sherburne County are as follows:

A. Section 2

Government Lot 1 10.6	4 Island
-----------------------	----------

B. Section 19

Government Lot 2	14.00
Government Lot 1	2.68

C. Section 20

Government Lot 6	52.81	Island
unsurveyed	4.50	Island
unsurveyed	5.00	Island
Government Lot 1	9.38	Island

D. Section 21

Government Lot 6	45.97	Tala - d
Government Lot o	43.97	Island

Subp. 3. T 33 N - R 26 W. The fee acquisitions for T 33 N - R 26 W in Sherburne County are as follows:

Section 35

Government Lot 1 38.55

Subp. 4. T 32 N - R 27 W. The fee acquisitions for T 32 N - R 27 W in Sherburne County are as follows:

Section 2

Section 2		
Government Lot 4	45.25	Island
Government Lot 3	3.93	Island

Subp. 5. T 32 N - R 26 W. The fee acquisitions for T 32 N - R 26 W in Sherburne County are as follows:

A. Section 3

Government Lot 5	6.85	Island

B. Section 4

Government Lot 7	23.80	Island
Government Lot 1	2.85	Island

C. Section 5

Government Lot 1 8.29 Island

Subp. 6. T 32 N - R 25 W. The fee acquisitions for T 32 N - R 25 W in Anoka County are as follows:

Section 33 9.16

Subp. 7. T 124 N - R 28 W. The fee acquisitions for T 124 N - R 28 W in Stearns County are as follows:

6105	5.0930 WILD, SCENIC,	AND RECREATIO	NAL RIVERS	5326
Α.	Section 13 unsurveyed island unsurveyed island	1.45 5.00 2.00	Island	
В.	Section 25	28.00		•
	Subp. 8. T 123 N - R 27 rns County are as follow Section 17		ions for T 123 N - R 2	7 W in
	unsurveyed island	2.00	. •	
В.	Section 20 unsurveyed island	12.00	· · · · · · · · · · · · · · · · · · ·	
C.	unsurveyed island	1.00		
	Subp. 9. T 121 N - R 24 tht County are as follow Section 16		ions for T 121 N - R 24	4 W in
	Government Lot 3 Government Lot 2	16.22 24.47		
Wrig	Subp. 10. T 121 N - R 2 tht County are as follow Section 7	3 W. The fee acquisi	tions for T 121 N - R 2	3 W in
71.	Government Lot 1	11.80	Island	
В.	Section 9 unsurveyed island	6.90		
C.	Section 18 Government Lot 1	6.51	Island	
D.	Section 25	£ 49	Tolon d	•
	Government Lot 1. Government Lot 2	6.48 18.90	Island Island	
E. ,	Government Lot 1		Island	
Hen	Subp. 11. T 121 N - R 2 2 nepin County are as followed Section 31	2 W. The fee acquisinows:	tions for T 121 N - R 22	2 W in
	Government Lot 4	53.00	Island	3 XV :
	Subp. 12. T 120 N - R 2 nepin County are as folk Section 5	ows:	;	2 W 1n
	Government Lot 1	14.46	Island	
В.	Section 6 Government Lot 1	11.83	Island	
C.	Section 10 Government Lot 1 Government Lot 2	36.82 33.85	Island Island	
subp	Subp. 13. Totals. The parts 1 to 12 for Sherburn	total fee acquisition	s for properties describ	
are a	s follows:	Sherburne County	Total 460.50	

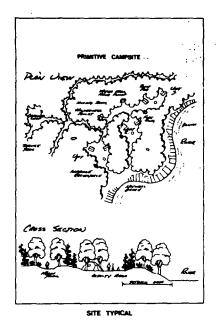
MINNESOTA RULES 1989

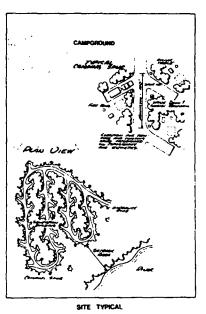
5327 WILD, SCENIC, AND RECREATIONAL RIVERS 6105.0930

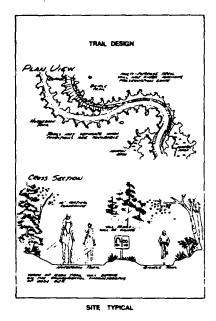
9.16	Anoka County Total	
469.66	East Total	
51.45 121.48	Stearns County Total Wright County Total	
149.96	Hennepin County Total	
322.89	West Total	
792.55	Grand Total	,

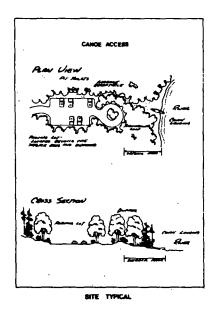
Statutory Authority: MS s 104.35

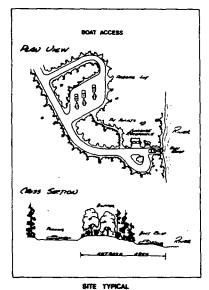
6105.0940 WILD, SCENIC, AND RECREATIONAL RIVERS 6105.0940 SITES TYPICAL.

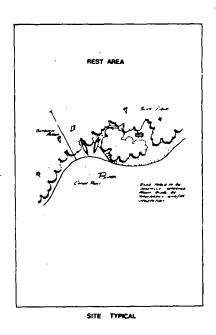












Statutory Authority: MS s 104.35

6105.0950 WILD, SCENIC, AND RECREATIONAL RIVERS 5330

6105.0950 LAND MANAGEMENT MAPS.

Subpart 1. Plate 1. .



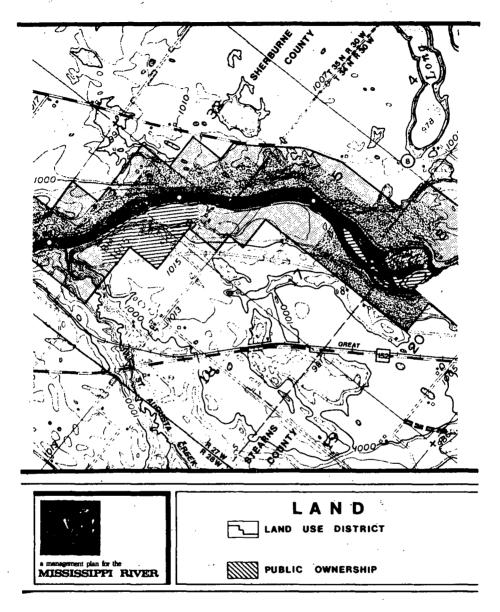


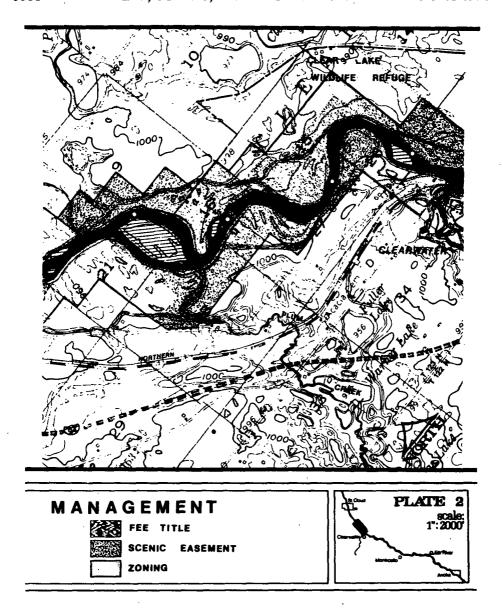




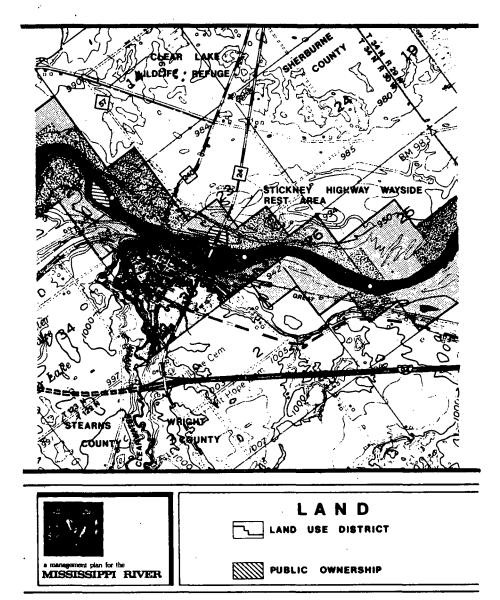
6105.0950 WILD, SCENIC, AND RECREATIONAL RIVERS

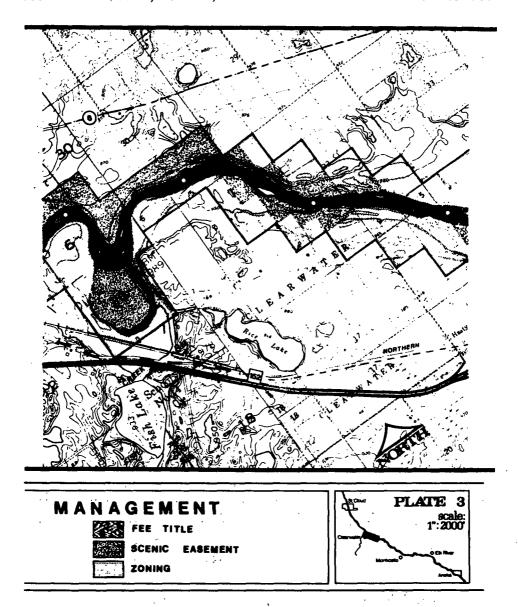
Subp. 2. Plate 2.



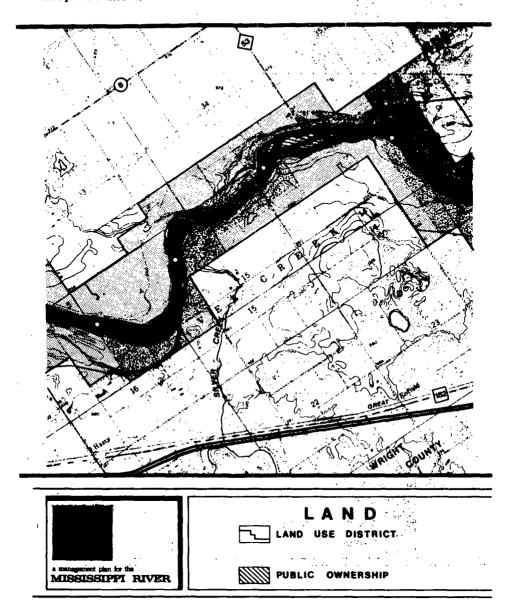


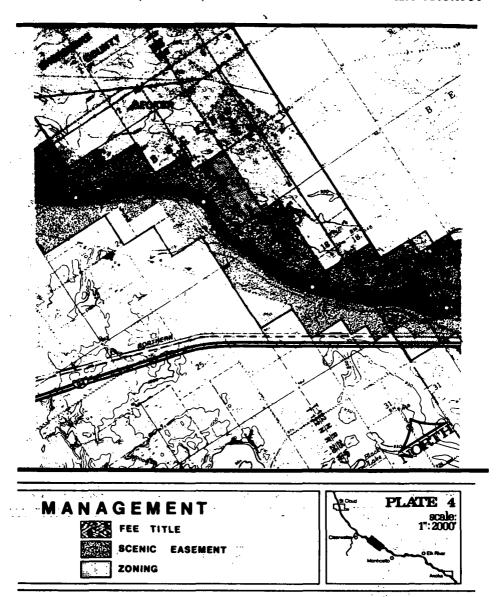
Subp. 3. Plate 3.



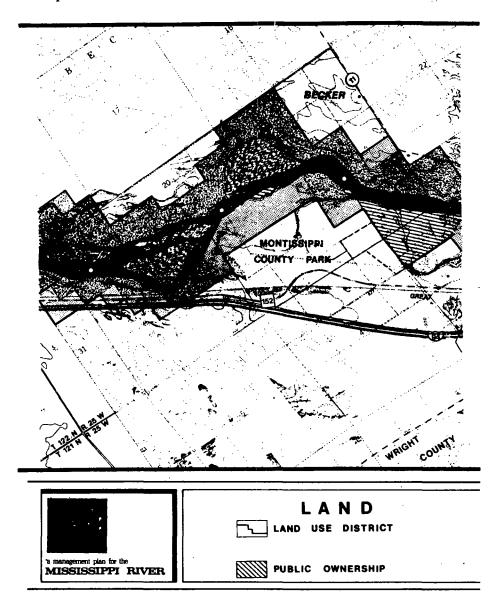


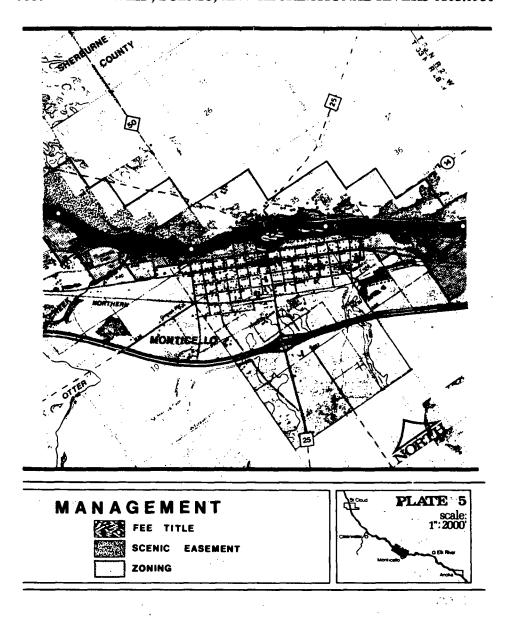
Subp. 4. Plate 4.



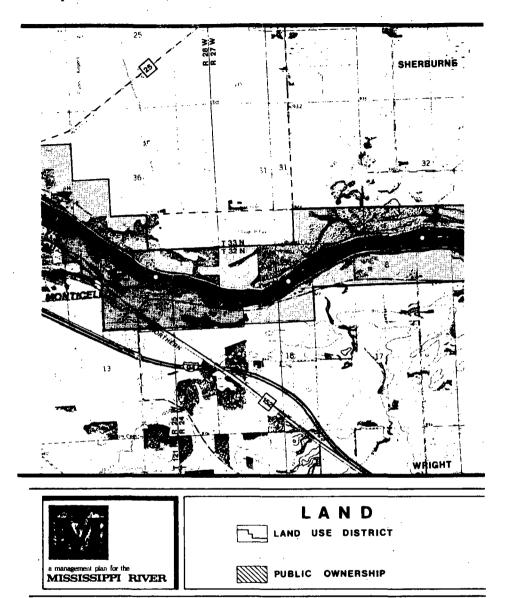


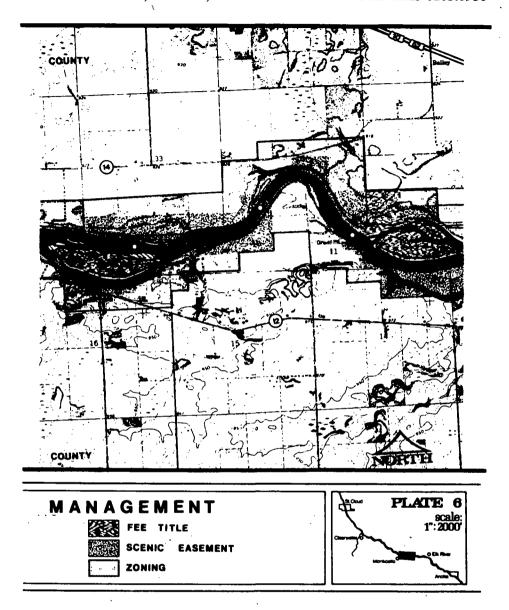
Subp. 5. Plate 5.





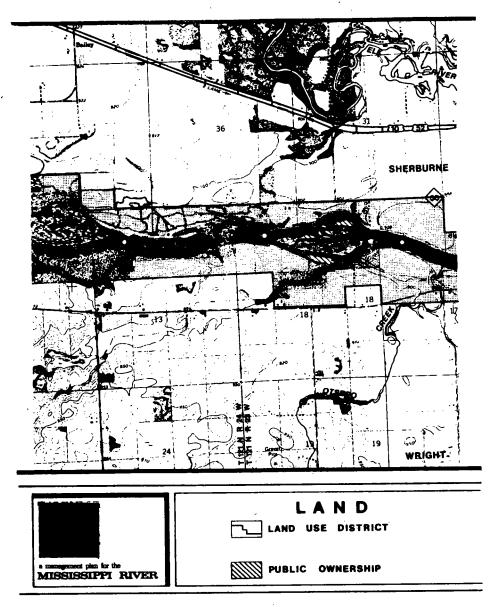
Subp. 6. Plate 6.

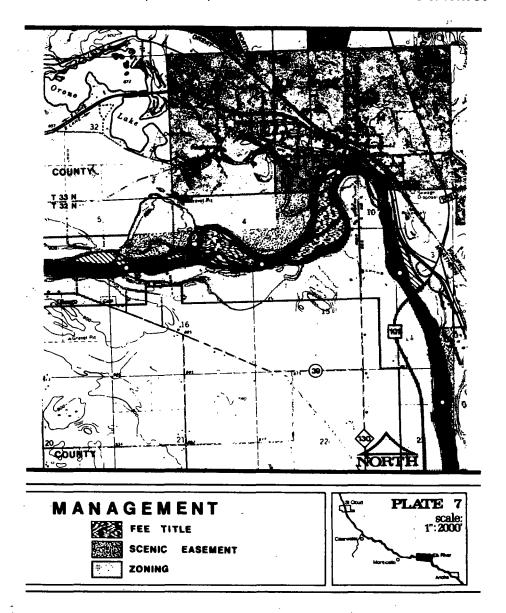




6105.0950 WILD, SCENIC, AND RECREATIONAL RIVERS

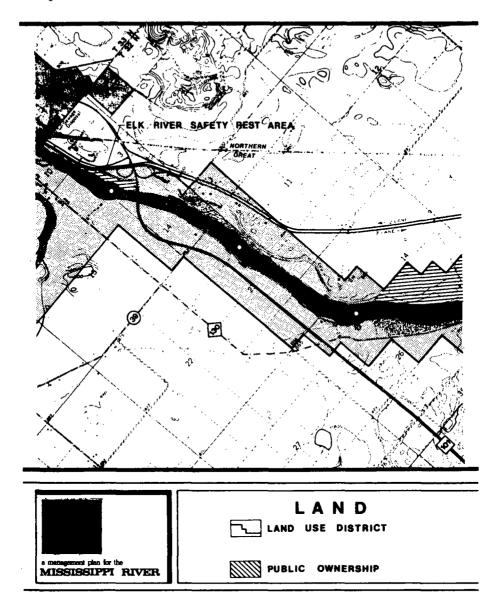
Subp. 7. Plate 7.

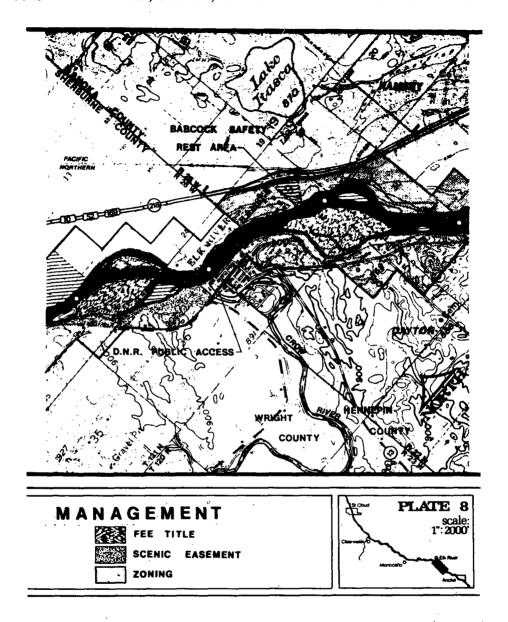




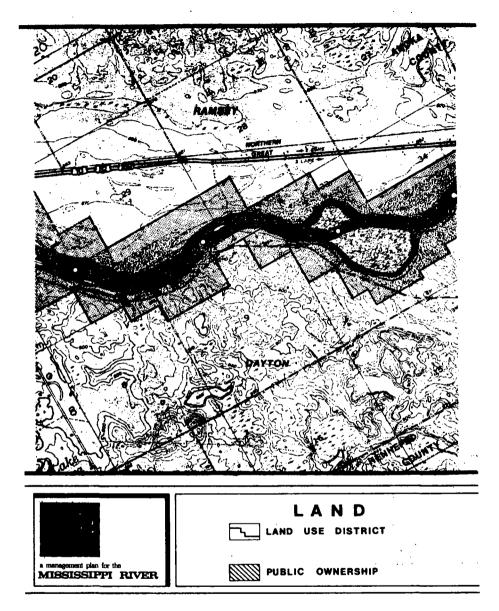
6105.0950 WILD, SCENIC, AND RECREATIONAL RIVERS

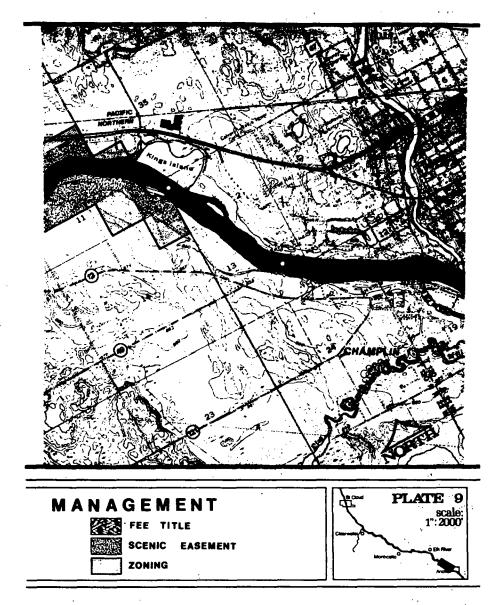
Subp. 8. Plate 8.





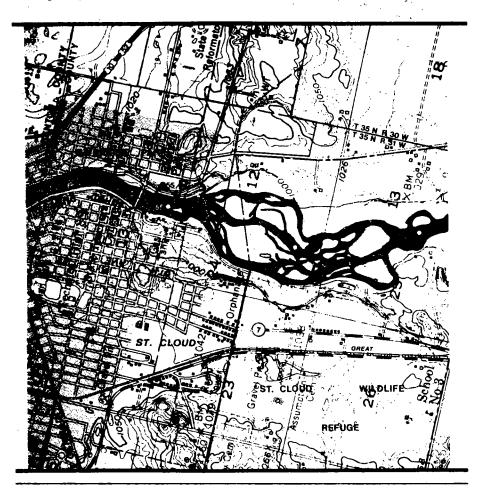
Subp. 9. Plate 9.





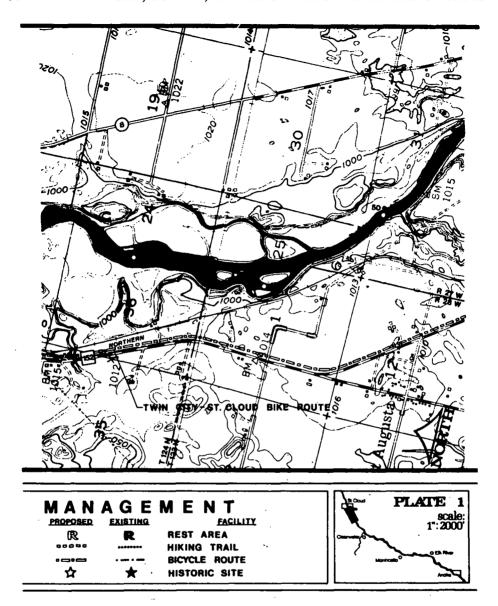
Statutory Authority: MS s 104.35

6105.0960 RECREATION MANAGEMENT MAPS. Subpart 1. Plate 1.



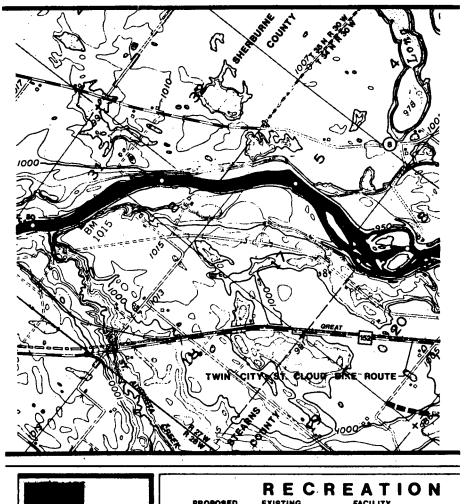


	REC	REATION
PROPOSED	EXISTING	. FACILITY
P	P	PORTAGE
Æ	A	ACCESS
C	C	CANOE CAMPSITE
0+0	H	HIKING CAMPSITE



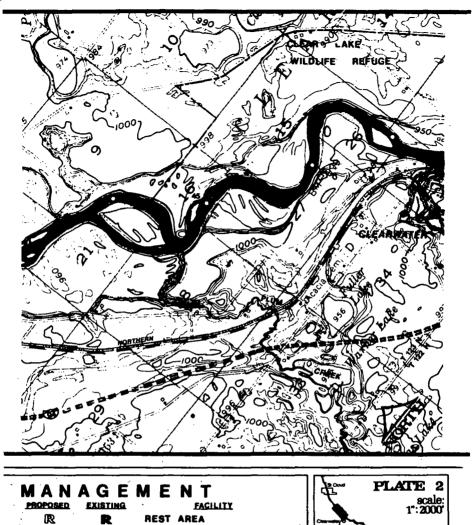
6105.0960 WILD, SCENIC, AND RECREATIONAL RIVERS

Subp. 2. Plate 2.





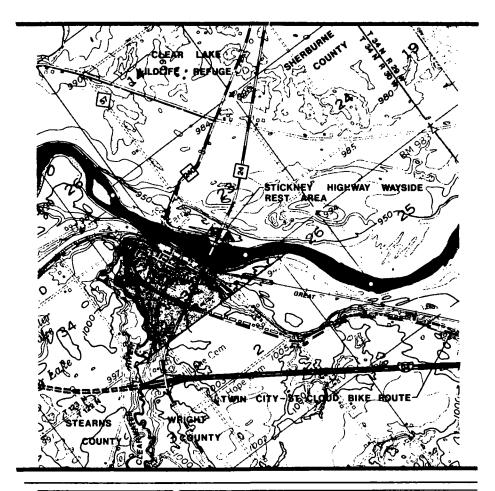
RECREATION		
PROPOSED	EXISTING	FACILITY
P	P	PORTAGE
A	A	ACCESS
C	C	CANOE CAMPSITE
0+0	H	HIKING CAMPSITE






6105.0960 WILD, SCENIC, AND RECREATIONAL RIVERS

Subp. 3. Plate 3.



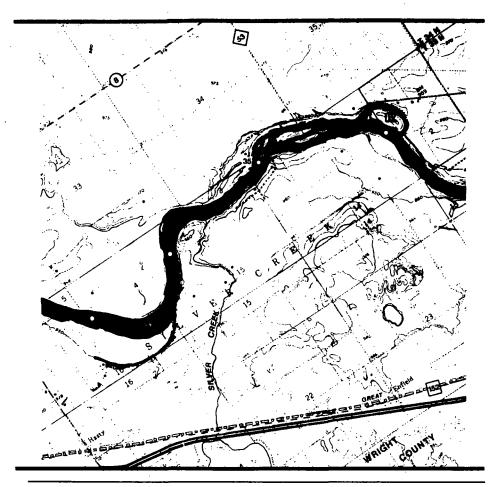


PROPOSED EXISTING FACILITY P PORTAGE A ACCESS C CANOE CAMPSITE H HIKING CAMPSITE		REC	REATION
A ACCESS C CANOE CAMPSITE		EXISTING	FACILITY
C CANOE CAMPSITE	<u>u</u>	=	PORTAGE
on the same of the	A	A	ACCESS
H HIKING CAMPSITE	C	_	CANOE CAMPSITE
	0+0	Н	HIKING CAMPSITE



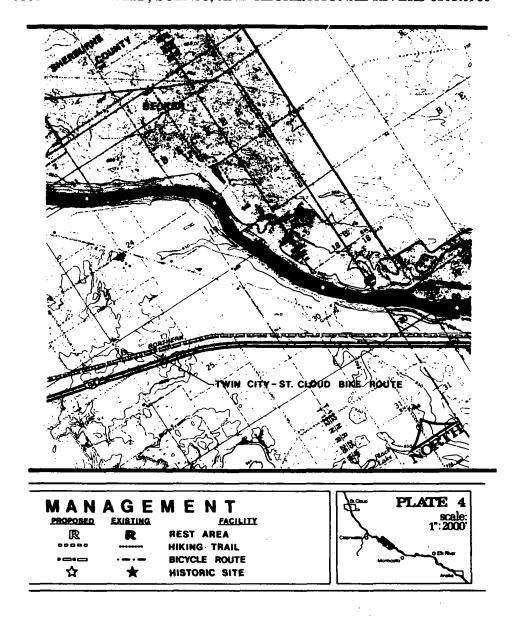
HISTORIC SITE

Subp. 4. Plate 4.







PROPOSED P A C H	P PORTAGE A ACCESS C CANOE CA HIKING CA	LITY
	·	



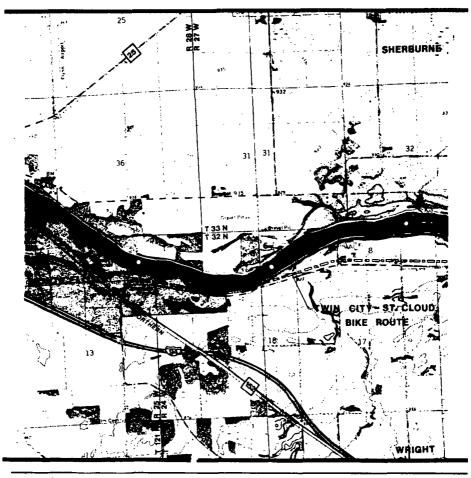
Subp. 5. Plate 5.

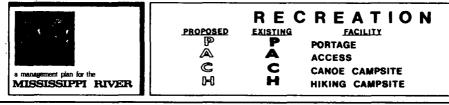





6105.0960 WILD, SCENIC, AND RECREATIONAL RIVERS

Subp. 6. Plate 6.

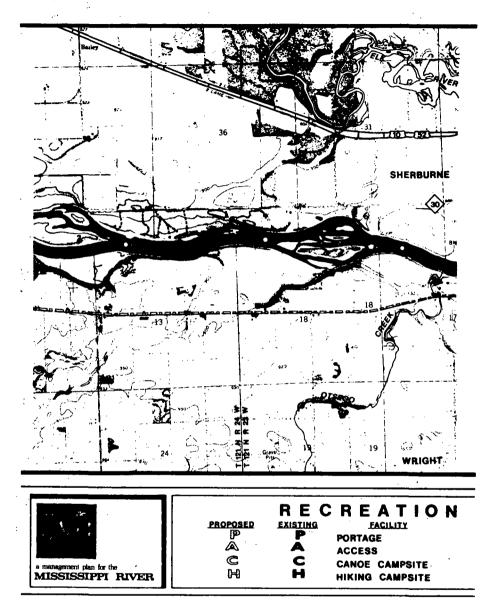


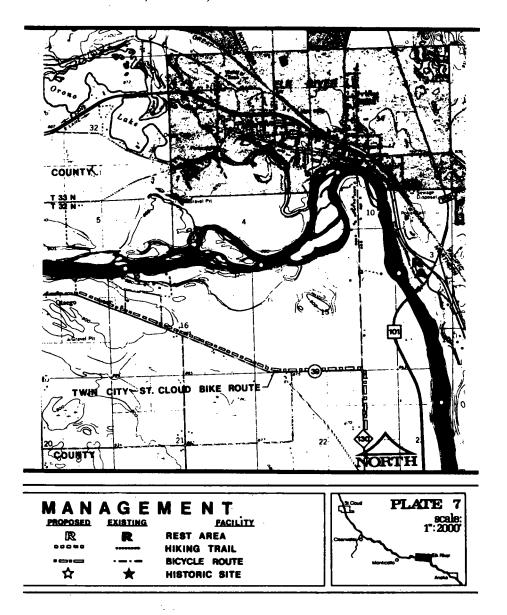




6105.0960 WILD, SCENIC, AND RECREATIONAL RIVERS


Subp. 7. Plate 7.





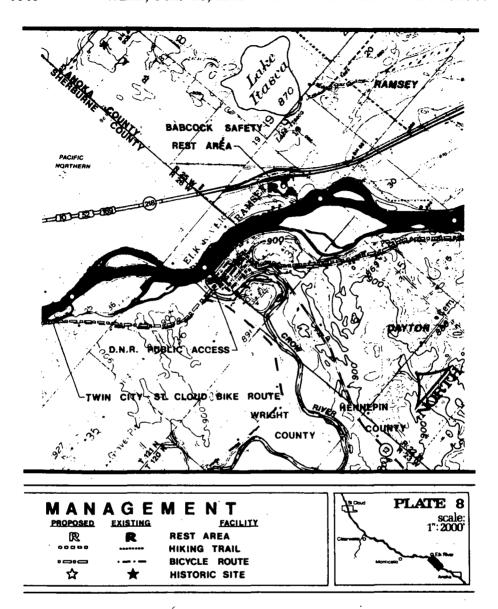
6105.0960 WILD, SCENIC, AND RECREATIONAL RIVERS

Subp. 8. Plate 8.

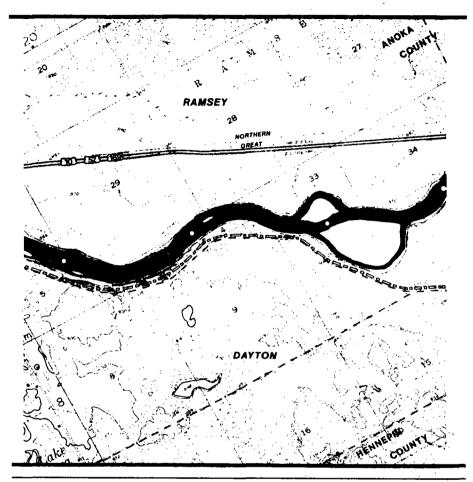


!				
		7		
a mer	lageme n	t palaun fo	rthe IRIV	

	REC	REATION
PROPOSED	EXISTING	FACILITY
₽	P	PORTAGE
A	A	ACCE\$8
C	C	CANOE CAMPSITE
0+0	H	HIKING CAMPSITE

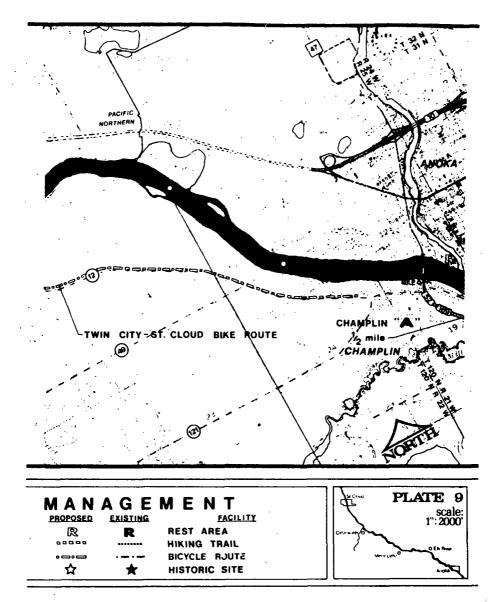


Subp. 9. Plate 9.





	REC	REATION
PROPOSED	EXISTING	FACILITY
. 🙈	Ä	PORTAGE
i @	Ĉ.	ACCESS
H	H	CANOE CAMPSITE
U-N		HIKING CAMPSITE



Statutory Authority: MS s 104.35

6105.1000 WILD, SCENIC, AND RECREATIONAL RIVERS

NORTH FORK OF CROW RIVER IN MEEKER COUNTY

6105.1000 DESIGNATION OF RIVER.

That portion of the north fork of the Crow River from the spillway at the southern end of Lake Koronis to the Meeker-Wright County line, located entirely within Meeker County, is designated a component of the Minnesota wild and scenic rivers system.

Statutory Authority: MS s 104.35

6105.1010 STATUTORY AUTHORITY.

This designation is made by the commissioner of the Department of Natural Resources pursuant to the authority of the Minnesota Wild and Scenic Rivers Act, Minnesota Statutes 1974, sections 104.31 to 104.40.

Statutory Authority: MS s 104.35

6105.1020 SCOPE.

The designation and parts 6105.1000 to 6105.1130 apply to the river and the adjacent lands indicated in the property descriptions for the land use district.

Statutory Authority: MS s 104.35

6105.1030 CLASSIFICATION: RECREATIONAL RIVER.

That portion of the north fork of the Crow River in Meeker County from the spillway at the southern end of Lake Koronis to the Meeker-Wright County line, is classified as recreational, in accordance with provisions of Minnesota Statutes, section 104.33, subdivision 2, and part 6105.0060.

Statutory Authority: MS s 104.35

6105.1040 LAND USE MANAGEMENT.

- Subpart 1. Adoption of land use district. The commissioner of the Department of Natural Resources hereby adopts the recreational river land use districts as identified in the land use district property descriptions. The land use district was derived in accordance with part 6105.0070, subpart 2, item B.
- A. The regulations contained in parts 6105.0010 to 6105.0250 and this management plan shall be applicable to all lands which are unincorporated at the time of designation within the recreational river land use district.
- B. The land use regulations contained in parts 6120.2600 to 6120.3900 and this management plan shall be applied to all incorporated lands, and shall be administered in conformity with the provisions of parts 6105.0220 to 6105.0250, as applicable.
- C. All existing local ordinances and regulations, as adopted in accordance with parts 6120.0200 to 6120.2100, which are more protective than those in parts 6105.0010 to 6105.0250 shall continue to apply within the entire land use district, as applicable.
- Subp. 2. **Building height.** The maximum building height restriction contained in part 6105.0110, subpart 3, item D shall not apply to buildings used primarily for agricultural purposes.
- Subp. 3. Grading and filling. The grading and filling provisions shall be enforced by local ordinance, which shall require a grading and filling permit. Filling or drainage of federally determined type III-V wetlands (in accordance with U.S. Department of Interior circular No. 39) shall not be allowed within the land use district. A map showing the location and classification of these wetlands shall be provided to the local authority by the commissioner of the Department of Natural Resources.
- Subp. 4. Clear cutting of vegetation. Clear cutting of vegetation, in accordance with part 6105.0150, shall not be allowed within 200 feet of the normal high water mark, in order to correspond with the existing structural setback.

Statutory Authority: MS s 104.35

WILD, SCENIC, AND RECREATIONAL RIVERS 6105.1060

6105.1050 LAND ACQUISITION.

- Subpart 1. Scenic areas. The commissioner of the Department of Natural Resources hereby adopts the scenic areas, as identified in the scenic areas property descriptions, as priority areas for land or land interest acquisition.
- A. All lands shown as scenic areas are recommended for scenic easement acquisition. However, in those areas where recreational sites are needed, fee title to the lands may be acquired, when possible.
- B. Because acquisition of land, or interests in land, is from willing sellers, at the appraised value, some lands shown as scenic areas and not needed for recreational sites may be purchased in fee title. Purchase of fee title to lands would be based on an agreement between the state of Minnesota and the landowner(s).
- C. Other forms of acquisition, such as use easements or leases, may be used to acquire land interests in the scenic areas if considered feasible or necessary by the commissioner of the Department of Natural Resources.
- Subp. 2. Purchase of lands. Lands, or interests in land, other than those identified as scenic areas, may be purchased in order to further the policies established in the Wild and Scenic Rivers Act and the management plan.
- Subp. 3. Funds. The lands or interests in land recommended to be acquired in this plan will be acquired where funds are available for such purchases from willing sellers, as provided for in Minnesota Statutes, section 104.37.
- Subp. 4. Land exchanges. Land exchange will be expedited, wherever feasible, in order to acquire lands within the land use district boundaries. These exchanges will be expedited in the manner described by state law. However, land exchanges will not be recommended if such exchanges would adversely affect other Department of Natural Resources management programs.

Statutory Authority: MS s 104.35

6105.1060 RECREATION MANAGEMENT.

- Subpart 1. Policy. As provided for in this management plan, the recreation management policy is to provide for the orderly use of public lands and waters within the recreational river land use district. The development of selected land and river-oriented recreational facilities and the maintenance to these could help protect the rights of private landowners, ensure quietude, prohibit trespassing, and maintain the essential quality of wild and scenic river land use districts as provided in part 6105.0210.
- Subp. 2. Design specifications. As provided for in part 6105.0100, subpart 3 and the management plan, development of public or private recreational facilities within the recreational river land use district shall conform to the design specification guidelines shown in this plan.
- Subp. 3. Camping. No public river-oriented camping facilities will be provided in close proximity to private recreational developments which are designed to meet this need.
- Subp. 4. Regulation of use. The recreational use of the north fork of the Crow recreational river and adjacent state lands will be regulated where necessary to ensure that the use does not adversely affect the values for which the river qualified for designation.
- Subp. 5. Management maps. The commissioner of the Department of Natural Resources adopts the recreation management maps for the protection, recreational use, and management of public lands or interests in land, for the north fork of the Crow recreational river and its adjacent lands within the recreational river land use district. The locations, types, and number of sites shown on the recreation management map are recommendations.
- Subp. 6. Funds. The Division of Parks and Recreation shall allocate funds for maintenance of the Department of Natural Resources' recreational facilities

6105.1060 WILD, SCENIC, AND RECREATIONAL RIVERS

within the north fork of the Crow recreational river area from the department's river development and maintenance account.

- Subp. 7. Division of responsibilities. The DNR's Division of Enforcement shall enter into discussions with the local units of government concerning delineation of responsibilities for enforcement of applicable wild, scenic, and recreational river regulations.
- Subp. 8. Snowmobile trails. Additional public snowmobile trails may be established within the land use district, when developed in cooperation with the Department of Natural Resources.
- Subp. 9. New recreational facilities. Development of any new recreational facilities (other than those shown on the recreation management map) by the DNR shall be done only if assurances can be made that these facilities, and any increased use caused by them, will not adversely affect the quality of the river. Local authorities shall be consulted prior to future development of recreational facilities by the DNR.

Statutory Authority: MS s 104.35

6105.1070 ADMINISTRATION OF MANAGEMENT PLAN.

Subpart 1. Meeker County. Meeker County shall enact or amend such ordinances and maps as necessary to:

- A. establish the recreational river land use district identified in the land use district property descriptions as given in this management plan; and
- B. conform to the provisions of parts 6105.0010 to 6105.0250 and this management plan, as applicable.
- Subp. 2. Kingston. The municipality of Kingston shall enact or amend such ordinances and maps as necessary to:
- A. establish the recreational river land use district as delineated for its jurisdiction in the land use district property descriptions; and
- B. conform to the provisions of parts 6120.2600 to 6120.3900 within the land use district, and administer these provisions according to parts 6105.0210 to 6105.0250, as applicable.
- Subp. 3. More protective restrictions. Meeker County, or its subdivisions, shall retain any existing regulations (adopted in accordance with parts 6120.0200 to 6120.2100) which are more protective than parts 6105.0010 to 6105.0250, and may adopt other more protective regulations as they deem appropriate.
- Subp. 4. Departmental assistance. The Department of Natural Resources shall assist the local units of government in the implementation of parts 6105.0010 to 6105.0250 and this management plan, in accordance with the provisions of Minnesota Statutes 1974, section 104.36, subdivision 2. The Department of Natural Resources shall delineate the land use district boundaries on the appropriate zoning maps, for the affected local units of government.

Statutory Authority: MS s 104.35

6105.1080 RECOMMENDATIONS FOR COOPERATION WITH GOVERNMENTAL UNITS.

Recommendations:

- A. It is recommended that Meeker County work with the board of supervisors of the Soil and Water Conservation District in setting criteria for the use of soil conservation service technical assistance for evaluating grading and filling permit requests relating to part 6105.0160, grading and filling provisions.
- B. It is recommended that the Meeker County highway department and the Minnesota Department of Transportation cooperate with the Minnesota Department of Natural Resources by placing no parking signs along any bridge crossing rights-of-way that are determined to be inadequate or dangerous as river access points.

WILD, SCENIC, AND RECREATIONAL RIVERS 6105.1090

- C. It is recommended that the Meeker County park board complete development of lands it owns along the management area. DNR assistance will be provided for development, where appropriate.
- D. It is recommended that the State Planning Agency, Office of Local and Urban Affairs, give priority to any local funding to requests for fee title acquisition of land for recreational sites within the management area consistent with the goals of the State Comprehensive Outdoor Recreation Plan (SCORP).
- E. No Department of Natural Resources corridor trails are proposed in this management plan for the Crow River area. Local residents and landowners may desire specific trails. If so, it is recommended that such trails be developed through DNR's trail assistance programs, which make funds for trail development and maintenance available to local units of government, and private clubs and organizations.
- F. To ensure that the historical heritage of the Crow River will be protected for the enjoyment of present and future generations, it is recommended that the Minnesota Historical Society consider the feasibility of conducting a study of historical and archaeological sites within the management area.
- G. It is recommended that any recreational facilities, other than those shown on the recreation management map, be developed by local units of government, to ensure that maximum local input is obtained.

Statutory Authority: MS s 104.35

6105.1090 LAND USE DISTRICT ACREAGE PER RIVER MILE.

River Mile	35	Acreage
126-125		302.67
125-124		193.00
124-123		306.00
123-122		314.00
122-121		310.89
121-120		275.93
120-119	*	245.00
119-118	•	285.00
118-117	•	320.00
117-116	•	316.00
116-115	•	244.00
115-114	· · ·	307.00
114-113		313.00
113-112		298.00
112-111		263.98
111-110		262.51
110-109	1	312.00
109-108	•	315.00
108-107		215.00
107-106		295.00
106-105	••	273.80
105-104	•	315.00
104-103		313.00
103-102		187.00
102-101		318.00
101-100		268.00
100- 99	•	320.00
99- 98	. V	318.00
98- 97		284.00
97- 96		278.00
96- 95		212.24

6105.1090 WILD, SCENIC, AND RECREATIONAL RIVERS

95-94	2 1	9.0				310.00
94- 93	•				, ·,	301.00
93-92			•			264.00
92-91						275.00
91-90						233.00
90- 89				•		212.00
89- 88					,	303.00
88- 87			•	•		285.00
87- 86						312.00
86-85.2						243.00

Total Acreage - 11,519.02

Statutory Authority: MS s 104.35

6105.1100 PROPERTY DESCRIPTIONS: LAND USE DISTRICT.

Subpart 1. Land use districts. Subparts 2 to 6 contain the land use district property descriptions for areas in which land use provisions apply, starting from Lake Koronis.

Subp. 2. T 121 N - R 32 W. The property descriptions for land use districts for T 121 N - R 32 W are as follows:

ior i	121 N - K 32 "	w are as iollows:	
Α.	Section 3	Government lot 5	16.48 East
		Government lot 4	38.88
В.	Section 10	Government lot 4	31.30
		Government lot 1	32.60
		E 1/2 of SE 1/4 of NW 1/4	20.00
		Government lot 3	41.56
		Government lot 2	39.53
		Government lot 8	35.32
		NE 1/4 of SE 1/4	40.00
		Government lot 7	40.00 East
C.	Section 11	S 1/2 of SW 1/4 of NW 1/4	20.00
		SW 1/4 of SE 1/4 of NW 1/4	10.00
		NW 1/4 of SW 1/4	40.00
	r.	SW 1/4 of SW 1/4	40.00
		W 1/2 of NE 1/4 of SW 1/4	20.00
		W 1/2 of SE 1/4 of SW 1/4	20.00
D.	Section 14	NW 1/4 of NW 1/4	40.00
		NE 1/4 of NW 1/4	40.00
	•	S 1/2 of NW 1/4 of NE 1/4	20.00
		N 1/2 of SE 1/4 of NW 1/4	20.00
		SW 1/4 of NE 1/4	40.00
		W 1/2 of SE 1/4 of NE 1/4	20.00
		NW 1/4 of SE 1/4	40.00
		NE 1/4 of SE 1/4	40.00
		SE 1/4 of SE 1/4	40.00
E.	Section 13	NW 1/4 of SW 1/4	40.00
		SW 1/4 of SW 1/4	40.00
F.	Section 23	NE 1/4 of NE 1/4	40.00
		SE 1/4 of NE 1/4	40.00
		NE 1/4 of NE 1/4 of SE 1/4	10.00
G.	Section 24	NW 1/4 of NW 1/4	40.00

WILD, SCENIC, AND RECREATIONAL RIVERS 6105.1100

		SW 1/4 of NW 1/4 SW 1/4 SE 1/4		200	40.00 160.00 160.00
	-	NE 1/4 of NE 1/4 SE 1/4 of NE 1/4	•		40.00 40.00
5	Subp. 3. T 121 N	N - R 31 W. The prope	rty descripti	ions fo	or land use districts
for T	' 121 N' - R 31 V	W are as follows: Government lot 12			
Α.	Section 19	Government lot 12	•		38.47
		Government lot 13			38.42
_			•		
В.	Section 30	Government lot 4			38.37
		Government lot 5 Government lot 12		•	38.31 38.25
		Government lot 12		· .	
		Government lot 3		1	40.00
		Government lot 6			40.00
		Government lot 11			40.00 40.00
	•	Government lot 7		,	
		Government lot 8		•	40.00
		Government lot 9			40.00
		Government lot 10	•		40.00
	•	Government lot 16		. •	40.00
	•	SW 1/4 of NE 1/4	•		40.00
		NW 1/4 of SE 1/4			40.00
	•	SW 1/4 of SE 1/4 SE 1/4 of SE 1/4	•		40.00 40.00
		SE 1/4 of SE 1/4			
		S 1/2 of NE 1/4 of SE	1/4		20.00
_	G4: 21	NTW 1/4 - CNIP 1/4:		٠.	40.00
C.	Section 31	NW 1/4 of NE 1/4 NE 1/4 of NE 1/4	•		40.00
		SE 1/4 of NE 1/4	•	``	40.00
	•				40.00
D.	Section 32	NW 1/4			160.00
D.	Section 52	NW 1/4 of NE 1/4			40.00
		SW 1/4 of NE 1/4			40.00
		5W 1/4 01 NL 1/4	•		40.00
E.	Section 29	SW 1/4 of SW 1/4			40.00
		SE 1/A of SW 1/A	فر	•	40.00
		NE 1/4 of SW 1/4		• •	40.00
		NE 1/4			160.00
		SE 1/4			160.00
				٠.	
F.	Section 28	NW 1/4			160.00
		NW 1/4 of SW 1/4	100		40.00
	•	NE 1/4 of SW 1/4			40.00
		N 1/2 of SE 1/4 of SV	V 1/4		20.00
		S 1/2 of SW 1/4 of N	E 1/4		20.00
		SE 1/4			160.00
_					
G.	Section 27	SW 1/4 of SW 1/4	.,	• •	40.00
		NW 1/4 of SW 1/4			40.00
		SE 1/4 of SW 1/4	*** * * * *		40.00
	•	W 1/2 of NE 1/4 of S	W I/4		20.00
		SW 1/4 of SE 1/4	1 / 4	, .	40.00
	•	S 1/2 of SE 1/4 of SE	1/4		20.00
H.	Section 24	N 1/2 of NW 1/4 of N	JW 174	1.0	20.00
11.	Section 34	19 1/2 ULINW 1/4 ULI	4 44 1/4		20.00

6105	5.1100 WILD,	SCENIC, AND RECREATIONAL	RIVERS	5372
		NE 1/4 of NW 1/4	40.00	
		NW 1/4 of NE 1/4		
	•		40.00	
		NE 1/4 of NE 1/4	40.00	
		SE 1/4 of NE 1/4	40.00	
I.	Section 26	S 1/2 of SW 1/4 of SW 1/4	20.00	
J.	Section 35	NW 1/4	160.00	• •
		NW 1/4 of SW 1/4	40.00	
		NE 1/4 of SW 1/4	40.00	
		SE 1/4 of SW 1/4	40.00	
		S 1/2 of SW 1/4 of NE 1/4	20.00	
		SE 1/4	160.00	•
	Subp. 4, T 120	N - R 31 W. The property description	ons for land use	districts
for 7	Γ 120 N - R 31	W are as follows:		410111010
A .		NE 1/4 of NW 1/2	34.66	
7	Scotion 2	E 1/2 of SE 1/4 of NW 1/4	20.00	
		NW 1/A of NE 1/A		
		NW 1/4 of NE 1/4 NE 1/4 of NE 1/4	34.61	
		SW 1/4 of NE 1/4		
		5W 1/4 0I NE 1/4	40.00	
	•	SE 1/4 of NE 1/4	40.00	
		NE 1/4 of SE 1/4	40.00	
	•	SE 1/4 of SE 1/4	40.00	
В.	Section 1	W 1/2 of NW 1/4 of NW 1/4	17.58	
D,	occion i	SW 1/4 of NW 1/4	40.00	
		W 1/2 of SE 1/4 of NW 1/4	20.00	
		NW 1/4 of SW 1/4	40.00	
		W 1/2 of NE 1/4 of SW 1/4	20.00	
		SW 1/4 of SW 1/4	40.00	
		W 1/2 of SE 1/4 of SW 1/4	20.00	
C.	Section 11	NE 1/4 of NE 1/4	40.00	
		E 1/2 of SE 1/4 of NE 1/4	20.00	
		E 1/2 of NE 1/4 of SE 1/4	20.00	
D.	Section 12	NW 1/4	160.00	17
٠.	50011011 12	SW 1/4	160.00	
		W 1/2 of SW 1/4 of SE 1/4	20.00	
		W I/2 di dW I/4 di dE I/4	20.00	
E.	Section 13	NW 1/4	160.00	
		SW 1/4	160.00	
		W 1/2 of NW 1/4 of NE 1/4	20.00	
		W 1/2 of SW 1/4 of NE 1/4	20.00	
		W 1/2 of SW 1/4 of NE 1/4	20.00	
	•	W 1/2 of NW 1/4 of SE 1/4	20.00	
		SE 1/4 of NW 1/4 of SE 1/4	10.00	
		S 1/2 of NE 1/4 of SE 1/4	20.00	
		SW 1/4 of SE 1/4	40.00	
		SE 1/4 of SE 1/4	40.00	
F.	Section 24	N 1/2 of NE 1/4 of NE 1/4	20.00	
	Subp. 5. T 120	N - R 30 W. The property description		districts
	T 120 N - R 30	W are as follows:		
A.	Section 18	NW 1/4 of SW 1/4	36.78	
		W 1/2 of NE 1/4 of SW 1/4	20.00	
		SW 1/4 of SW 1/4	36.83	•

5373 WILD, SCENIC, AND RECREATIONAL	RIVERS 6105.1100
-------------------------------------	-------------------------

	·		
		SE 1/4 of SW 1/4 SW 1/4 of SE 1/4 SE 1/4 of SE 1/4	40.00 40.00 40.00
В.	Section 19	NW 1/4 of NW 1/4 SW 1/4 of NW 1/4 NE 1/4 of NW 1/4 SE 1/4 of NW 1/4 NE 1/4	36.73 36.46 40.00 40.00 160.00
C.	Section 17	SW 1/4 of SW 1/4 SE 1/4 of SW 1/4 NE 1/4 of SW 1/4 S 1/2 of SE 1/4 of NW 1/4 SW 1/4 of SE 1/4 NW 1/4 of SE 1/4 SW 1/4 of NE 1/4 NW 1/4 of NE 1/4 NE 1/4 of NE 1/4	40.00 40.00 20.00 40.00 40.00 40.00 40.00 40.00
D.	Section 20	NW 1/4 NW 1/4 of NE 1/4	160.00 40.00
E.	Section 8	SE 1/4 of SE 1/4 East of CSAH #2 NE 1/4 of SE 1/4 East of CSAH #2	30.00 10.00
F.	Section 16	NW 1/4 of NW 1/4 of NW 1/4	10.00
G.	Section 9	SW 1/4 of SW 1/4 NW 1/4 of SW 1/4 NE 1/4 of SW 1/4 N 1/2 of SE 1/4 of SW 1/4 SW 1/4 of NW 1/4 SE of CSAH #2 SE 1/4 of NW 1/4 N 1/2 of SW 1/4 of SE 1/4 SE 1/4 of SE 1/4 NW 1/4 of SE 1/4 NW 1/4 of SE 1/4 SW 1/4 of NE 1/4 SE 1/4 of NE 1/4	40.00 40.00 20.00 23.00 40.00 20.00 40.00 40.00 40.00 40.00
H.	Section 15	NW 1/4 NE 1/4	160.00 160.00
I.	Section 10	SW 1/4 NW 1/4 of SE 1/4 SW 1/4 of SE 1/4 SE 1/4 of SE 1/4	160.00 40.00 40.00 40.00
J.	Section 14	NW 1/4 of NW 1/4 NE 1/4 of NW 1/4 N 1/2 of SW 1/4 of NW 1/4 SW 1/4 of SW 1/4 of NW 1/4 NW 1/4 of NE 1/4	40.00 40.00 20.00 10.00 40.00

6105.1100 WILD, SCENIC, AND RECREATIONAL RIVERS

		NE 1/4 of NE 1/4	40.00
		N 1/2 of SE 1/4 of NE 1/4	20.00
K.	Section 11	SW 1/4 of SW 1/4	40.00
		SE 1/4 of SW 1/4	40.00
		NE 1/4 of SW 1/4	40.00
		SW 1/4 of SE 1/4	40.00
		NW 1/4 of SE 1/4	40.00
		SE 1/4 of SE 1/4	40.00
		S 1/2 of NE 1/4 of SE 1/4	20.00
		•	
L.	Section 13	NW 1/4	160.00
		N 1/2 of NE 1/4 of SW 1/4	20.00
		NW 1/4 of SE 1/4	40.00
		NE 1/4 of SE 1/4	40.00
		SW 1/4 of NE 1/4	40.00
		SE 1/4 of NE 1/4	40.00
		S 1/2 of NW 1/4 of NE 1/4	20.00
5	Subp. 6. T 120 N	I - R 29 W. The property descriptions for	or land use districts
for T	120 N - R 29 V	W are as follows:	
Α.	Section 18	S 1/2 of SW 1/4 of NW 1/4	20.09
		NW 1/4 of SW 1/4	40.11
		SW 1/4 of SW 1/4	40.04
		NE 1/4 of SW 1/4	40.00
		SE 1/4 of SW 1/4	40.00
		S 1/2 of SW 1/4 of SE 1/4	20.00
		NW 1/4 of SW 1/4 of SE 1/4	10.00
		S 1/2 of SE 1/4 of SE 1/4	20.00
_	G () 10	NID 1/4 CNDV 1/4	40.00
В.	Section 19	NE 1/4 of NW 1/4	40.00
		NE 1/4	160.00
C.	Section 17	S 1/2 of SW 1/4 of SW 1/4	20.00
C.	Section 17		20.00
		S 1/2 of SW 1/4 of SE 1/4	20.00
		S 1/2 of SE 1/4 of SE 1/4	20.00
		5 1/2 01 5D 1/ 1 01 5D 1/ 1	20.00
D.	Section 20	NW 1/4	160.00
		NE 1/4	160.00
E.	Section 21	NW 1/4	160.00
		NE 1/4	160.00
		•	
F.	Section 16	S 1/2 of SW 1/4 of SW 1/4	20.00
		S 1/2 of SE 1/4 of SW 1/4	20.00
		S 1/2 of SW 1/4 of SE 1/4	20.00
		S 1/2 of SE 1/4 of SE 1/4	20.00
~	0 4 45	CVV 1/4 : 1: 200 C	
G.	Section 15	SW 1/4 within 300 feet of	17.00
		River Bank Only	17.00
		S 1/2 of SW 1/4 of SE 1/4	20.00
		S 1/2 of SE 1/4 of SE 1/4	20.00
U	Section 22	NW 1/4 within 200 fact of	
H.	Section 22	NW 1/4 within 300 feet of	22.00
		River Bank Only NE 1/4	23.00 160.00
		112 1/7	100.00

5375

WILD, SCENIC, AND RECREATIONAL RIVERS 6105.1110

I.	Section 23	NW 1/4 NW 1/4 of NE 1/4 SW 1/4 of NE 1/4 SW 1/4 W 1/2 of NW 1/4 of SE 1/4 W 1/2 of SW 1/4 of SE 1/4	160.00 40.00 40.00 160.00 20.00 20.00
J.	Section 26	NW 1/4 W 1/2 of NW 1/4 of NE 1/4 SW 1/4 of NE 1/4 SW 1/4 SE 1/4	160.00 20.00 40.00 160.00 160.00
K.	Section 35	NE 1/4 of NE 1/4 N 1/2 of NW 1/4 of NE 1/4	40.00 20.00
L.	Section 25	NW 1/4 of SW 1/4 SW 1/4 of SW 1/4 SE 1/4 of SW 1/4 S 1/2 of NE 1/4 of SW 1/4 SE 1/4 of SE 1/4 SW 1/4 of SE 1/4 S 1/2 of NW 1/4 of SE 1/4	40.00 40.00 40.00 20.00 40.00 40.00 20.00
M.	Section 36	NW 1/4 of NW 1/4 NE 1/4 of NW 1/4 NW 1/4 of NE 1/4 NE 1/4 of NE 1/4	40.00 40.00 40.00 40.00

Subp. 7. Total acreage. The total acreage for the land use district properties described in subparts 2 to 6 is 11,519.02 acres.

Statutory Authority: MS s 104.35

6105.1110 PROPERTY DESCRIPTIONS: SCENIC AREAS.

Subpart 1. Scenic area property descriptions. Subparts 2 to 7 contain the scenic areas property descriptions for priority areas for land or land interest acquisition from willing sellers starting from Lake Koronis.

Subp. 2. T 121 N - R 32 W. The property descriptions for scenic areas for T 121 N - R 32 W are as follows:

A.	Section 3 Government lot 4	38.88
В.	Section 10 NE 1/4 of SE 1/4 Government lot 8	 40.00 35.32
C.	Section 11 S.1/2 of SW 1/4 of NW 1/4 SW 1/4 of SE 1/4 of NW 1/4 NW 1/4 of SW 1/4 W 1/2 of NE 1/4 of SW 1/4	 20.00 10.00 40.00 20.00
D.	Section 14 SE 1/4 of NE 1/4 of NW 1/4	10.00
E.	Section 24 W 1/2 of SW 1/4 of NW 1/4	20.00

610	6105.1110 WILD, SCENIC, AND RECREATIONAL RIVERS 5376				
	S 1/2 of NE 1/4 of SW 1/4	20.00			
	SE 1/4 of SW 1/4 North of River only	10.00			
	S 1/2 of NE 1/4 of SE 1/4	20.00			
	N 1/2 of SE 1/4 of SE 1/4	20.00			
			- · · · · ·		
T 12	Subp. 3. T 121 N - R 31 W. The property descriptions for 21 N - R 31 W are as follows: Section 27	scenic area	as for		
	SW 1/4 of SW 1/4	40.00			
В					
	S 1/2 of NW 1/4 of NW 1/4 North of River	16.00			
	N 1/2 of SW 1/4 of NW 1/4 North of River	5.00			
	N 1/2 of SE 1/4 of SE 1/4	20.00			
	SE 1/4 of SE 1/4 of SE 1/4	10.00			
C.	Section 29				
•	S 1/2 of NE 1/4 of NE 1/4 North of River	15.00			
D.		10.00			
	Government lot 4-SE 1/4	10.00			
	Government lot 5-NE 1/4	10.00			
	Government lot 3-SW 1/4	10.00			
	Government lot 6	40.00			
	Government lot 11-N 1/2	20.00			
	Government lot 7-S 1/2	20.00			
	Government lot 10-N 1/2	20.00			
	Government lot 8-S 1/2	20.00			
	Government lot 9-N 1/2	20.00			
	Government lot 9-SE 1/4	10.00			
	Government lot 16-NE 1/4	10.00			
	SW 1/4 of SW 1/4 of NE 1/4	10.00			
	W 1/2 of NW 1/4 of SE 1/4	20.00			
	N 1/2 of SW 1/4 of SE 1/4	20.00			
•	SE 1/4 of SW 1/4 of SE 1/4 North of CSAH #30	4.00			
E.	Section 31				
	NE 1/4 of NE 1/4 South of River and NE	10.00			
	of CSAH #30	18.00			
F.	Section 34				
	NE 1/4 of NW 1/4	40.00			
	N 1/2 of NW 1/4 of NE 1/4	20.00			
	SW 1/4 of NW 1/4 of NE 1/4	10.00			
	N 1/2 of NE 1/4 of NE 1/4	20.00			
G.	· · · · · · · · · · · · · · · · · · ·				
	SE 1/4 of NE 1/4 of SW 1/4 NE of River	5.00			
	S 1/2 of NW 1/4 of SE 1/4 NE of River	18.00			
	SW 1/4 of SE 1/4 NE of River	16.00			
	W 1/2 of SE 1/4 of SE 1/4 East of River	18.00			
	Subp. 4. T 120 N - R 31 W. The property descriptions for	scenic area	as for		
T 12	20 N - R 31 W are as follows:				
Α.	Section 1				
	SW 1/4 of SW 1/4 of NW 1/4 of River	7.00			
	W 1/2 of W 1/2 of SW 1/4 East of River	18.00			
_					

Section 2

B.

5377	WILD, SCENIC, AND RECREATIONAL R	IVERS 6105.1110
	NW 1/4 of NE 1/4 NE of River SW 1/4 of NE 1/4 of NE 1/4 SE 1/4 of NE 1/4 NE of River	20.00 10.00 15.00
C.	Section 12 NW 1/4 of NW 1/4 East of River SW 1/4 of NW 1/4 East of River W 1/2 of SE 1/4 of NW 1/4 W 1/2 of NE 1/4 of SW 1/4 East of River NW 1/4 of SW 1/4 East of River SE 1/4 of SW 1/4 East of River SW 1/4 of SW 1/4 East of River	27.00 16.00 20.00 19.00 9.00 38.00 4.00
D. S	Section 13 NE 1/4 of NW 1/4 East of River SE 1/4 of NW 1/4 East of River SW 1/4 NE of River Subp. 5. T 120 N - R 30 W. The property descriptions for N - R 30 W are as follows:	35.00 30.00 42.00 or scenic areas for
A.	Section 8 SE 1/4 of SE 1/4 East of CSAH #2	30.00
В.	Section 9 NE 1/4 of SE 1/4	40.00
C.	Section 10 NW 1/4 of SW 1/4 E 1/2 of SW 1/4 of SW 1/4 SE 1/4 of SW 1/4 S 1/2 of NE 1/4 of SW 1/4	40.00 20.00 40.00 20.00
D.	Section 11 S 1/2 of NE 1/4 of SW 1/4 North of River N 1/2 of SE 1/4 of SW 1/4 West of River SW 1/4 of NW 1/4 of SE 1/4 North of River W 1/2 of SW 1/4 of SE 1/4 North of River	17.00 10.00 8.00 2.00
E.	Section 13 E 1/2 of W 1/2 of NW 1/4 W 1/2 of E 1/2 of NW 1/4	40.00 40.00
F.	Section 14 NW 1/4 of NW 1/4	40.00

		•
G.	Section 15	• •
	NE 1/4 of NW 1/4	40.00
	E 1/2 of NW 1/4 of NW 1/4	20.00
		•
H.	Section 17	
		20.00
	S 1/2 of SW 1/4 of SW 1/4	20.00
	SE 1/4 of SW 1/4	40.00
	W 1/2 of SW 1/4 of SE 1/4	20.00
	NE 1/4 of SW 1/4 South of County Road	38.00
	SW 1/4 of NW 1/4 of SE 1/4	10.00
	N 1/2 of NW 1/4 of SE 1/4 Except	•

6105	.1110 WILD, SCENIC, AND RECREATIONAL RIVER	S -5378
	SE 1/4 of NW 1/4 SE of County Road SW 1/4 of NE 1/4 SE of County Road and	16.00 4.00
	except Forest City Park	28.00
	NW 1/4 of NE 1/4 East of CSAH #2	7.00
	NE 1/4 of NE 1/4 West of River	9.00
I.	Section 18 S 1/2 of S 1/2 of SE 1/4	40.00
J.	Section 19 N 1/2 of NE 1/4	80.00
K.	Section 20	
	N 1/2 of NW 1/4	80.00
	W 1/2 of NW 1/4 of NE 1/4	20.00
T 12	Subp. 6. T 120 N - R 29 W. The property descriptions fo 0 N - R 29 W are as follows:	r scenic areas for
A.	Section 15 SW 1/4 of SE 1/4 South of CSAH #27	9.00
B.	Section 18 SE 1/4 of SW 1/4	40:00
	3E 1/4 01 3W 1/4	40.00
C.	Section 19	•
	NW 1/4 of NE 1/4 North of River	18.00
	NE 1/4 of NW 1/4 North of River	4.00
D.	Section 20	
D.	NE 1/4 of NW 1/4 North of River	27.00
	NW 1/4 of NE 1/4 North of River	26.00
	N 1/2 of NE 1/4 of NE 1/4	20.00
_		10 m
E.	Section 21	
	NW 1/4 North of River	68:00
	N 1/2 of NE 1/4 South of River	63.00
F.	Section 22	
	N 1/2 of NW 1/4 of NE 1/4	20.00
	SE 1/4 of NW 1/4 of NE 1/4	10.00
	NE 1/4 of NE 1/4 South of River	4.00
G.	Section 23	
О.	NE 1/4 of NW 1/4 South of CSAH #27	14.00
	SE 1/4 of NW 1/4	40.00
	NE 1/4 of SW 1/4	40.00
	SE 1/4 of SW 1/4	40.00
TT	Section 25	·
H.	Section 25 SW 1/4 of SW 1/4 South of River	17.00
	SE 1/4 of SW 1/4	-40.00 -40.00
	SW 1/4 of SE 1/4	40.00
	W 1/2 of SE 1/4 of SE 1/4	20.00
	0.11.06	
I.	Section 26 NE 1/4 of NW 1/4	40.00
	SE 1/4 of NW 1/4	40.00
		-

Copyright © 1989 by the Revisor of Statutes, State of Minnesota. All Rights Reserved.

5379 WILD, SCENIC, AND RECREATIONAL RIVERS 6105.1110

SW 1/4 of SW 1/4 of NE 1/4		:-	10.00
NE 1/4 of SW 1/4 NE of River		·	8.00
W 1/2 of NW 1/4 of SE 1/4 NE of River		•	19.00
SE 1/4 of SE 1/4 South of River	•	•.	16.00

J. Section 36

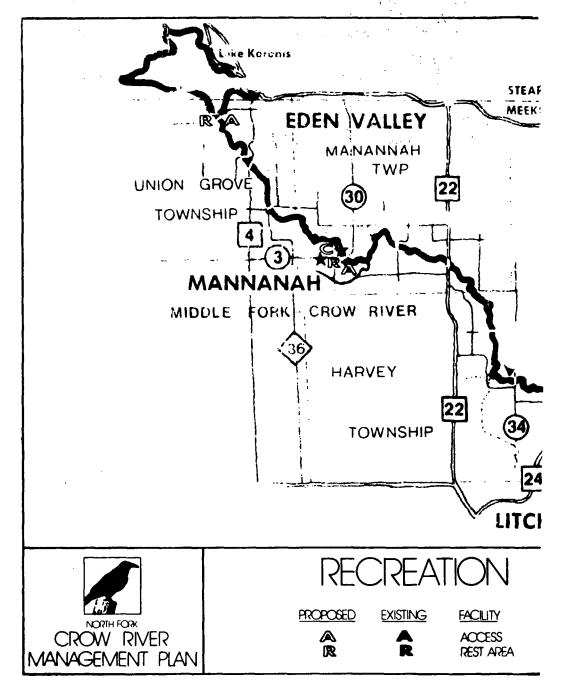
DOCTION DO	
N 1/2 of NW 1/4 of NE 1/4	20.00
NW 1/4 of NE 1/4 of NE 1/4	10.00

Subp. 7. Total acreage. The total acreage for the scenic areas described in subparts 2 to 6 is 2,671.20.

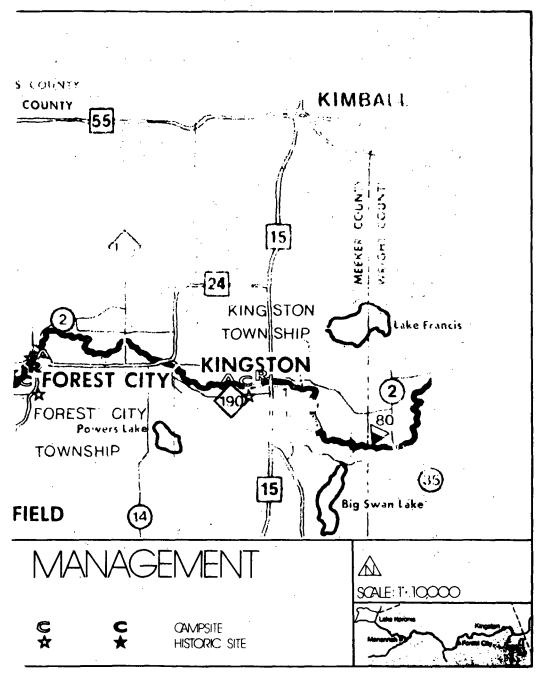
Statutory Authority: MS s 104.35

6105.1120 WILD, SCENIC, AND RECREATIONAL RIVERS

6105.1120 CROW RIVER RECREATION MANAGEMENT PLAN.



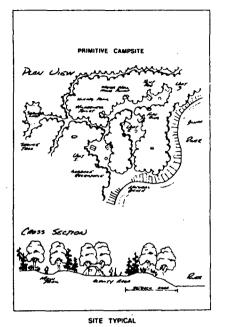
WILD, SCENIC, AND RECREATIONAL RIVERS 6105.1120

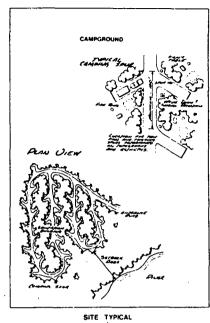


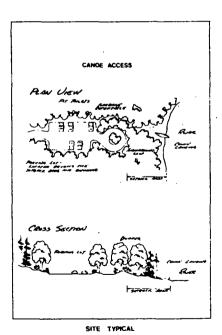
Statutory Authority: MS s 104.35

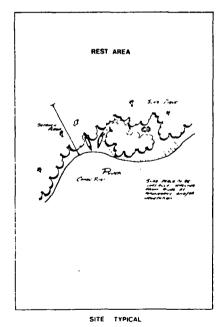
6105.1130 WILD, SCENIC, AND RECREATIONAL RIVERS

6105.1130 SITES TYPICAL.









Statutory Authority: MS s 104.35

.5383.

WILD, SCENIC, AND RECREATIONAL RIVERS 6105,1260

MANAGEMENT PLAN FOR PARTS OF THE MINNESOTA RIVER

6105.1200 DESIGNATION OF RIVER.

That portion of the Minnesota River from the Lac qui Parle dam to the Redwood County state aid highway 11 bridge near Franklin is designated a component of the Minnesota wild and scenic rivers system.

Statutory Authority: MS s 104.35

6105.1210 STATUTORY AUTHORITY.

This designation is made by the commissioner of natural resources pursuant to the authority of the Minnesota Wild and Scenic Rivers Act, Minnesota Statutes 1974, sections 104,31 to 104,40.

Statutory Authority: MS s 104.35

6105.1220 SCOPE.

The designation and parts 6105.1200 to 6105.1370 apply to the river and the adjacent lands indicated by the land use district descriptions. The land use district boundaries were delineated in accordance with part 6105.0070, subpart 2, item B.

Statutory Authority: MS s 104.35

6105.1230 SEVERABILITY.

The provisions of these rules shall be severable, and the invalidity of any paragraph, subparagraph, or subdivision thereof shall not make void any other paragraph, subparagraph, subdivision, or any other part.

Statutory Authority: MS s 104.35

6105.1240 STIPULATION.

The commissioner of the Department of Natural Resources will not request the inclusion of that portion of the Minnesota River from the Lac qui Parle dam to the Redwood County state aid highway 11 bridge near Franklin into the federal wild and scenic rivers system without the consent of the county board of commissioners of Lac qui Parle, Chippewa, Yellow Medicine, Redwood, and Renville counties

Statutory Authority: MS s 104.35

6105.1250 RIVER CLASSIFICATIONS.

River classifications:

- A. That portion of the Minnesota River and adjacent lands from the Lac qui Parle dam to the U.S. Highway 212 bridge in the corporate limits of Montevideo is classified as scenic.
- B. That portion of the Minnesota River and adjacent lands from the U.S. Highway 212 bridge in the corporate limits of Montevideo to the Great Lakes Pipeline one-quarter mile downstream of the Minnesota Falls dam is classified as recreational.
- C. That portion of the Minnesota River and adjacent lands from the Great Lakes Pipeline one-quarter mile downstream of the Minnesota Falls dam to the Redwood County state aid highway 11 bridge is classified as scenic.

These classifications are made in accordance with the provisions of Minnesota Statutes 1974, section 104.33, subdivision 2; and part 6105.0060.

Statutory Authority: MS s 104.35

6105.1260 LAND MANAGEMENT; ZONING.

Subpart 1. County ordinances. The counties of Lac qui Parle, Chippewa, Yellow Medicine, Renville, and Redwood shall each enact or amend such ordinances and maps as necessary to:

6105.1260 WILD, SCENIC, AND RECREATIONAL RIVERS

- A. establish scenic and recreational river land use districts as applicable according to part 6105.1250, to include the lands identified by the land use district descriptions; and
- B. conform to the provisions of parts 6105.0010 to 6105.0250 except for extraction of sand and gravel which shall continue to be a conditional use under the regulatory discretion of local governments.
- Subp. 2. Municipality ordinances. The municipalities of Montevideo, Granite Falls, North Redwood, and Morton shall enact or amend such ordinances and maps as necessary to:
- A. establish scenic and recreational river land use districts as applicable according to part 6105.1250 to include the lands identified by the land use district descriptions;
- B. conform to the use, dimensional, and sanitary provisions of the recreational development classification of parts 6120.3100; 6120.3300, subparts 2, 3, 5, and 6; 6120.3400; and the provisions of parts 6105.0130 to 6105.0190 and 6105.0210 to 6105.0250; and
- C. the vegetative cutting provisions of part 6105.0150 shall conform to the structural setback pattern specified in parts 6120.3100 to 6100.3800.
- Subp. 3. Transferred land. If land is annexed, incorporated, or in any other way transferred to another jurisdiction, a moratorium shall exist on all construction, grading and filling, and vegetative cutting until the newly responsible unit of government adopts zoning for that land. The zoning shall meet the provisions of this management plan which applied to the land before the transfer. This provision does not apply to work for which lawful permits were previously issued.
- Subp. 4. More protective rules. All local ordinances and regulations which are more protective than those required to be adopted by this management plan may be continued.

Statutory Authority: MS s 104.35

6105.1270 LAND ACQUISITION.

- Subpart 1. Acquisition funds. The lands or interests in land recommended to be acquired in this plan will be acquired when funds are available for such purchases from willing sellers, as provided for in Minnesota Statutes 1974, section 104.37.
- A. Fee title acquisition is recommended in those areas where recreational sites are needed. These areas are identified in the fee title descriptions.
- B. Scenic easement acquisition is recommended in those areas having outstanding scenic or natural characteristics as identified in the scenic easement descriptions.
- C. Because fee title acquisition or scenic easement acquisition is from willing sellers at the appraised market value, some lands recommended for scenic easement acquisition may be purchased in fee title. Some lands recommended for fee title acquisition may be purchased in scenic easement. This change from the recommended acquisition would be based on the mutual agreement by and between the state of Minnesota and the landowner(s).
- Subp. 2. Other forms of acquisition. Other forms of acquisition, such as use easements or leases, may be used to acquire interests in lands within the land use districts.
- Subp. 3. Land exchange. Land will be exchanged, whenever feasible, to acquire lands within the land use districts. These exchanges will be done in the manner prescribed by state law. However, land exchanges will not be recommended if such exchanges would adversely affect this or any other Department of Natural Resources management program.
 - Subp. 4. Additional lands or interests. Additional lands or interests in land

may be purchased within the land use districts from willing sellers to further the policies established in Minnesota Statutes 1974, section 104.32 and this management plan.

Subp. 5. Eminent domain authority. Land acquisition authority contained in this subpart is promulgated under Minnesota Statutes 1974, section 104.37, which does not give the commissioner of the Department of Natural Resources eminent domain authority within the river land use districts. If in the future, eminent domain authority is granted as a method of land acquisition under Minnesota Statutes, section 104.37, it shall not be utilized in the river land use districts without explicit repromulgation or amendment of this rule. This provision does not apply when the commissioner of the Department of Natural Resources is ordered by the legislature to use eminent domain authority within the river land use districts.

Statutory Authority: MS s 104.35

6105.1280 RECREATION MANAGEMENT.

- Subpart 1. Policy. Recreation management in the scenic and recreational river land use districts shall conform to the policies and provisions of part 6105.0210.
- Subp. 2. Design specifications. As provided for in part 6105.0100 and the management plan, the development of public or private recreational facilities within the scenic and recreational river land use districts shall conform to the design specification guidelines as shown on the recreational site typicals with the addition of a gate to the service trail for primitive campsites.
- Subp. 3. Camping. No Department of Natural Resources river-oriented camping facilities will be provided close to private river-oriented camping facilities which are designed to serve the same needs.
- Subp. 4. Regulated use. The recreational use of the Minnesota scenic and recreational river and adjacent public lands will be regulated where necessary to ensure that the use does not adversely affect the values which qualified the river for designation.
- Subp. 5. Snowmobiling. Snowmobiling in the land use district will be allowed: on private lands only with permission from appropriate landowners; on trails specifically designated for snowmobiling in state parks, or designated by local governments or the legislature.
- Subp. 6. Purchase of land. On areas which are not presently publicly owned, some type of land interest must be purchased before lands are available for public use.
- Subp. 7. Funds. The Division of Parks and Recreation shall allocate funds for the maintenance of Department of Natural Resources recreational facilities within the Minnesota River land use districts from the department's river development and maintenance account.
- Subp. 8. Priority areas for recreational development. Priority areas for recreational development are shown:
- A. in the fee title descriptions on land which is not presently publicly owned:
 - B. on publicly owned lands:
- (1) at the Corp of Engineers recreation site at the Lac qui Parle dam, a portage and an access;
- (2) at the Department of Natural Resources access at Montevideo, a rest area;
 - (3) at Spartan State Wildlife Management Area, an access;
 - (4) at Renville County Park No. 2, an access;
- (5) on Department of Natural Resources land near Morton, an access; and

6105.1280 WILD, SCENIC, AND RECREATIONAL RIVERS

(6) at Lower Sioux Agency Historic Site, a campsite and rest area.

Subp. 9. Distribution of responsibilities. The department's Enforcement Division shall enter into discussions with the local units of government concerning the delineation of responsibilities for the enforcement of applicable wild, scenic, and recreational river regulations. The Enforcement Division shall extend sufficient effort to meet enforcement responsibilities in the Minnesota River land use districts.

Statutory Authority: MS s 104.35

6105.1290 LAND USE DISTRICT DESCRIPTIONS AND ACREAGES.

Subpart 1. General. All acreages shown in the land use district section are from the original government survey. Because of certain apparent deficiencies in the survey, a grid system was used to ensure that no river mile exceeds 320 acres.

The following abbreviations are used in the land use descriptions in subparts 2 to 18.

- A. (C) = Chippewa County;
- B. (YM) = Yellow Medicine County;
- C. (RED) = Redwood County;
- D. (REN) = Renville County; and
- E. (LOP) = Lac qui Parle County;

Subp. 2. T 118 N - R 42 W. The land use district descriptions and acreages for T 118 N - R 42 W are as follows:

	α	24
Α.	Section	14
л.	SCCHOIL	47

Government Lot 1	(LQP) all but W 20	12.50
Government Lot 2	(LQP)	37.25
Government Lot 3	(LQP)	28.70
Government Lot 4	(LQP)	47.90
Government Lot 1	(C)	33.25
Government Lot 2	(C)	22.80
Government Lot 3	(C)	6.90
Government Lot 4	(C)	36.40
Government Lot 5	(C)	17.75
NE 1/4 of SW 1/4		40.00
SE 1/4 of NE 1/4		40.00

B. Section 25

Government Lot 1	(LQP)	38.75
Government Lot 1	(C)	1.00
E 1/2 of NW 1/4 of NE 1/4	, ,	20.00
SE 1/4 of NE 1/4	•	40.00

Subp. 3. T 118 N - R 41 W. The land use district descriptions and acreages for T 118 N - R 41 W are as follows:

Α.	Section	

SW 1/4 of SW 1/4	34.19
SE 1/4 of SW 1/4	40.00
W 1/2 of NW 1/4 of SW 1/4	20.00

B. Section 30

Government Lot 1	(C)	14.85
Government Lot 2	(C)	36.00
Government Lot 3	(C)	60.00
Government Lot 4	(C)	59.25
Government Lot 6	(LQP)	20.35
Government Lot 5	(LQP)	38.75
Government Lot 4	(LQP)	49.50

5387	WILD, SCENIC, AND	RECREATIONAL RIVERS	6105.1290
	Government Lot 3 SW 1/4 of NW 1/4 W 1/2 of NE 1/4 of NE 1/4 E 1/2 of NE 1/4 of SW 1/4	(LQP)	53.90 40.00 20.00 20.00
C.	Section 29 Government Lot 1 Government Lot 2 Government Lot 3 Government Lot 1 W 1/2 of SW 1/4 of NW 1/4 SW 1/4 of SE 1/4	(C) (C) (C) (LQP)	31.25 36.05 37.75 13.20 20.00 40.00
D.	Section 32 Government Lot 1 Government Lot 2 Government Lot 3 Government Lot 4 Government Lot 5 Government Lot 2 Government Lot 3 Government Lot 3 Government Lot 4 SE 1/4 of NE 1/4 Government Lot 1	(C)	39.45 48.00 28.80 31.00 32.00 43.35 43.50 45.75 40.00 15.00
for T	ubp. 4. T 117 N - R 41 W. The lar 117 N - R 41 W are as follows:	nd use district descriptions ar	nd acreages
A.	Section 5 Government Lot 1 Government Lot 2 Government Lot 3 Government Lot 4 Government Lot 1 Government Lot 2 Government Lot 2 Government Lot 3 Government Lot 3 Government Lot 3	(LQP) (LQP) (LQP) (LQP) (C) (C) (C) (C)	41.56 45.60 48.25 52.50 41.25 41.60 30.50 30.60
В.	Section 4 W 1/2 of NW 1/4 of NW 1/4 SW 1/4 of NW 1/4 NW 1/4 of SW 1/4 SW 1/4 of SW 1/4 SE 1/4 of SW 1/4		20.00 40.00 40.00 40.00 40.00
C.	Section 8 Government Lot 1 Government Lot 2 Government Lot 1 NW 1/4 of NE 1/4 SW 1/4 of NE 1/4	(LQP) (LQP) (C)	18.75 39.55 18.20 40.00 40.00
D.	Section 9 Government Lot 1 Government Lot 2 Government Lot 3 Government Lot 4 Government Lot 4 Government Lot 3	(C) (C) (C) (C) (LQP) (LQP)	30.30 42.25 39.99 41.05 36.80 32.25

6105.1290 WILD, SCENIC, AND RECREATIONAL RIVERS				
	Government Lot 2 Government Lot 1 NW 1/4 of SW 1/4 W 1/2 of NW 1/4 of NE 1/4 Government Lot 5 SW 1/4 of SW 1/4	(LQP) (LQP) (C)	35.75 41.60 40.00 20.00 58.10 40.00	
E.	Section 16 Government Lot 2 Government Lot 1 Government Lot 1 NE 1/4 of NW 1/4 SE 1/4 of NE 1/4	(LQP) (LQP) (C)	39.99 31.25 12.60 40.00 40.00	
F.	Section 10 SW 1/4 of SW 1/4 SE 1/4 of SW 1/4 S 1/2 of SW 1/4 of SE 1/4 S 1/2 of SE 1/4 of SE 1/4		40.00 40.00 20.00 20.00	
G.	Section 15 Government Lot 7 Government Lot 8 Government Lot 3 Government Lot 2 Government Lot 1 Government Lot 1 Government Lot 2 Government Lot 2 Government Lot 3	(LQP) (LQP) (LQP) (LQP) (LQP) (C) (C)	45.95 16.60 39.99 17.50 26.40 34.75 15.00 40.00	
Н.	Section 11 S 1/2 of SE 1/4 of SW 1/4 S 1/2 of SW 1/4 of SE 1/4		20.00 20.00	
I.	Section 14 Government Lot 4 Government Lot 3 Government Lot 2 Government Lot 1 Government Lot 1 Government Lot 2 Government Lot 2 Government Lot 3 Government Lot 4 Government Lot 5 S 1/2 of NW 1/4 of NW 1/4 SE 1/4 of SE 1/4	(LQP) (LQP) all but S 40 (LQP) (LQP) (C) (C) (C) (C) (C) (C)	23.75 19.50 47.20 50.25 49.25 26.55 35.00 41.15 36.60 20.00 40.00	
J.	Section 13 Government Lot 1 Government Lot 4 Government Lot 3 Government Lot 2 Government Lot 1 Government Lot 2 Government Lot 3 Government Lot 3 Government Lot 4 Government Lot 5	(C) (LQP) (LQP) (LQP) (LQP) (C) (C) (C)	7.50 49.00 45.15 26.20 22.50 35.10 33.65 17.20 58.10	

5389	WILD, SCENIC,	AND RECRE	ATIONAL RIVE	RS 6105 1200
5507	11 11D9 DCD1 11C9		TITOLIAN MITT	M2 0102'1720

	NE 1/4 of NW 1/4 NW 1/4 of NE 1/4 SE 1/4 of NE 1/4	•		40.00 40.00 40.00
for 7	Subp. 5. T 117 N - R 40 W. The la F 117 N - R 40 W are as follows: Section 18	nd use d	listrict descriptions	and acreage
л.	Government Lot 4	(C)	a line 300 feet from the normal high-water mark	7.00
	Government Lot 1	(YM)	mgn-water mark	1.75
В.	Section 19 Government Lot 1 Government Lot 3 Government Lot 4 Government Lot 5 Government Lot 1	(YM) (YM) (YM) (YM) (C)	a line 300 feet from the normal	38.35 37.95 22.40 44.75 11.00
	Government Lot 2 Government Lot 3 Government Lot 4 SE 1/4 of NE 1/4 E 1/2 of NE 1/4 of SW 1/4	(C) (C) (C)	high-water mark	33.75 50.00 24.80 40.00 20.00
C.	Section 20 W 1/2 of NW 1/4 of SW 1/4 W 1/2 of SW 1/4 of SW 1/4			20.00 20.00
D.	Section 30 Government Lot 3 Government Lot 4 Government Lot 5 Government Lot 1 Government Lot 2 Government Lot 3 Government Lot 6	(YM) (YM) (YM) (C) (C) (C) (YM)		35.90 35.40 27.40 27.70 20.40 49.00 37.43
E.	Section 29 NW 1/4 of SW 1/4 NW 1/4 of NW 1/4 SW 1/4 of NW 1/4 Government Lot 1 Government Lot 2 SW 1/4 of SE 1/4 S 1/2 of SE 1/4 of SE 1/4	(C) (C)		40.00 40.00 40.00 31.80 39.75 40.00 20.00
F.	Section 31 Government Lot 3 E 1/2 of NW 1/4 of NE 1/4	(YM)		39.40 20.00
G.	Section 32 Government Lot 1 Government Lot 2 Government Lot 2 Government Lot 3 Government Lot 4	(C) (C) (YM) (YM) (YM)	all but S 20 all but S 20 all but S 20	26.40 12.70 34.40 31.90 34.95

Copyright © 1989 by the Revisor of Statutes, State of Minnesota. All Rights Reserved.

Government Lot 1

Government Lot 5

Section 2

C.

(YM)

(C)

39.30

36.75

5391	WILD, SCENIC, AND RECREATIONAL RIVERS 6105.1290
------	---

	•		
	Carramana I at 6	(C)	20.00
	Government Lot 6	(C)	30.00
	SE 1/4 of SW 1/4		40.00
	SE 1/4 of SE 1/4		40.00
n	Section 11		
D.	Government Lot 1	(C)	24.70
		(C)	34.70
	Government Lot 2	(C)	40.10
	Government Lot 3	(C)	23.00
	Government Lot 1	(YM) all but the S 40	10.25
	Government Lot 2		39.45
	Government Lot 3	(YM)	25.80
	Government Lot 4	(YM)	22.00
	Government Lot 5	(YM)	34.00
	Government Lot 6	(YM)	49.20
	Government Lot o	(1141)	47.20
E.	Section 12		
	Government Lot 1	(YM)	35.00
	Government Lot 1	(C)	14.00
	Government Lot 2	(\check{c})	38.00
	Government Lot 3	(\check{c})	17.15
	W 1/2 of SW 1/4 of SE 1/4	(0)	20.00
	S 1/2 of SW 1/4 of NW 1/4		20.00
			20.00
F.	Section 13		
	Government Lot 1	(C)	38.75
	Government Lot 2	(C)	41.50
	Government Lot 1	(YM)	27.55
	Government Lot 2	(YM)	29.90
	SE 1/4 of NE 1/4 ⁻	` '	40.00
	Government Lot 3	(YM)	24.10
	Government Lot 4	(YM)	37.90
	Government Lot 5	(YM)	17.30
	Government Lot 6	(YM)	19.75
	Government Lot 3	(C)	62.15
	Government Lot 4	(Č)	54.15
S	Subp. 7. T 116 N - R 39 W. The lar		nd acreages
for T	116 N - R 39 W are as follows:		acrouges
Α.	Section 18		
	Government Lot 3	(C)	27.00
	Government Lot 4	(C)	14.00
	Government Lot 1	(YM)	36.88
	NE 1/4 of SW 1/4	` ,	40.00
	SW 1/4 of SE 1/4	•	40.00
	W 1/2 of NW 1/4 of SE 1/4	·	20.00
_	G 10		
В.	Section 19	(6)	
	Government Lot 1	(C)	55.25
	Government Lot 2	(C)	40.50
	Government Lot 3	(C)	32.40
	Government Lot 1	(YM)	30.75
	Government Lot 2	(YM)	37.00
	Government Lot 3	(YM) all but S 10	22.70
	Government Lot 5	(YM) all but S 20	30.50
	Government Lot 6	(YM) all but S 20	23.65
	Government Lot 7	(YM)	36.15
c	Juhn 9 T 116 NJ D 20 W The los	ووالمستهدلة مطلحه فالمستلة مسووات	

Subp. 8. T 116 N - R 39 W. The land use district descriptions and acreages for T 116 N - R 39 W are as follows:

6105.1290 WILD, SCENIC, AND RECREATIONAL RIVERS

Α.	Section 20			
Λ.	Government Lot 1	(C)		33.80
	Government Lot 2	(C)		27.00
	Government Lot 3	(C)	•	34.60
	Government Lot 4	(\tilde{c})		49.55
	Government Lot 5	(C)	,	24.00
			•	40.50
	Government Lot 1	(YM)	-11 h CW 20	
	Government Lot 2	(YM)	all but SW 20	27.74
В.	Section 21			
	Government Lot 1	(C)	all but E 20	19.60
_	a aa			
C.	Section 28	(C)	all but E 20	18.60
	Government Lot 1	(C)	an out E 20	
	Government Lot 2	(C)		37.00
	Government Lot 3	(C)		30.00
	Government Lot 4	(C)		42.00
	Government Lot 5	(C)	11.1 . 0.20	21.75
	Government Lot 1	(YM)	all but S 30	23.10
	Government Lot 2	(YM)		26.35
	Government Lot 3	(YM)	•	16.70
D.	Section 27			
٠.	Government Lot 1	(C)	a line 300 feet	13.10
	Covernment Lot I	(0)	from the normal	15.10
			high-water mark	
E.	Section 29		mgn-water mark	
L.	Government Lot 1	(C)		27.45
	Government Lot 1	(VM)	all but W 20	19.60
	Government Lot 2	(YM)		18.25
	Government Lot 3	(YM)	-	24.25
	Government Lot 3	(1141)	all but SW 20	,2 4. 23
F.	Section 34		•	
	Government Lot 1	(C)	a line 300 feet	13.25
	•	` ,	from the normal	
			high-water mark	€
	Government Lot 2	(C)	a line 300 feet	11.00
		\ - / .	from the normal	
			high-water mark	
	Government Lot 3	(C)	a line 300 feet	12.80
		(0)	from the normal	
			high-water mark	
	Government Lot 4	(C)	a line 300 feet	4.00
	Covernment Lot	(0)	from the normal	1.00
			high-water mark	
	Government Lot 5	(C)	a line 300 feet	9.00
	Government Lot 3	(C)	from the normal	7.00 .
			high-water mark	
	Government Lot 1	(YM)		3.00
	Government Lot 1	(1141)	from the normal	3.00
	Covernment Let 2	(VXA)	high-water mark	15.00
	Government Lot 2	(YM)	a line 300 feet	15.00
			from the normal	
	Communant Lot 2	(VA)	high-water mark	0.00
	Government Lot 3	(YM)	a line 300 feet	8.00
	the state of the s		from the normal	
			high-water mark	

5393 WILD, SCENIC, AND RECREATIONAL RIVERS 6105.1290

G.	Section 33			
	Government Lot 1	(YM)	a line 300 feet from the normal	7.00
	Government Lot 2	(YM)	high-water mark a line 300 feet from the normal high-water mark	9.00
for T	Subp. 9. T 115 N - R 39 W. The land 115 N - R 39 W are as follows:	d use d	istrict descriptions a	nd acreages
A.	Section 4 Government Lot 3	(YM)	Everything east of State Hwy. 23	18.10
			11wy. 25	16.10
В.	Section 3			
	Government Lot 4	(C)		8.60
	Government Lot 3	(C)	a line 300 feet from the normal high-water mark	9.00
	Government Lot 2	(C)	a line 300 feet	9.00
		(-)	from the normal	7.00
			high-water mark	
	Government Lot 1	(C)	a line 300 feet	10.00
			from the normal	
	N 1/2 of SE 1/4 of NW 1/4		high-water mark	20.00
	N 1/2 of SW 1/4 of NE 1/4			20.00
	Government Lot 2	(YM)		37.12
	Government Lot 3	(YM)		38.32
	Government Lot 4	(YM)		34.00
	Government Lot 5	(YM)	all but S 20	38.00
	SW 1/4 of NW 1/4			40.00
C.	Section 2			
O.	Government Lot 4	(C)		17.15
	Government Lot 3	(C)	•	41.25
	Government Lot 2	(C)		29.70
	Government Lot 1	(C)	all but N 20	32.00
	Government Lot 1 Government Lot 2	(YM)	all but S 20	27.25
	Government Lot 2 Government Lot 3	(YM) (YM)		26.00 25.40
	Government Lot 4	(YM)		37.50
	N 1/2 of NE 1/4 of SW 1/4	(22.2)		20.00
	SE 1/4 of NE 1/4 of SW 1/4			10.00
	SW 1/4 of SE 1/4			40.00
D.	Section 1			
٥.	Government Lot 5	(C)		37.25
•	Government Lot 6	(C)		35.25
•	Government Lot 1	(YM)		16.10
E.	Section 12			
	Government Lot 1	(C)		35.50
	Government Lot 2	(Č)		46.25
	Government Lot 1	(YM)		22.96
	W 1/2 of SE 1/4 of NW 1/4			20.00

6105.1290 WILD, SCENIC, AND RECREATIONAL RIVERS

	,		
F.	Section 11 S 1/2 of NW 1/4 of NW 1/4 S 1/2 of NE 1/4 of NW 1/4 NW 1/4 of NE 1/4 Government Lot 1 Government Lot 2 Government Lot 3 Government Lot 4 Government Lot 5 Government Lot 1 Government Lot 2 Government Lot 3 Government Lot 3 Government Lot 4 Government Lot 3 Government Lot 3 Government Lot 3	(C) (C) (C) all but S 20 (C) (C) (YM) (YM) (YM) (YM)	20.00 20.00 40.00 35.30 18.75 33.30 52.25 30.15 50.57 25.07 22.65 21.42
G.	Section 10 Government Lot 3 Government Lot 1 Government Lot 2 Government Lot 1 Government Lot 2 Government Lot 2 Government Lot 3	(C) (C) (C) (YM) (YM) (YM)	0.60 9.60 1.20 34.00 30.15 59.15
H.	Section 15 Government Lot 1 Government Lot 1 SW 1/4 of NE 1/4	(C) (YM)	55.30 49.85 40.00
I.	Section 14 Government Lot 4 Government Lot 3 Government Lot 2 Government Lot 5 Government Lot 1	(C) (C) (C) (C)	37.70 29.30 39.10 57.75 18.70
J.	Section 13 Government Lot 2 Government Lot 3 Government Lot 4 Government Lot 5 Government Lot 1 Government Lot 1 Government Lot 2 Government Lot 3	(C) (C) (C) all but E 20 (C) all but E 20 (C) (YM) all but portion in Indian reservation (YM) all but W 10 (YM) all but W 10	43.10 39.55 41.25 40.25 26.25 7.00
K.	Section 24 Government Lot 1 Government Lot 2 Government Lot 3 Government Lot 1 Government Lot 1 Government Lot 2 Government Lot 2 Government Lot 3 Government Lot 4 NE 1/4 of NE 1/4	(C) (C) (C) (YM) (YM) (YM) (YM)	25.25 28.25 46.50 43.85 48.75 21.43 21.60 40.00

Subp. 10. T 115 N - R 38 W. The land use district descriptions and acreages for T 115 N - R 38 W are as follows:

5395 WILD, SCENIC, AND RECREATIONAL RIVERS 6105.1290

A.	Section 20 W 1/2 of NW 1/4 of SW 1/4 Government Lot 1	(REN) all but E 20	20.00 19.80
В.	Section 19 SW 1/4 of NW 1/4 of NE 1/4 Government Lot 4 Government Lot 2 Government Lot 1 Government Lot 1 Government Lot 2 Government Lot 2 Government Lot 2 Government Lot 3 Government Lot 3 Government Lot 4 Government Lot 5 N 1/2 of SW 1/4 of SE 1/4	(YM) (YM) (YM) (YM) (REN) (REN) (REN) (REN) (REN)	10.00 42.81 56.43 50.64 31.73 51.30 41.35 32.00 44.10 .85 20.00
C.	Section 30 Government Lot 3 Government Lot 1	(YM) (REN)	34.75 .05
D.	Section 29 Government Lot 1 Government Lot 2 Government Lot 3 Government Lot 4 Government Lot 4 Government Lot 3 Government Lot 2 Government Lot 1	(YM) (YM) (YM) (YM) (YM) (REN) (REN) (REN) all but N 20 (REN) (REN)	34.75 29.66 44.67 51.85 18.85 20.75 30.50 17.00
E.	Section 28 Government Lot 1 Government Lot 2 Government Lot 3 Government Lot 4 Government Lot 5 Government Lot 4 Government Lot 3 Government Lot 2 Government Lot 1	(YM) (YM) (YM) (YM) (YM) (REN) (REN) (REN) (REN) all but N 20 (REN) (REN)	31.68 47.94 51.06 24.46 20.40 47.85 41.20 39.00 14.00
F.	Section 27 Government Lot 1 Government Lot 2 Government Lot 3 Government Lot 2 Government Lot 1 SE 1/4 of SE 1/4	(YM) (YM) (REN) (REN) (REN)	40.69 63.81 51.40 44.10 29.75 40.00
G.	Section 33 N 1/2 of NE 1/4 of NE 1/4		20.00
H.	Section 34 Government Lot 1 Government Lot 3 Government Lot 1	(YM) (YM) (REN)	26.93 32.63 32.70

Copyright @ 1989 by the Revisor of Statutes, State of Minnesota. All Rights Reserved.

6105.1290 WILD, SCENIC, AND RECREATIONAL RIVERS 5396			
N 1/2 of NW 1/4 of NW 1/4 NE 1/4 of SE 1/4 N 1/2 of NE 1/4 of NW 1/4 SE 1/4 of SE 1/4	d general de la companya de la comp de la companya de la	20.00 40.00 20.00 40.00	
I. Section 35 Government Lot 1 Government Lot 2 Government Lot 1 Government Lot 2 Government Lot 3 Government Lot 4 Government Lot 5 Government Lot 6 S 1/2 of NW 1/4 of NW 1/4 W 1/2 of SE 1/4 of NW 1/4 Subp. 11. T 114 N - R 38 W. The lar for T 114 N - R 38 W are as follows:	(REN) (REN) (REN) (REN) (REN)	16.55 22.64 24.00 56.50 38.65 25.60 19.50 22.05 20.00 20.00 ad acreages	
A. Section 2 Government Lot 1 Government Lot 2 Government Lot 3 Government Lot 4 Government Lot 6 Government Lot 4 Government Lot 3 Government Lot 3 Government Lot 2 Government Lot 1 N 1/2 of SW 1/4 of NW 1/4	(YM) (YM) all but W 20 (YM) (REN) (REN) (REN) (REN)	32.46 51.15 12.37 10.40 29.75 31.25 59.20 56.50 5.00 20.00	
B. Section 1 S 1/2 of SE 1/4 of SE 1/4 Government Lot 1 Government Lot 5 Government Lot 6 Government Lot 7 S 1/2 of NW 1/4 of NW 1/4 SW 1/4 of SE 1/4	(REŃ) (REN)	20.00 12.34 35.00 52.50 35.50 20.00 40.00	
C. Section 12 Government Lot 1 Government Lot 2 Government Lot 3 Government Lot 2 Government Lot 1 NW 1/4 of NW 1/4 Subp. 12. T 114 N - R 37 W. The lar for T 114 N - R 37 W are as follows:	(YM) (YM) all but S 20 (REN) (REN)	32.60 23.92 36.28 12.00 11.55 40.00 ad acreages	
A. Section 7 Government Lot 3 Government Lot 4 Government Lot 5 Government Lot 6 Government Lot 4 Government Lot 3 Government Lot 3 Government Lot 2 Government Lot 1	(RED) (RED) (RED) all but S 20 (RED) all but S 20 (REN) (REN) (REN) all but N 20	32.93 25.86 31.16 30.50 30.46 24.70 33.90 37.50	

5397 WILD, SCENIC, AND RECREATIONAL RIVERS 6105.1290

В.	Section 6 Government Lot 7	(REN) only the S 1/2	17.29
C	Section 8 Government Lot 1 Government Lot 2 Government Lot 3 Government Lot 4 Government Lot 3 Government Lot 2 Government Lot 1	(RED) all but S 20 (RED) (RED) (REN) (REN) (REN) (REN) (REN)	27.72 32.18 41.10 25.30 39.75 51.00 47.60
D.	Section 9 Government Lot 1 Government Lot 2 Government Lot 1 W 1/2 of SW 1/4 of SE 1/4 S 1/2 of SW 1/4 of NW 1/4	(RED) (REN) (REN)	69.12 10.25 45.00 20.00 20.00
E.	Section 16 Government Lot 1 Government Lot 2 Government Lot 3 Government Lot 4 Government Lot 1 Government Lot 2 Government Lot 2 Government Lot 3 Government Lot 4	(RED) (RED) all but W 20 (RED) all but W 20 (RED) (RED) (REN) all but E 20 (REN)	21.45 31.40 33.16 34.44 28.55 34.55 30.75 31.70
F.	Section 21 Government Lot 1 Government Lot 2 Government Lot 1 N 1/2 of SW 1/4 of NW 1/4	(RED) (RED) (REN)	27.31 27.22 39.20 20.00
G.	Section 22 Government Lot 4 Government Lot 3 Government Lot 2 Government Lot 1 Government Lot 1 Government Lot 2 Government Lot 2 Government Lot 3 Government Lot 4 W 1/2 of SE 1/4 of NW 1/4 N 1/2 of SW 1/4 of SW 1/4	(REN) (REN) (REN) all but N 20 (REN) all but N 20 (RED) (RED) (RED) (RED) (RED) (RED)	29.35 37.50 22.00 23.95 40.02 44.36 31.53 20.52 20.00 20.00
H.	Section 23 Government Lot 4 Government Lot 3 Government Lot 2 Government Lot 1 Government Lot 1 Government Lot 2 Government Lot 2 Government Lot 3 Government Lot 4	(REN) all but N 20 (REN) all but N 20 (REN) all but N 20 (REN) all but N 20 (RED) (RED) (RED) (RED)	24.53 28.25 28.35 25.60 28.15 22.64 28.43 27.16

6105.1290 WILD, SCENIC, AND RECREATIONAL RIVERS

I.	Section 26		_
	N 1/2 of NW 1/4 of NW 1/4		20.00
	N 1/2 of NE 1/4 of NW 1/4		20.00
	N 1/2 of NW 1/4 of NE 1/4	. •	20.00
т	Section 24		
J.		(DED)	46 25
	Government Lot 4	(RED)	46.35
	Government Lot 3	(RED)	33.62 38.27
	Government Lot 2	(RED)	
	Government Lot 1	(RED)	54.06
'	Government Lot 6	(REN)	18.15
	Government Lot 5	(REN) all but N 20	18.70
	Government Lot 4	(REN)	32.75
	Government Lot 3	(REN)	17.75
	Government Lot 2	(REN)	35.75
	Government Lot 1	(REN)	19.00
	S 1/2 of NE 1/4 of NW 1/4	·	20.00
	S 1/2 of NW 1/4 of NE 1/4		20.00
	NE 1/4 of NE 1/4	everything S	1.00
		of CSAH 15	•
:	Subp. 13. T 114 N - R 36 W. The	land use district descriptions a	and acreages
for T	114 N - R 36 W are as follows:	-	
A.	Section 30		
	N 1/2 of NW 1/4 of SW 1/4		20.00
	Government Lot 1		37.75
	Government Lot 2		31.70
	Government Lot 3	•	53.85
	Government Lot 4		32.85
	Government Lot 5		38.75
	Government Lot 6		34.75
	Government Lot 7	all but S 20	37.90
	Government Lot 8		35.60
	SW 1/4 of NW 1/4		39.21
D	G4: 10	·	
В.	Section 19		40.00
	SW 1/4 of NW 1/4		40.00
	Government Lot 1		20.02
	Government Lot 2		13.60
	Government Lot 3		30.65
	NW 1/4 of SW 1/4 NW 1/4 of NW 1/4	arramahina CW/	· 39.09
	14W 1/4 01 14W 1/4	everything SW of CSAH 15	1.00
	NW 1/4 of SE 1/4	everything SW	2.00
	NW 1/4 01 SE 1/4	of CSAH 15	2.00
	SW 1/4 of SE 1/4		20.00
	5W 1/4 01 5E 1/4	everything S of CSAH 15	20.00
	•	and W of CSAH 6	
		and wor CSAH b	
C.	Section 29		
	Government Lot 1	· .	48.90
	Government Lot 2		39.85
	Government Lot 3		28.65
	Government Lot 4		27.35
D.	Section 32	•	
	SE 1/4 of NW 1/4		40.00
	Government Lot 1		27.50
	= - ·		· -

5399	WILD	SCENIC	AND	RECREATIONAL RIVERS 6105.1290
JJ77	WILD,	SCENIC.	AIND	RECREATIONAL RIVERS 0105.1290

	Government Lot 2 Government Lot 3 Government Lot 4 Government Lot 5 Government Lot 6 N 1/2 of NW 1/4 of SE 1/4 E 1/2 of NW 1/4 of NW 1/4	all but N 20	34.20 19.98 23.82 44.65 44.95 20.00 20.00
E.	Section 33 Government Lot 1 Government Lot 2 Government Lot 3 SW 1/4 of SW 1/4 NE 1/4 of SW 1/4 SW 1/4 of SE 1/4 Subp. 14. T 113 N - R 36 W. The la	nd use district description	30.00 38.25 39.10 40.00 40.00 40.00 s and acreages
	Section 4 NW 1/4 of NW 1/4 Government Lot 1 Government Lot 2 Government Lot 3 Government Lot 4 Government Lot 5 E 1/2 of SE 1/4 of NW 1/4	all but N 20	40.36 34.90 39.25 38.95 52.35 32.90 20.00
В.	Section 3 Government Lot 1 Government Lot 2 Government Lot 3 Government Lot 4 Government Lot 5 Government Lot 6 Government Lot 7 Government Lot 8 S 1/2 of SE 1/4 of NE 1/4		57.42 39.72 36.20 20.60 48.00 35.50 30.10 55.20 20.00
C.	Section 2 W 1/2 of SW 1/4 of SE 1/4 NW 1/4 of SW 1/4 Government Lot 1 Government Lot 2 Government Lot 3 S 1/2 of SW 1/4 of NW 1/4		20.00 40.00 21.56 34.10 16.10 20.00
D.	Section 10 N 1/2 of NE 1/4 of NE 1/4		20.00
	Section 11 N 1/2 of NE 1/4 of SW 1/4 SE 1/4 of NE 1/4 Government Lot 1 Government Lot 2 Government Lot 3 Government Lot 4 Government Lot 5 Government Lot 6		20.00 40.00 20.55 36.50 36.95 41.75 29.15 39.52

6105	3.1290 WILD, SCENIC, AND RE	CREATIONAL RIVERS	5400
	Government Lot 7 N 1/2 of NW 1/4 of NW 1/4 NW 1/4 of NE 1/4 SW 1/4 of SE 1/4		15.20 20.00 40.00 40.00
F.	Section 12 Government Lot 1 Government Lot 2 SE 1/4 of SW 1/4		17.10 56.45 40.00
G.	Section 13 Government Lot 1 Government Lot 2 Government Lot 3 Government Lot 4 Government Lot 5 Government Lot 6 Government Lot 7 Government Lot 8 Government Lot 9 N 1/2 of NE 1/4 of SW 1/4	•	47.40 22.90 49.18 38.28 22.72 51.25 31.00 39.58 28.92 20.00
H.	Section 14 NE 1/4 of NE 1/4 Subp. 15. T 113 N - R 35 W. The		40.00
	113 N - R 35 W are as follows: Section 18 Government Lot 1 Government Lot 2 Government Lot 3 Government Lot 4 Government Lot 5 Government Lot 6 NW 1/4 of SE 1/4 W 1/2 of SE 1/4 of SE 1/4		39.82 24.83 53.48 21.26 31.23 45.72 40.00 20.00
B.	Section 19 Government Lot 1 Government Lot 2 Government Lot 3 Government Lot 4 Government Lot 5 Government Lot 6 NW 1/4 of SE 1/4 SW 1/4 of SE 1/4		58.72 36.31 39.71 41.03 9.50 29.75 40.00 40.00
C.	Section 20 NE 1/4 of SE 1/4 Government Lot 11 Government Lot 1 Government Lot 2 Government Lot 3 Government Lot 4 Government Lot 5 Government Lot 6 Government Lot 7 Government Lot 8	all but N 20	40.00 21.31 31.55 26.90 38.05 26.79 36.35 23.51 24.45 35.00

5401	WILD,	SCENIC,	AND	RECREATIONAL	RIVERS	6105.1290

	Government Lot 9 Government Lot 10 S 1/2 of NE 1/4 of NW 1/4 NW 1/4 of SE 1/4		23.34 10.73 20.00 40.00
	Section 29 Government Lot 1 Government Lot 2 a line 300 feet from the normal		11.75 12.00
	Government Lot 3 Government Lot 4	high-water mark all but S 20	16.70 7.98
E.	Section 21 Government Lot 1 Government Lot 2 Government Lot 3 Government Lot 4		44.86 56.20 38.80 46.93
F.	Section 28 Government Lot 1 Government Lot 2 Government Lot 3 Government Lot 4 Government Lot 5 E 1/2 of NE 1/4 of NW 1/4 E 1/2 of NW 1/4 of SE 1/4		47.16 23.30 34.70 53.10 24.97 20.00 20.00
G.	Section 27 Government Lot 1 Government Lot 2 Government Lot 3 Government Lot 4 Government Lot 5 Government Lot 6 Government Lot 7 Government Lot 8 S 1/2 of SE 1/4 of NW 1/4	all but N 20	47.50 53.10 46.35 36.92 43.64 18.60 39.35 23.16 20.00
Н.	Section 26 Government Lot 1 Government Lot 2		6.50 33.42
I.	Section 34 N 1/2 of NE 1/4 of NW 1/4 N 1/2 of NE 1/4 of NE 1/4 N 1/2 of NW 1/4 of NE 1/4	· · · · · · · · · · · · · · · · · · ·	20.00 20.00 20.00
J.	Section 35 Government Lot 1 Government Lot 2 Government Lot 3 Government Lot 4 Government Lot 5 Government Lot 6 Government Lot 7 Government Lot 8	all but N 20	46.33 39.43 40.35 34.31 41.19 29.10 20.25 40.17

6105.1290 WILD, SCENIC, AND RECREATI	ONAL RIVERS	5402
Government Lot 9		44.46
Government Lot 10		55.65
Government Lot 11		15.89
N 1/2 of SW 1/4 of SE 1/4		20.00
NE 1/4 of SE 1/4 of SW 1/4		10.00
112 17 101 52 17 101 5 17 1		10.00
K. Section 36		
Government Lot 1		3.90
Government Lot 2		31.22
Government Lot 3		49.61
Government Lot 4	•	32.28
Government Lot 5	•	28.05
Government Lot 6		20.61
Government Lot 7		54.05
Government Lot 8	•	42.48
Government Lot 9		41.35
Government Lot 10	•	22.71
SW 1/4 of NE 1/4	•	40.00
S 1/2 of SE 1/4 of NW 1/4		20.00
Subp. 16. T 113 N - R 34 W. The land use of T 113 N - R 34 W are as follows: Section 31	listrict descriptions as	nd acreages
Government Lot 1	a line 300 feet	7.00
Government Lot 1	from the normal high-water mark	
Government Lot 2	, ,	51.60
Government Lot 3	a line 300 feet	12.00
	from the normal high-water mark	
Government Lot 4	•	25.10
Government Lot 5		37.15
Government Lot 6	all but N 20	18.60
Subp. 17. T 112 N - R 35 W. The land use for T 112 N - R 35 W are as follows:	district descriptions a	and acreage
Section 1		40.00
NE 1/4 of NE 1/4		40.00
Subp. 18. T 112 N - R 34 W. The land use of for T 112 N - R 34 W are as follows:	listrict descriptions a	_
A. Section 6 Government Lot 1	•	12.89
Government Lot 2	•	39.42
Government Lot 3	·	42.26
Government Lot 3		72.20
B. Section 5		
Government Lot 1		33.15
Government Lot 2		41.76
Government Lot 3		33.39
Government Lot 4	. '	39.80
Government Lot 5	•	36.35
Government Lot 6		41.90
NW 1/4 of NW 1/4		19.20
C. Section 8		
Government Lot 1		4.62
Government Lot 2		35.08
Government Lot 3	• • • •	

5403 WILD, SCENIC, AND RECREATIONAL RIVERS 6105.1290

	Government Lot 4 NE 1/4 of NW 1/4 N 1/2 of SE 1/4 of NE 1/4			1.50 40.00 20.00
D.	Section 9 Government Lot 1 Government Lot 2 Government Lot 3 Government Lot 4 Government Lot 5 Government Lot 6 Government Lot 7 E 1/2 of NE 1/4 of SE 1/4			31.74 50.27 55.74 19.52 26.76 57.21 46.76 20.00
E.	Section 4 Government Lot 1 Government Lot 2 SW 1/4 of SW 1/4 SW 1/4 of SE 1/4 NE 1/4 of SW 1/4		ur i	33.30 2.81 40.00 40.00 40.00
F.	Section 10 Government Lot 1 Government Lot 2 Government Lot 3 Government Lot 4 Government Lot 5 Government Lot 6 Government Lot 7 Government Lot 8			58.28 49.78 53.30 43.85 32.22 23.06 26.50 51.14
G .	Section 11 Government Lot 1 Government Lot 2 Government Lot 3 Government Lot 4 Government Lot 5 Government Lot 6 Government Lot 7 Government Lot 8 S 1/2 of SW 1/4 of NW 1/4 NE 1/4 of SE 1/4 N 1/2 of SE 1/4 of SW 1/4			30.80 52.46 52.52 34.31 3.28 19.82 22.00 36.80 20.00 40.00 20.00
H.	Section 14 Government Lot 1 Government Lot 2 Government Lot 3			12.31 29.10 30.28
I.	Section 12 Government Lot 1	everytl of CSA		7.00

Subp. 19. Total. The total acreage for the descriptions contained in subparts 2 to 18 is 22,249.75 acres.

Statutory Authority: MS s 104.34; 104.35

History: 11 SR 454

6105.1300 WILD, SCENIC, AND RECREATIONAL RIVERS

6105.1291 [Amendment merged into 6105.1290, 11 SR 454]

6105.1300 SCENIC EASEMENT DESCRIPTIONS AND ACREAGES.

Subpart 1. General. Scenic easement acreages are based on the original government land office survey. Certain acreages, however, have been estimated because of an apparent conflict with the survey. These estimates are denoted by an asterisk (*).

Subp. 2. T 118 N - R 42 W. The scenic easement descriptions and acreages for T 118 N - R 42 W in Lac Qui Parle County are as follows:

Section 24		•
Government Lot 2	all	37.25
Government Lot 3	all	28.70

Subp. 3. T 118 N - R 41 W. The scenic easement descriptions and acreages for T 118 N - R 41 W in Lac Qui Parle County are as follows:

all but SW 10	24.00
all but S 20	18.75
all but S 20	29.50
all but S 40	22.00
	all but S 20

В.	Section 32		
	Government Lot 3	all	28.80
	Government Lot 4	all but W 20	11.00
	Government Lot 5	all but W 20	12.00

Subp. 4. T 117 N - R 41 W. The scenic easement descriptions and acreages for T 117 N - R 41 W in Lac Qui Parle County are as follows:

A.	Section 9	
	Covernmer	. 1

Government Lot 2	all but W 20	15.75
*Government Lot 1	all but W 20	37.00

B. Section 15

*Government Lot 7	all but S 20	30.00
*Government Lot 8	all but S 20	36.00
*Government Lot 2	all but S 20	32.00
Government Lot 1	all	26.40

C. Section 16

Government Lot 1 all 31.25

Subp. 5. T 117 N - R 40 W. The scenic easement descriptions and acreages for T 117 N - R 40 W in Yellow Medicine County are as follows:

Α.	Sect	

ıll but W 20	15.90
ıll but W 20	15.40
ill but W 20	30.00
ıll but W 20	17.43
ı	ll but W 20 ll but W 20

all but S 20

19.40

B. Section 31 Government Lot 3

C.	Section 32		
	Government Lot 1	all but S 20	14.25
	Government Lot 2	all but S 40	14.40

Government Lot 3 all but S 40 11.90 Government Lot 4 all but S 40 14.95

D. Section 34

	*Government Let 1	all	*50.00
	*Government Lot 1		50.00
	Subp. 6. T 116 N - R 40 W. The scen 116 N - R 40 W in Yellow Medicin		
A.	Section 3	le County are as follows:	
Α.	Government Lot 1	all	32.45
	Sovermient Bot 1	,	32.43
В.	Section 11	•	
	Government Lot 5	all	34.00
	Government Lot 4	all	22:00
	*Government Lot 3	all	40.00
_	Government Lot 1	all but S 40	10.25
	Subp. 7. T 115 N - R 38 W. The scen		
A.	115 N - R 38 W in Yellow Medicir Section 27	ie County are as follows:	*
A.	Government Lot 1	all	40.69
	Government Lot 2	all	63.81
В.	Section 34		4
	*Government Lot 1	all ,	35.00
	E 1/2 of NE 1/4 of SE 1/4	•	20.00
	E 1/2 of SE 1/4 of SE 1/4		20.00
C	Santian 25		
C.	Section 35 *Government Lot 1	all	32.00
	Government Lot 2	all	22.64
9	Subp. 8. T 114 N - R 38 W. The scen		
	114 N - R 38 W in Yellow Medicir		
A.	Section 1		
	Government Lot 1	all	12.34
_			
В.	Section 2	-11	22.46
-	Government Lot 1 Government Lot 2	all all but S 20	32.46 31.15
	*Government Lot 4	the E	20.00
	Government Lot 4	tho E	20.00
C.	Section 12		
	Government Lot 1	all but S 20	12.60
	Government Lot 2	all	23.92
	Subp. 9. T 118 N - R 42 W. The scen	ic easement descriptions	and acreages
	118 N - R 42 W in Chippewa Cour	nty are as follows:	
A.	Section 24	211 CONTRACTOR OF STREET	22.80
	Government Lot 2 SE 1/4 of NE 1/4	all all	22.80 40.00
	Government Lot 3	all	6.90
	Government Lot 4	all	36.40
	Government Lot 5	all	17.75
В.	Section 25		1.00
	Government Lot 1	all	1.00
	Subp. 10. T 118 N - R 41 W. The scen	nic easement descriptions	and acreages
	118 N - R 41 W in Chippewa Cour	nty are as follows:	
A.	Section 19 W 1/2 of NW 1/4 of SW 1/4		20.00
	SW 1/4 of SW 1/4		34.19
	OTT AT TOLD IT AT T		
В.	Section 29	•	· ·

6105.1300 WILD, SCENIC, AND RECREATIONAL RIVERS 540			
	Government Lot 1	all	31.25
	Government Lot 2	all	36.05
	Government Lot 3	all	37.75
C.	Section 30		
	Government Lot 1	all	14.85
	Government Lot 2	all	36.00
	Government Lot 3	all but N 20	40.00
	Government Lot 4	all	59.25
D.			
	Government Lot 1	all	15.00
	Government Lot 2	all .	43.35
	SE 1/4 of NE 1/4		40.00
	Government Lot 3	all	43.50
	Government Lot 4	all	45.75
9	Subp. 11. T 117 N - R 41 W. The scer	nic easement descriptions	and acreages
	117 N - R 41 W in Chippewa Cour		
л.	SW 1/4 of SW 1/4		40.00
	3W 1/4013W 1/4		40.00
В.	Section 5		
D.	Government Lot 1	all	41.25
	Government Lot 3	all	30.50
	Government Lot 4	all	30.60
	Government Lot 4	an	30.00
C.	Section 8		
	Government Lot 1	all	18.20
Ъ	Section 9		
D.		all but E 20	21.05
	Government Lot 4	all but E 20	
	Government Lot 5	all but E 40	18.10
E.	Section 13		
	Government Lot 3	all	33.65
	Section 15		
F.	Section 15 Government Lot 1	all	34.75
	Government Lot 1	all	34.73
G.	Section 16	11	10.60
	Government Lot 1	an	12.60
	Subp. 12. T 117 N - R 40 W. The scer		and acreages
	117 N - R 40 W in Chippewa Cour	ity are as follows:	
Α.	Section 27		
	Government Lot 1	all but N 20	18.35
В.	Section 29		
-	Government Lot 1	all but N 20	11.80
	Government Lot 2	all but N 20	19.75
C.	Section 30		
	Government Lot 1	all	27.70
	Government Lot 2	all	20.40
	Government Lot 3	all	49.00
_	a .: 22		
D.	Section 32	a11	26.40
	Government Lot 1	all	26.40

	the second secon		
5407	WILD SCENIC A	AND RECREATIONAL RIVERS	6105 1300
JTUI	WILD, DUBINIC, A	IND RECREATIONAL RIVERS	0103.1300

Government Lot 2	all	12.70
E. Section 34 Government Lot 1 Subp. 13. T 116 N - R 40 W. The for T 116 N - R 40 W in Chippewa 6 A. Section 2 Government Lot 5	County are as follows:	
B. Section 3	all but N 20	16.75
Government Lot 4	all	43.05
C. Section 11 Government Lot 1 *Government Lot 2 Government Lot 3	all SW of railroad	34.70 20.00 23.00
D. Section 12	٠.	
*SW 1/4 of SW 1/4 of SW 1/4 *Government Lot 1	SW of railroad SW of railroad	7.00 12.00
Subp. 14. T 116 N - R 39 W. The for T 116 N - R 39 W in Chippewa 6 A. Section 18	scenic easement descript	
Government Lot 4 W 1/2 of SW 1/4 of NE 1/4	all	14.00 20.00
B. Section 19 Government Lot 1 Government Lot 2 Subp. 15. T 115 N - R 39 W. The	all but E 20 all scenic easement descript	35.25 40.50 ions and acreages
for T 115 N - R 39 W in Chippewa (A. Section 10	County are as follows:	•
Government Lot 1	all	9.60
B. Section 11 Government Lot 1 Government Lot 2 Government Lot 3 Government Lot 4 Government Lot 5	all all all but S 20 all all	35.30 18.75 33.00 52.50 30.15
C. Section 12 Government Lot 2	all	46.25
D. Section 14 Government Lot 4 Government Lot 5	all all	37.70 57.75
E. Section 24 Government Lot 2 Government Lot 3 Subp. 16. T 114 N - R 39 W. The		28.25' 26.50 ions and acreages
for T 114 N - R 39 W in Renville Co A. Section 1	ounty are as follows:	ur. 15
Government Lot 5 Government Lot 6	all all	35.00 52.50

6105	6105.1300 WILD, SCENIC, AND RECREATIONAL RIVERS 5408			
	Government Lot 7	all but N 20	15.50	
	S 1/2 of SW 1/4 of SE 1/4 S 1/2 of SE 1/4 of SE 1/4		20.00 20.00	
	5 1/2 01 5E 1/4 01 5E 1/4		20.00	
В.	Section 2	••	21.25	
	Government Lot 4	all	31.25	
	Government Lot 3 Government Lot 2	all but N 20 all but N 20	39.20 36.20	
	Government Lot 1	all out in 20	5.00	
	Government Lot 1	u	3.00	
C.	Section 12			
	Government Lot 2	all	12.00	
	Government Lot 1	all	11.55	
for T	Subp. 17. T 114 N - R 37 W. The sce [114 N - R 37 W in Renville Count	nic easement descriptions	s and acreages	
A.		ly are as follows.		
1 1,	Government Lot 4	all	30.46	
	Government Lot 3	all but N 20	24.70	
	Government Lot 2	all but N 20	33.90	
	Government Lot 1	all but N 40	17.50	
В.	Section 8			
	Government Lot 4	all	25.30	
	Government Lot 3	all but N 20	19.75	
C.	Section 9		•	
C.	Government Lot 2	all .	10.25	
	Government Lot 1	all	45.00	
D.	Section 16			
D.	Government Lot 1	all but E 20	28.55	
	Government Lot 2	all but E 20	34.55	
	Government Lot 3	all but E 20	30.75	
E.	Section 24			
	Government Lot 6	all	18.15	
	Government Lot 5	all but N 20	18.70	
	Government Lot 4	all but N 20	32.75	
for T	Subp. 18. T 114 N - R 36 W. The sce C 114 N - R 36 W in Renville Count	nic easement descriptions	and acreages	
101 1 A.	Section 30	y are as follows.		
	Government Lot 4	all	32.85	
В.	Section 32			
В.	Government Lot 2	all	34.20	
	Government Lot 3	all but N 20	19.98	
	Government Lot 4	all	23.82	
C.	Section 33			
٠.	SW 1/4 of NW 1/4	all	40.00	
	Government Lot 1	all	30.00	
	Government Lot 3	all but N 20	19.10	
	Subp. 19. T 113 N - R 36 W. The sce. C 113 N - R 36 W in Renville Count		and acreages	
Α.	Section 2	•		
	Government Lot 1	all	21.56	

5409 WILD, SCENIC, AND RECREATIONAL RIVERS 6105.1300

В.	Section 3		
В.	Government Lot 2	all	39.72
	Government Lot 3	all	36.20
	Government Lot 4	all	20.60
		1 1 2	20.00
C.	Section 4		
	Government Lot 2	all	39.25
	Government Lot 3	all but N 20	38.95
_		•	
D.		- 11	15.00
	Government Lot 7 Government Lot 6	all	15.20
	Government Lot 6 Government Lot 5	all all	39.52 29.15
•	Government Bot 3	an ·	29.13
E.	Section 12		
-	Government Lot 2	all but N 20	36.45
F.	Section 13		
	Government Lot 1	all	47.40
	Subp. 20. T 113 N - R 35 W. The sce	nic easement description	s and acreages
	113 N - R 35 W in Renville Coun	ty are as follows:	
A.	Section 19 Government Lot 4	a11	50.73
	Government Lot 4	all	58.72
В.	Section 20	•	
	Government Lot 1	all but N 20	31.55
			01.00
C.	Section 27		
	Government Lot 2	all	53.10
	Government Lot 3	all but N 20	26.35
	Government Lot 4	all but N 40	16.92
D.	Section 28		
1.	Government Lot 2	all .	23.30
			23.30
E.	Section 35		
	Government Lot 1	all	46.33
	Government Lot 2	all but N 20	19.43
	Government Lot 3	all	40.35
	Government Lot 4	all but N 40	14.31
	Government Lot 11	all	15.89
F.	Section 36		
	Government Lot 3	all	49.61
	Government Lot 4	all	32.28
	Government Lot 5	all	28.05
5	Subp. 21. T 112 N - R 34 W. The sce	nic easement description	s and acreages
	112 N - R 34 W in Renville Coun	ty are as follows:	_
A.		•	
	Government Lot 1	all	12.89
В.	Section 9		
IJ.	Government Lot 1	all	31.74
•	Subp. 22. T 114 N - R 37 W. The sce		
for T	114 N - R 37 W in Redwood Cour	nty are as follows:	und acreages
A.	Section 7		

6105.1300 WILD, SCENIC, AND RECREATIONAL RIVERS

	, , , , , , , , , , , , , , , , , , , ,		
	Government Lot 5	all but S 20	31.16
	Government Lot 6		30.50
	Government Lot o	an out 5 20	
В.	Section 23		
_,	Government Lot 2	all	22.64
	Government Lot 3	all	28.43
	•	··	•
C.	Section 24		
	Government Lot 1	all but S 20	34.06
	Government Lot 2	all	38.27
	*Government Lot 3 Government Lot 4	all but S 20	36.00 46.35
	Subp. 23. T 114·N - R 36 W. The sce 「114 N - R 36 W in Redwood Cour		and acreages
	Section 4	ity are as follows.	•
Λ.	NW 1/4 of NW 1/4	all (fig.	40.36
	Government Lot 1	all	34.90
	Government Lot 5	all	32.90
	E 1/2 of SE 1/4 of NW 1/4	•	20.00
В.	Section 19		• .
	Government Lot 2	all	13.60
_	G41 20		•
C.	Section 29 Government Lot 4	all	27.35
	Government Lot 4	an	21.33
D.	Section 30		
٠.	E 1/2 of SE 1/4 of NE 1/4		19.21
	Government Lot 1	all	37.75
	Government Lot 8	all	35.60
	Government Lot 6	all	34.75
	Government Lot 5	all	38.75
•	G4' 22		
E.	Section 32	-11	27.50
	Government Lot 1 Government Lot 6		27.50 24.95
	Government Lot 5	all but S 20	24.65
	Government Lot 3	an out 5 20	24.05;
F.	Section 33		•
	Government Lot 2	all	38.25
			. •
	Subp. 24. T 113 N - R 35 W. The sce		and acreages
	113 N - R 35 W in Redwood Cour	ity are as follows:	
Α.	Section 20	_ 11	26.25
	Government Lot 5	all .	36.35
В.	Section 26		
D.	Government Lot 1	all	6.50
	Subp. 25. T 112 N - R 34 W. The sce		•
	112 N - R 34 W in Redwood Cour		
Α.	Section 5	•	
	Government Lot 6	all but S 20	21.90
_	0 .: 11		
В.	Section 11		52.00
	*Government Lot 6	all	52.00.
ì	Subp. 26. Totals. The total scenic eas	sement acreage described	m supparts I

5411

WILD, SCENIC, AND RECREATIONAL RIVERS 6105.1310

to 25 for Lac Qui Parle, Yellow Medicine, Chippewa, Renville, and Redwood Counties is as follows:

Lac Qui Parle County Total	420.40
Yellow Medicine County Total	708.94
Chippewa County Total	1,739.34
Renville County Total	1,713.28
Redwood County Total	834.68

Grand Total

5.416.64

Statutory Authority: MS s 104.35

6105.1310 FEE TITLE DESCRIPTIONS AND ACREAGES.

Subpart 1. General. Fee title acreages are based on the original government land office survey. Certain acreages, however, have been estimated because of an apparent conflict with the survey. These estimates are denoted by an asterisk (*).

Subp. 2. T 117 N - R 41 W. The fee title descriptions and acreages for T 117 N - R 41 W in Lac qui Parle County are as follows:

Section 9

Government Lot 3 all but W 20 12.25 Access

Section 14 B.

> *Government Lot 3 10.00 the N Campsite Government Lot 2 the N 5.00

Subp. 3. T 116 N - R 40 W. The fee title descriptions and acreages for T 116 N - R 40 W in Yellow Medicine County are as follows:

Section 13

24.10 Government Lot 3 all Campsite and

Rest Area

Subp. 4. T 116 N - R 39 W. The fee title descriptions and acreages for T 116 N - R 39 W in Yellow Medicine County are as follows:

Section 34

portage around Portage Granite Falls

dam

Subp. 5. T 115 N - R 39 W. The fee title descriptions and acreages for T 115

N - R 39 W in Yellow Medicine County are as follows:

Section 1 portage around 2.00 **Portage**

Minnesota Falls dam

Subp. 6. T 113 N - R 35 W. The fee title descriptions and acreages for T 113 N - R 35 W in Redwood County are as follows:

Section 28

Government Lot 5 24.97 Campsite and Rest Area all but W 20 Campsite and Government Lot 4 33.10

Rest Area

Subp. 7. T 114 N - R 37 W. The fee title descriptions and acreages for T 114 N - R 37 W in Renville County are as follows:

Section 24

portage around 2.00 **Portage** Government Lots **Patterson Rapids** 6, 5 and 4

6105.1310 WILD, SCENIC, AND RECREATIONAL RIVERS

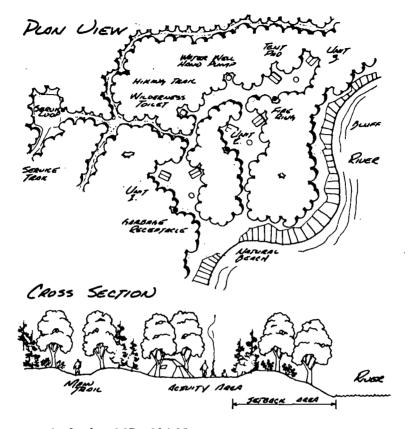
5412

Subp. 8. Totals. The total fee title discriptions and acreages for Lac qui Parle, Yellow Medicine, Redwood, and Renville Counties are as follows:

Lac qui Parle Total	27.25
Yellow Medicine Total	28.10
Redwood Total	58.07
Renville Total	2.00
Total	115.42

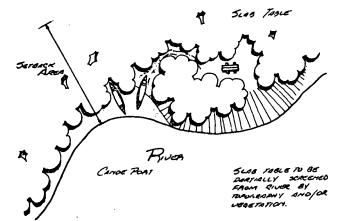
Statutory Authority: MS s 104.35

6105.1320 PRIMITIVE CAMPSITE.



Statutory Authority: MS s 104.35

6105.1330 WILD, SCENIC, AND RECREATIONAL RIVERS 5414



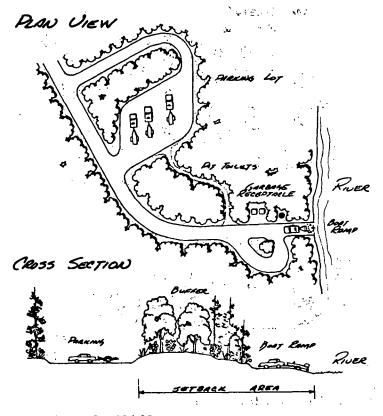
Statutory Authority: MS s 104.35

6105.1330 REST AREA.

5415

WILD, SCENIC, AND RECREATIONAL RIVERS 6105.1340

6105.1340 BOAT ACCESS.

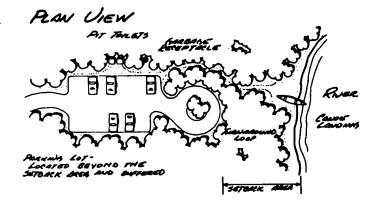


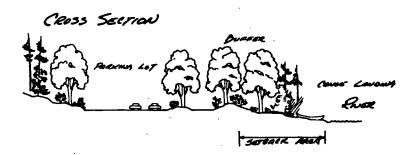
Statutory Authority: MS s 104.35

6105.1350 WILD, SCENIC, AND RECREATIONAL RIVERS

5416·

6105.1350 CANOE ACCESS.



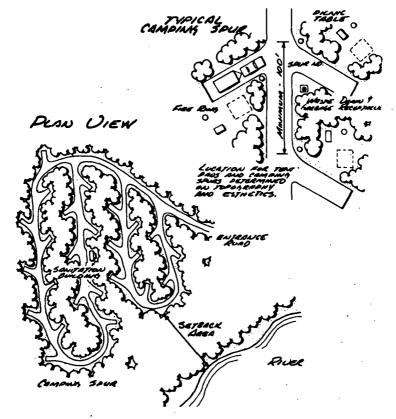


Statutory Authority: MS s 104.35

5417

WILD, SCENIC, AND RECREATIONAL RIVERS 6105.1360

6105.1360 CAMPGROUND.

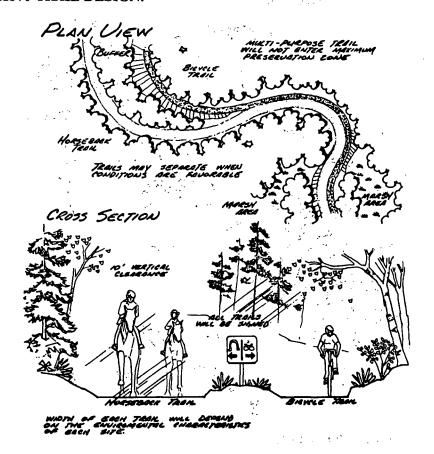


Statutory Authority: MS s 104.35

6105.1370 WILD, SCENIC, AND RECREATIONAL RIVERS

5418

6105.1370 TRAIL DESIGN.



Statutory Authority: MS s 104.35

MANAGEMENT PLAN FOR PARTS OF THE RUM RIVER

6105.1400 DESIGNATION OF RIVER.

That portion of the Rum River from the Ogechie Lake spillway to a line crossing the river between the center lines of Rice Street and Madison Street in the city of Anoka is hereby designated a component of the Minnesota wild, scenic, and recreational rivers system.

Statutory Authority: MS s 104.35

6105.1410 STATUTORY AUTHORITY.

This designation is made by the commissioner of the Department of Natural Resources pursuant to the authority of the Minnesota Wild and Scenic Rivers Act, Minnesota Statutes, sections 104.31 to 104.40.

Statutory Authority: MS s 104.35

6105.1420 SCOPE.

The designation and parts 6105.1400 to 6105.1500 apply to the river and the adjacent lands as provided for in the land use district descriptions, in part 6105.1480.

Statutory Authority: MS s 104.35

6105.1430 CLASSIFICATION OF RIVER.

Classification:

- A. That portion of the Rum River and adjacent lands (excluding the shoreland of Shakopee Lake), from the Ogechie Lake spillway to the river's northernmost confluence with Lake Onamia is classified wild.
- B. Those portions of the Rum River and adjacent lands from the Mille Lacs CSAH 20 bridge to the Mille Lacs CSAH 9 bridge, and from the Mille Lacs CSAH 13 bridge to the T 31 N T 32 N line on the southern border of the Anoka County fairgrounds in the city of Anoka, are classified scenic.
- C. Those portions of the Rum River and adjacent lands from the state highway 27 bridge in Onamia to the Mille Lacs CSAH 20 bridge, from the Mille Lacs CSAH 9 bridge to the Mille Lacs CSAH 13 bridge, and from the T 31 N T 32 N line on the southern border of the Anoka county fairgrounds in the city of Anoka to a line crossing the river between the center lines of Madison Street and Rice Street are classified recreational, in accordance with the provisions of Minnesota Statutes, section 104.33, subdivision 2, and part 6105.0060.

Statutory Authority: MS s 104.35

6105.1440 LAND USE MANAGEMENT.

- Subpart 1. Adoption of land use districts. The commissioner of the Department of Natural Resources hereby adopts the wild, scenic, and recreational land use districts as identified in the land use district descriptions in part 6105.1480. The land use districts were derived in accordance with part 6105.0070, subpart 2, item B.
- A. Parts 6105.0010 to 6105.0250 shall apply to all lands in the wild, scenic, and recreational land use districts, except as specified in subpart 4, item G.
- B. If land is annexed, incorporated, or in any other way transferred to another jurisdiction, a moratorium shall exist on all construction, grading and filling, and vegetative cutting until the newly responsible unit of government adopts zoning for that land. The zoning shall meet the provisions of this management plan which applied to the land before the transfer. This provision does not apply to work for which lawful permits were previously issued.
- Subp. 2. Tributaries. Parts 6105.0110, subpart 3, item B, subitem (3); 6105.0120; and 6105.0150, subpart 1 specify regulations concerning designated tributaries. Designated tributaries along the Rum River shall be:

6105.1440 WILD, SCENIC, AND RECREATIONAL RIVERS

- A. Bradbury Brook;
- B. Tibbetts Brook:
- C. Vandell Brook;
- D. Bogus Brook;
- E. West Branch of Rum River;
- F. Spencer Brook;
- G. Green Lake Brook;
- H. Stanchfield Creek;
- I. Lower Stanchfield Brook;
- J. Isanti Brook;
- K. Seelye Brook;
- L. Cedar Creek; and
- M. Trott Brook.
- Subp. 3. Grading and filling. The grading and filling provision, part 6105.0160, shall be enforced by local ordinance which shall require a grading and filling permit.
- Subp. 4. Modifications of other rules. Certain provisions of parts 6105.0010 to 6105.0250 are modified for purposes of the management plan, as follows:
- A. Because of the erosive nature of soils along much of the Rum River, part 6105.0110, subpart 3, item C is modified to read: Structures shall not be located on slopes greater than 12 percent, unless such structures are screened from the river view with natural vegetation where practicable, the sanitary provisions of this plan are complied with, and the building permit applicant can prove to the local zoning authority that any potential erosion or sedimentation problems related to locating a structure either do not exist or that adequate measures will be taken to prevent any of these problems through special construction methods.
- B. Because of land forms and high groundwater levels encountered on lands adjacent to much of the Rum River and to help further the enforcement of Minnesota Department of Health and Minnesota Pollution Control Agency (PCA) standards relating to on-site sewage disposal systems, parts 6105.0120 and 6120.3400 are modified by adding a new subdivision reading. Local units of government shall require that both percolation-rate tests and soils boring tests be done on any proposed sites prior to approval of an on-site sewage disposal system installation permit. When new on-site sewage disposal system standards are officially adopted by the PCA, those standards shall take precedence over those of this program.
- C. Because of land forms and high groundwater levels found along the Rum River and to further the enforcement of the sanitary provisions and the subdivision regulations, parts 6105.0140 and 6120.3500 to 6120.3800 are modified by adding the following sentence to these regulations: No plat or subdivision within the land use district shall be approved by a local unit of government until the applicant for the plat or subdivision has proven to the local zoning authority, through the methods described in item B as modified in this plan that every newly platted lot found within the land use district has adequate area and a suitable location for the installation of a conforming septic tank and soil absorption system.
- D: Because of the large number of existing plats along some sections of the Rum River, part 6105.0110, subpart 1, item B is clarified by replacing the final phrase, "or to the greatest extent practicable," with this clause: "except that such lots which meet or exceed 60 percent or more of the lot width standards of these regulations may be considered as a separate parcel of land for the purpose of sale or development, if on-site sewage disposal systems can be installed so as to comply with these regulations. This provision shall also apply in urban areas.

- E. Because parts 6105.0080 to 6105.0200 provides neither the necessary flexibility nor the control over the great recreational development potential of the Rum River, the table of land use district uses in part 6105.0100, subpart 3 is modified so that the uses specified in part 6105.0100, subpart 3, items A, B, C, D, F, and G are amended by adding to their descriptions the following phrase: "and approval by the commissioner of natural resources." This provision shall also apply in urban areas but shall not apply to the areas and facilities noted in part 6105.1460, subpart 4.
- F. Because agricultural uses are permitted in the land use district area and because of the preexistence of agricultural buildings along most of the Rum River's adjacent lands, the maximum building height restriction contained in part 6105.0110, subpart 3, item D shall not apply to buildings used primarily for agriculture purposes.
- G. Because some areas along the Rum River have been considerably developed, have or soon will have public sewer and water available, and because the Wild and Scenic Rivers Act states that management plans shall be prepared "with no unreasonable restrictions upon compatible, preexisting, economic uses of particular tracts of land ...", the following areas are exempted from the provisions of part 6105.1440, subpart 1, item A. Within the boundaries of the municipalities, at the time of designation, of Onamia, Milaca, Princeton, Cambridge, Isanti, Anoka, Saint Francis (that portion located in the S 1/2 of Section 29, T34N-R24W, west of river only; Section 32, T34N-R24W; and the N 1/2 of Section 5, T33N-R24W) and Ramsey (that portion located in the S 1/2 Section 19, T32N-R24W; and Sections 25, 36, plus the S 1/2 of Section 24, T32N-R23W). These areas shall be considered urban areas and the following regulations shall apply within the wild, scenic, or recreational land use districts of these areas, regardless of the classification of the river, as follows: parts 6105.0010 to 6105.0070; 6105.0100, subpart 3, items A, B, C, D, F, and G; and 6105.0150 (within the building setback areas required in urban areas); parts 6105.0160, subparts 1, 2, and 5; 6105.0190; 6105.0200; part 6105.0210 (where certain terms are not defined in parts 6105.0010 to 6105.0070); part 6120.3300, subparts 2 and 3 (For recreational development waters); part 6120.3300, subpart 4, item C (For recreational development waters); parts 6120.3500 and 6120.3800; and 6120.3900, subparts 2 and 4.
- Subp. 5. Bridges. The proposed bridges across the Rum River located at about Section 25, T 32 N-R 25 W and at about Sections 13 and 24, T 32 N-R 25 W (also referred to as the Anoka County Road No. 20 and No. 57 bridge proposals) and the three proposed bridge crossings for U.S. Highway No. 169 in Mille Lacs County shall be considered preexisting uses of riverside lands, because they have been included in existing long-range thoroughfare plans for the area or environmental impact statements have been finalized. However, any development of these bridges shall comply with the construction and permit requirements of parts 6105.0190 and 6105.0200. In addition, reconstruction, replacement, or upgrading of existing bridge crossings shall be considered in compliance with the policy of the management plan when the procedures of parts 6105.0190 to 6105.0200 are followed.
- Subp. 6. Substandard structures. Replacement of substandard structures may be allowed, limited, or prohibited by the local ordinance.

Statutory Authority: MS s 104.35

6105.1450 LAND ACQUISITION.

Subpart 1. Priority areas. The commissioner of the Department of Natural Resources hereby adopts the fee title and scenic easement lands, as identified in the fee title descriptions and scenic easement descriptions in parts 6105.1490 and 6105.1500, as priority areas for these types of acquisition:

A. Fee title acquisition is recommended in those areas where recreation-

6105.1450 WILD, SCENIC, AND RECREATIONAL RIVERS

al sites are needed, and to consolidate existing blocks of public ownership, as identified in the fee title descriptions in part 6105.1500.

- B. Scenic easement acquisition is recommended in those areas having outstanding scenic, natural, or similar values as identified in the scenic easement descriptions in part 6105.1490.
- C. Because acquisition of lands or interests in land is from willing sellers at market value, some lands recommended for scenic easement acquisition may be purchased in fee title and some lands recommended for fee title acquisition may be purchased as scenic easements. These changes from the recommended acquisition can be done only with the mutual agreement by and between the state of Minnesota and the landowner(s). Furthermore, additional land or interests in land other than those recommended may be purchased within the land use districts to further the policies established in Minnesota Statutes, section 104.32 and the management plan.
- D. Other forms of acquisition such as use easements or leases, may be substituted for the recommended acquisition or used to acquire interests in other lands within the land use districts, when such purchases further the policies of this plan and Minnesota Statutes, section 104.32.
- Subp. 2. Funds for acquisition. Land or interests in land recommended to be acquired in the plan will be acquired from willing sellers when funds are available for such purposes as provided for in Minnesota Statutes, section 104.37.
- Subp. 3. Land exchange. Whenever feasible, land will be exchanged in a manner prescribed by state law to acquire land in the land use districts. Land will not be exchanged, however, if such exchanges would adversely affect this or other Department of Natural Resources (DNR) management programs.
- Subp. 4. Islands. All islands acquired by or transferred to the DNR shall be managed in a manner consistent with policy established in the Minnesota Wild and Scenic Rivers Act and this management plan.

Statutory Authority: MS s 104.35

6105.1460 RECREATION MANAGEMENT.

- Subpart 1. Policy. As provided for in this management plan, the recreation management policy is to provide for the orderly use of public lands and waters within the wild, scenic, and recreational river land use districts. The development of selected land- and river-oriented recreational facilities and the maintenance of these will help protect the rights of private landowners, ensure quietude, prohibit trespassing, and maintain the essential quality of wild and scenic river land use districts, as provided for in part 6105.0210, subpart 1. A specific recreation management policy shall be the enforcement of the statutes and regulations pertaining to littering (Minnesota Statutes, section 609.68 and part 6105.0210, subpart 2) and the promotion and advertising of a carry-in, carry-out philosophy, that is, for river users to take their trash home with them.
- Subp. 2. Regulated use. The recreational use of the Rum wild, scenic, and recreational river and adjacent state lands will be regulated when and where considered necessary by the commissioner to ensure that the use does not adversely affect the values which qualified the river for designation.
- Subp. 3. Design specifications. As provided for in part 6105.0100, subpart 3 and the management plan, the development of public or private recreational facilities within the wild, scenic, and recreational river land use districts shall conform to the design specification guidelines shown in 1 S.R. 365 and 366 and the management plan.
 - Subp. 4. Priority areas. Priority areas for recreational development include:
- A. Certain privately owned lands, which may be acquired by the DNR from willing sellers. The proposed lands and proposed uses of these lands are shown in the fee title descriptions in part 6105.1500. The exact locations of these

sites may vary, depending on the availability of willing sellers, however, the total numbers of priority sites shall remain constant.

B. Certain publicly owned lands should be developed for certain recreational uses as follows:

Location of Site	Recommended Facilities	Governmental Unit Involved
T 41 N-R 26 W, Sec. 6	Portage, access, rest area	Department of Transportation
T 40 N-R 27 W, Sec. 26	Rest areas, access, campsite, other open space recreational uses	DNR, DOT or Mille Lacs County
T 38 N-R 27 W, Sec. 26	Access, portage, other open space recreational uses	City of Milaca
T 36 N-R 23 W, Sec. 32	Campsite, other open space recreational uses	City of Cambridge
T 34 N-R 24 W, Sec. 32	Access, campground, campsite, portage, rest area and other open space recreational uses	Anoka County
T 33 N-R 24 W, Sec. 19	Rest area, access	Anoka County
T 33 N-R 24 W, Sec. 31 & T 32 N-R 24 W, Sec. 6	Campground, campsite, access, rest area and other open space recreational uses	Anoka County

- Subp. 5. Maintenance funds. The Division of Parks and Recreation shall allocate funds for maintenance of DNR recreational facilities within the Rum River land use districts from the department's river development and maintenance account.
- Subp. 6. Distribution of responsibilities. The DNR's enforcement division shall discuss with the local units of government the delineation of responsibilities for the enforcement of wild, scenic, and recreational river user regulations in part 6105.0210. The division of enforcement shall also take appropriate action, within the limits of available funding and personnel, to insure expeditious enforcement of wild, scenic, and recreational river user regulations.
- Subp. 7. Snowmobiles. Snowmobile use on lands in the wild, scenic, and recreational land use district shall be allowed:
- A. on private lands, only with the permission of the appropriate landowners; and
 - B. on public trails specifically designated for snowmobile use.
- Subp. 8. Use study. The Division of Parks and Recreation of the DNR shall arrange for a recreational use study of the Rum River, when funds are appropriated for such a purpose.
 - Subp. 9. Recreational development. Any recreational development proposed

6105.1460 WILD, SCENIC, AND RECREATIONAL RIVERS

in Mille Lacs Kathio State Park shall not be subject to the provisions of part 6105.1440, subpart 4, item E or 6105.1460, subpart 4 but shall comply with the terms of any plan approved in accordance with the Outdoor Recreation Act.

Statutory Authority: MS s 104.35

6105.1470 ADMINISTRATION OF MANAGEMENT PLAN.

Subpart 1. Mille Lacs County. Mille Lacs County shall enact or amend such ordinances and maps as necessary to:

- A. establish the wild, scenic, and recreational river land use districts in Mille Lacs County according to part 6105.1430, to include the lands identified in the land use district descriptions in part 6105.1480; and
- B. conform to the provisions of parts 6105.0010 to 6105.0250 and this management plan, as applicable.
- Subp. 2. Sherburne and Isanti counties. Sherburne and Isanti counties shall enact or amend such ordinances and maps as necessary to:
- A. establish the scenic river land use district in Sherburne and Isanti counties identified in the land use district descriptions in part 6105.1480; and
- B. conform to the provisions of parts 6105.0010 to 6105.0250 and this management plan, as applicable.
- Subp. 3. Anoka County. Anoka County shall enact or amend such ordinances and maps as necessary to:
- A. establish the scenic and recreational river land use districts in Anoka County according to part 6105.1430, to include lands identified in the land use district descriptions in part 6105.1480; and
- B. conform to the provisions of parts 6105.0010 to 6105.0250 and this management plan, as applicable.
- Subp. 4. Certain municipalities. The municipalities which are listed in part 6105.1440, subpart 4, item G as urban areas shall enact or amend such ordinances and maps as necessary to establish the land use district as identified in the land use district descriptions in part 6105.1480 and conform to the provisions required in part 6105.1440, subpart 4, item G.
- Subp. 5. Saint Francis, Ramsey, and Andover. The municipalities of Saint Francis (all, except the S 1/2 of Section 29, T 34 N-R 24 W, west of river only; Section 32, T 34 N-R 24 W; and the N 1/2 of Section 5, T 33 N-R 24 W), Ramsey (all, except the S 1/2 of Section 19, T 32 N-R 24 W; and Sections 25, 36 and the S 1/2 of Section 24, T 32 N-R 23 W) and Andover shall enact or amend such ordinances and maps as necessary to:
- A. establish the scenic river land use district in each municipality according to part 6105.1430, to include lands identified in the land use district descriptions in part 6105.1480 for each; and
- B. conform to the provisions of parts 6105.0010 to 6105.0250, and this management plan.
- Subp. 6. More restrictive rules. Any of the involved counties or cities may retain or adopt regulations which are more restrictive than those required by this plan.
- Subp. 7. Departmental assistance. The DNR shall assist local units of government in implementing parts 6105.0010 to 6105.0250 and this management plan, in accordance with the provisions of Minnesota Statutes, section 104.36.
- Subp. 8. District boundaries. The DNR shall delineate the land use district boundaries on the appropriate zoning maps for the affected local units of government.

Statutory Authority: MS s 104.35

6105.1480 LAND USE DISTRICT DESCRIPTIONS STARTING FROM MILE 145.7 AT OGECHIE LAKE SPILLWAY.

Subpart 1. T 42 N - R 27 W. The land use district descriptions and acreages for T 42 N - R 27 W in Mille Lacs County are as follows:

	Section 8 Government Lot 4	Within 300 feet of the normal	16.50
	SW 1/4 of SE 1/4	high-water mark only SW of road only	16.52 16.00
B.	Section 15		
	W 1/2 of SW 1/4	W. 1 . 200 C . C	80.00
	Government Lot 3	Within 300 feet of river only on S side of river	24.60
	Government Lot 2	Within 300 feet of normal high-water mark only	26.24
C.	Section 16		
	S 1/2 of N 1/2 of		40.00
	NW 1/4		40.00
	S 1/2 of NW 1/4 N 1/2 of N 1/2 of		80.00
	SW 1/4		40.00
	SW 1/4 of NE 1/4		40.00
	S 1/2 of SE 1/4 of		40.00
	NE 1/4		20.00
	N 1/2 of SE 1/4		80.00
	N 1/2 of SW 1/4 of		
	SE 1/4		20.00
	SE 1/4 of SE 1/4		40.00
D.			160.00
	NE 1/4		160.00
E.	Section 22		
	NW 1/4 of NW 1/4		40.00
	Government Lot 4	Within 300 feet of normal	
		high-water mark	12.00
F.	Section 23	W	
	Government Lot 1	Within 300 feet of normal	(00
		high-water mark only	6.90
G.	Section 24	•	
	Government Lot 2	Within 300 feet of normal	
		high-water mark only	14.00
	Government Lot 3	Within 300 feet of normal	
		high-water mark only	8.00
	Government Lot 1		22.40
	Government Lot 4 S 1/2 of NE 1/4		41.60
	S 1/2 of NE 1/4 SE 1/4		80.00 160.00
		V The land was district descriptions	
for 7	Γ 42 N - R 26 W in Mille	V. The land use district descriptions at Lacs County are as follows:	ma acreages
A.	Section 19		(0.44
	Government Lot 3		60.66

59.90

Government Lot 4

6105.1480 WILD, SCENIC, AND RECREATIONAL RIVERS

B.	Section 30 Government Lot 1 Government Lot 2	Within 300 feet of no high-water mark only	ormal	51.10 5.00
for TA.	Subp. 3. T 41 N - R 26 W. 41 N - R 26 W in Mille I Section 5 W 1/2 of SW 1/4	The land use district (ows:	l acreages
В.	Section 6 NW 1/4	Within 300 feet of no	ormal	80.00
. •	N 1/2 of NE 1/4	high-water mark only Within 300 feet of no high-water mark only	ormal y	7.00
C	S 1/2 of NE 1/4 NE 1/4 of SE 1/4 Section 7	W of U.S. highway 1	69 only	76.00 40.00
	E 1/2 of SE 1/4 of NE 1/4 NE 1/4 of SE 1/4 S 1/2 of SE 1/4			20.00 40.00 80.00
	Section 8 W 1/2 of NW 1/4 W 1/2 of E 1/2 of SW 1/4 W 1/2 of SW 1/4			80.00 40.00 80.00
E .	Section 18 NE 1/4 SE 1/4		250	160.00 160.00
F.	Section 19 NE 1/4 E 1/2 of SE 1/4			160.00 80.00
G.	Section 20 W 1/2 of SW 1/4	*	e e e e e e e e e e e e e e e e e e e	80.00
н.	Section 29 NW 1/4 of NW 1/4 S 1/2 of NW 1/4 SW 1/4		*	40.00 80.00 160.00
I.	Section 30 NE 1/4 of NE 1/4			40.00
J. ,	Section 32 N 1/2 of NW 1/4 E 1/2 of SW 1/4 of NW 1/4 SE 1/4 of NW 1/4 NE 1/4			80.00 20.00 40.00 160.00
K.	Section 33 SW 1/4 of NW 1/4		in the second of	40.00

	NW 1/4 of SW 1/4	40.00
	W 1/2 of NE 1/4 of	
	SW 1/4	20.00
	S 1/2 of SW 1/4	80.00
C 7	Subp. 4. T 40 N - R 27 W. The land use district descriptions and	acreages
A.	Γ 40 N - R 27 W in Mille Lacs County are as follows: Section 12	
Λ.	S 1/2 of NE 1/4 of	
	NE 1/4	20.00
	S 1/2 of NE 1/4	80.00
	N 1/2 of NE 1/4 of	20.00
	SE 1/4 NW 1/4 of SE 1/4	20.00 40.00
	SE 1/4 of NW 1/4	40.00
	S 1/2 of SW 1/4 of	40.00
	NW 1/4	20.00
	SW 1/4	160.00
	6-4-12	
В.	Section 13 NW 1/4	160.00
	SW 1/4	160.00
		100.00
C.	Section 24	
	NW 1/4	160.00
	SW 1/4	160.00
D.	Section 25	
	NW 1/4	160.00
	N 1/2 of SW 1/4	80.00
	N 1/2 of SW 1/4 of	20.00
	SW 1/4	20.00
E.	Section 26	
	SE 1/4	160.00
	SE 1/4 of SW 1/4	40.00
F.	Section 35	
1.	W 1/2 of SE 1/4	80.00
	E 1/2 of SW 1/4	80.00
	W 1/2 of NE 1/4	80.00
	E 1/2 of NW 1/4	80.00
C	Subp. 5. T 40 N - R 26 W. The land use district descriptions and	acreages
for I	7 40 N - R 26 W in Mille Lacs County are as follows: Section 6	·
A.	Government Lot 2	
	(W 1/2)	24.90
В.	Section 7	40.00
	NE 1/4 of NW 1/4 W 1/2 of NW 1/4	40.00 39.00
	W 1/2 of SE 1/4 of	37.00
	NW 1/4	20.00
	Subp. 6. T 39 N - R 27 W. The land use district descriptions and	acreages
for T	1 39 N - R 27 W in Mille Lacs County are as follows:	
Α.	Section 2	40.00
	NW 1/4 of SW 1/4	40.00

6105	6105.1480 WILD, SCENIC, AND RECREATIONAL RIVERS		5428
	S 1/2 of NW 1/4 N 1/2 of NW 1/4 SW 1/4 of NE 1/4 NW 1/4 of NE 1/4		80.00 57.39 40.00 27.85
В.	Section 3 SE 1/4 S 1/2 of NE 1/4 NE 1/4 of NE 1/4		160.00 80.00 29.10
C. '	Section 10 E 1/2		320.00
D.	Section 11 W 1/2 of SW 1/4 of SW 1/4		20.00
E.	Section 14 W 1/2 of NW 1/4 of NW 1/4 W 1/2 of SW 1/4 of NW 1/4		20.00 20.00
F.	Section 15 E 1/2		320.00
G.	Section 22 E 1/2	·	320.00
H.	Section 26 SW 1/4 SW 1/4 of SE 1/4 SE 1/4 of NW 1/4 W 1/2 of NW 1/4		160.00 40.00 40.00 80.00
I.	Section 27 E 1/2 of NE 1/4	,	80.00
J.	Section 35 NE 1/4 NE 1/4 of NW 1/4 E 1/2 of SE 1/4 of NW 1/4		160.00 40.00 20.00
	SE 1/4 NE 1/4 of NE 1/4 of SW 1/4		160.00 10.00
	S 1/2 of NE 1/4 of SW 1/4 SE 1/4 of SW 1/4		20.00 40.00
for T	Subp. 7. T 38 N - R 27 V	V. The land use district descriptions and Lacs County are as follows:	d acreages
A.	Section 1 SW 1/4 of NW 1/4 W 1/2 of SW 1/4	:	40.00 80:00
В.	Section 2 E 1/2 of SE 1/4		80.00

5429	WILD, SCENIC	C, AND RECREATIONAL RIVERS 6	105.1480
٠	SE 1/4 of NW 1/4 S 1/2 of NE 1/4 NE 1/4 of NW 1/4 NW 1/4 of NE 1/4 NE 1/4 of NE 1/4		40.00 80.00 41.98 41.68 41.37
C.	Section 11 SE 1/4 S 1/2 of NE 1/4 NE 1/4 of NE 1/4	* .	160.00 80.00 40.00
D. ,	Section 12 W 1/2 of NW 1/4 NW 1/4 of NW 1/4 of SW 1/4		80.00 10.00
	Section 13 SW 1/4 of SW 1/4		40.00
F.	Section 14 NW 1/4 of NE 1/4 W 1/2 of NE 1/4 of NE 1/4		40.00 20.00
•	SW 1/4 of NE 1/4	•	40.00
	NW 1/4 of SE 1/4 SW 1/4 of SE 1/4		40.00 40.00
	SE 1/4 of SE 1/4	· .	40.00
	NE 1/4 of SW 1/4		40.00
_	E 1/2 of NW 1/4		80.00
G.	Section 23 E 1/2 of NE 1/4 E 1/2 of SW 1/4 of		80.00
	NE 1/4		20.00
٠.	E 1/2 of SE 1/4 E 1/2 of W 1/2 of		80.00
	SE 1/4		40.00
H.	Section 24 W 1/2 of NW 1/4 NW 1/4 of SW 1/4		80.00 40.00
I.	Section 25 W 1/2	Within 300 feet of Rum River only	8.00
J.	Section 26 E 1/2	Within 300 feet of Rum River only	84.85
K.	Section 35 NE 1/4 of NE 1/4	Within 300 feet of Rum River only	20.00
L.	Section 36 N 1/2	Within 300 feet of Rum River only	57.17

6105.1480 WILD, SCENIC, AND RECREATIONAL RIVERS	5430
E 1/2 of NE 1/4 of SW 1/4 N 1/2 of SE 1/4 SE 1/4 of SE 1/4 SW 1/4 of SE 1/4 E of U.S. Hwy 169 only Subp. 8. T 37 N - R 27 W. The land use district description and T 37 N - R 27 W in Mille Lacs County are as follows:	20.00 80.00 40.00 32.00 acreages for
Section 1 NE 1/4 of NE 1/4 SE 1/4 of NE 1/4 NW 1/4 of NE 1/4 E of U.S. Hwy 169 only Subp. 9. T 37 N - R 26 W. The land use district descriptions a for T 37 N - R 26 W in Mille Lacs County are as follows: A. Section 5	35.53 40.00 12.00 and acreages
W 1/2 of NE 1/4 of SW 1/4 SE 1/4 of SW 1/4 NW 1/4 of SW 1/4 SW 1/4 of SW 1/4 SW 1/4 of NW 1/4	20.00 40.00 40.00 40.00 40.00
B. Section 6 NE 1/4 of NE 1/4 NW 1/4 of NE 1/4 S 1/2 of NE 1/4 E 1/2 of SE 1/4 W 1/2 of NW 1/4 NE 1/4 of NW 1/4 SE 1/4 of NW 1/4 N 1/2 of NW 1/4 of SW 1/4 N 1/2 of NE 1/4 of SW 1/4 N 1/2 of NW 1/4 of SW 1/4 N 1/2 of NW 1/4 of SE 1/4	37.96 37.36 80.00 80.00 54.48 36.76 40.00 15.92 20.00
C. Section 7 E 1/2 of NE 1/4 E 1/2 of SE 1/4	80.00 80.00
D. Section 8 W 1/2 of NW 1/4 S 1/2 of SE 1/4 of NW 1/4 SW 1/4 S 1/2 of S 1/2 of NE 1/4 SE 1/4	80.00 20.00 160.00 40.00 160.00
E. Section 9 S 1/2 of SW 1/4 of NW 1/4 W 1/2 of SW 1/4 SE 1/4 of SW 1/4	20.00 80.00 40.00
F. Section 15 S 1/2 of NW 1/4 of	

	SW 1/4 SW 1/4 of SW 1/4		100	20.00 40.00
G. .	Section 16 NW 1/4 of NE 1/4 NW 1/4 of SE 1/4 o	f		40.00
t. r	NE 1/4 S 1/2 of SE 1/4 of	1		10.00
er ⁱ	NE 1/4 SW 1/4 of NE 1/4			20.00 40.00
	SE 1/4 NE 1/4 of NW 1/4 of NW 1/4 of NW 1/4	of		160.00
	NW 1/4 E 1/2 of NW 1/4		• • • • • • • • • • • • • • • • • • • •	10.00 80.00
H.	Section 21 N 1/2 of NE 1/4			80.00
	SE 1/4 of NE 1/4 NE 1/4 of SE 1/4			40.00 40.00
I.	Section 22			. '
	S 1/2 of SW 1/4 of NE 1/4		•	20.00
	W 1/2 of SE 1/4 SW 1/4 of NE 1/4 o	f		80.00
	SE 1/4 W 1/2 of SE 1/4 of SE 1/4			10.00 20.00
	SW 1/4 W 1/2 of NW 1/4			160.00 80.00
	SE 1/4 of NW 1/4			40.00
J.	Section 26 .NW 1/4 of NW 1/4		;	40.00
	NW 1/4 of SW 1/4 SW 1/4 of NW 1/4	NW of road NW of road	· · · · · · · · · · · · · · · · · · ·	20.00 34.00
K.	Section 27 NE 1/4		•	160.00
-	SE 1/4	* *		160.00
L.	NE 1/4			160.00
•	SE 1/4 E 1/2 of NW 1/4			160.00 80.00
		26 W. The land use distraction of the lacs County are as the lacs County are as the lace of the lace		d acreages
Α.	NE 1/4 of NE 1/4 NW 1/4 of NE 1/4			45.93 45.68
	SW 1/4 of NE 1/4 NE 1/4 of NW 1/4			40.00 45.43
:	SE 1/4 of NW 1/4 SW 1/4 of NW 1/4			40.00 40.00
В.	SW 1/4 Section 4			160.00

6105.1480 WILD, SCENIC, AND RECREATIONAL RIVERS			S 5432
	. SE 1/4 of SE 1/4	SE of road	3.00
C.	Section 9 E 1/2 of NE 1/4 E 1/2 of SE 1/4	·.,	80.00 80.00
D.	Section 10 W 1/2 of NW 1/4 W 1/2 of SW 1/4		80.00 80.00
E.	Section 15 W 1/2 of NW 1/4 W 1/2 of SW 1/4		80.00 80.00
	Section 16 S 1/2 of NE 1/4 NE 1/4 of NE 1/4 E 1/2 of NW 1/4 of NE 1/4 N 1/2 of SE 1/4 SE 1/4 of SE 1/4 E 1/2 of SW 1/4 of SE 1/4		80.00 40.00 20.00 80.00 40.00 20.00
G.	Section 21 E 1/2 of NE 1/4	, ·	80.00
Н.	Section 22 S 1/2 of NW 1/4 NW 1/4 of NW 1/4 SW 1/4		80.00 40.00 160.00
I.	Section 27 W 1/2 of NW 1/4 W 1/2 of NE 1/4 of NW 1/4 W 1/2 of SE 1/4 of NW 1/4 NE 1/4 of SW 1/4 W 1/2 of SW 1/4	W of road W of road NW of road	80.00 20.00 19.00 6.00 40.00
J.	Section 28 SE 1/4 of NE 1/4 E 1/2 of SE 1/4 SW 1/4 of NE 1/4 W 1/2 of SE 1/4	S and E of streets nearest river E of 5th Avenue only	40.00 80.00 8.00 20.00
K.		E of streets nearest river E of 5th Avenue only	80.00 10.00 6.00 40.00
L.	Section 34 SW 1/4 of NW 1/4 of		

5433	WILD, SCENIC, AND RECREATIONAL RIVER	C (102 1 400
J433	WILD, SCENIC, AND RECREATIONAL RIVER	.5 DIU5.148U

	NW 1/4		10.00
٠, ١	SW 1/4 of NW 1/4	• •	40.00
	SW 1/4 of SE 1/4 of		
	∵NW 1/4		10.00
	W 1/2 of NE 1/4 of	. 1	10.00
	SW 1/4		20.00
			20.00
	W 1/2 of SW 1/4		80.00
٠.	SE 1/4 of SW 1/4		40.00
	W 1/2 of SW 1/4 of	'	
•	· .SE 1/4		20.00
	Subp. 11. T 35 N - R 26	W. The land use district descriptions a	nd acreages
		burne County are as follows:	
A.			
•	S 1/2 of SW 1/4		80.00
	S 1/2 of NW 1/4 of	•	80.00
			20.00
	SW 1/4		20.00
	SW 1/4 of NE 1/4 of		
	SW 1/4		10.00
	S 1/2 of SW 1/4 of		
	SE 1/4	•	20.00
	SE 1/4 of SE 1/4		40.00
	SE 1/4 of NE 1/4 of		
	SE 1/4		10.00
		,	10.00
В.	Section 2		•
D.	S 1/2 of SE 1/4		80.00
	S 1/2 of NW 1/4 of		80.00
			20.00
	SW 1/4		20.00
	S 1/2 of SW 1/4		80.00
_	-		
C.	Section 3	•	
	W 1/2 of NW 1/4 of	• •	
	NE 1/4		19.34
	SW 1/4 of NE 1/4		40.00
	S 1/2 of NW 1/4		80.00
	NW 1/4 of NW 1/4		39.67
	NE 1/4 of NW 1/4	•	39.17
	E 1/2 of SE 1/4 of		37.17
	SW 1/4		20.00
	NE 1/4 of SW 1/4		
		•	40.00
	SE 1/4		160.00
F	Santian 4	• •	
D.	Section 4		•
, ,	E 1/2 of NE 1/4 of		•
	NE 1/4		19.18
			•
	Section 10		
	NE 1/4 of NE 1/4	'.	40.00
		:	
F.	Section 11		
	NW 1/4		160.00
	N 1/2 of NE 1/4	•	80.00
	N 1/2 of SW 1/4 of	•	00.00
	NE 1/4		20.00
•	. 140 1/4		20.00
Ć.	Spetian 12		
G.	Section 12		, 60.00
•	N 1/2 of NW 1/4		80.00

6105	3.1480 WILD, SCENIC	, AND RECREATIONAL RIVERS	5434
	N 1/2 of NE 1/4 SE 1/4 of NE 1/4 N 1/2 of SE 1/4 of		80.00 40.00
	NE 1/4	·	20.00
		5 W. The land use district descriptions an nti County are as follows:	nd acreages
A.		nti County are as ionows.	
	SW 1/4		160.00
	W 1/2 of SW 1/4		80.00
	S 1/2 of NW 1/4 S 1/2 of NE 1/4	-	80.00 80.00
	NW 1/4 of NW 1/4		43.49
	NE 1/4 of NW 1/4	•	43.46
	NW 1/4 of NE 1/4	•	43.21
	NE 1/4 of NE 1/4	·	43.11
В.	Section 5 NW 1/4 of SW 1/4		40.00
	SW 1/4 of SW 1/4		40.00 40.00
	SE 1/4 of SW 1/4		40.00
	SW 1/4 of SE 1/4	;-	40.00
C.	Section 6	,	
	W 1/2 of SW 1/4		80.00
	SE 1/4 E 1/2 of SW 1/4		160.00 80.00
_		·	. 60.00
D.	Section 7 W 1/2 of NW 1/4		48.04
	NE 1/4 of NW 1/4		40.00
	NE 1/4 of NE 1/4		40.00
	SE 1/4 of NE 1/4		40.00
E.	Section 8		. 220.00
	N 1/2		320.00
F.	Section 9		4
	NW 1/4	S of road only	156.00
	NW 1/4 of SW 1/4 E 1/2 of SW 1/4		40.00 80.00
	SW 1/4 of NE 1/4	. '	40.00
	S 1/2 of SE 1/4 of		
	NE 1/4		20.00
	SE 1/4	•	160.00
G.	Section 10 SW 1/4		160.00
	S 1/2 of SE 1/4	:	80.00
	S 1/2 of NE 1/4 of SE 1/4		20.00
Н.	Section 11		_0.00
п.	NW 1/4		160.00
	SW 1/4		160.00
	NE 1/4 N 1/2 of SE 1/4		160.00
	SW 1/4 of SE 1/4		80.00 40.00

5435 WILD, SCENIC, AND RECREATIONAL RIVERS 6105.1480

I.	Section 12		
1.	NW 1/4 N 1/2 of SW 1/4 of	·	160.00
	NE 1/4		20.00
,	NW 1/4 of NE 1/4		40.00
	NW 1/4 of SW 1/4		40.00
J.	Section 14		
	NW 1/4 of NW 1/4		40.00
K.	Section 15	·*	
М.	N 1/2 of NW 1/4	N of Hwy 5 only	70.00
	NW 1/4 of NE 1/4	14 Of 11wy 5 Omy	40.00
	NE 1/4 of NE 1/4		40.00
	1121,7011121,7	•	40.00
L.	Section 16		•
	N 1/2 of NE 1/4 of		
	NE 1/4	N of Hwy 5 only	10.00
S	Subp. 13. T 36 N - R 25 W. T	he land use district description and a	creage for
T 36	N - R 25 W in Isanti Coun	ty are as follows:	_
	Section 36	C - CII - 20 - 4 E - C	
	. SE 1/4	S of Hwy 39 and E of Hwy 47 only	42.00
	Sub- 14 T 26 N. D 24 W.		42.00
for T	36 N - R 24 W in Isanti Co	The land use district descriptions and	a acreages
A.	Section 13	duity are as follows.	
	SW 1/4 of NW 1/4		40.00
	Government Lot 1		26.64
	Government Lot 2		39.78
	Government Lot 3	•	31.55
	Government Lot 4		52.41
D	Section 14		
В.	Section 14 S 1/2 of NE 1/4		80.00
	SE 1/4 of SW 1/4	•	40.00
	Government Lot 1		56.17
	Government Lot 2	,	49.06
	Government Lot 3		44.70
C.	Section 22		
	S 1/2 of NE 1/4		80.00
	Government Lot 1		56.65
;	Government Lot 2		45.90
	Government Lot 3 Government Lot 4	•	.78 47.19
	Government Lot 4	•	47.19
D.	Section 23		
	Government Lot 1		23.86
	Government Lot 2	₹	38.13
	Government Lot 3	4.1 · · · · · · · · · · · · · · · · · · ·	41.47
	Government Lot 4		29.71
•	Government Lot 5		39.28
	Government Lot 6		55.33
	Government Lot 7		54.49
•	Government Lot 8 SW 1/4 of SW 1/4		34.80
	NW 1/4 of NW 1/4		40.00 40.00
	14 44 1/7 OI 14 44 1/4		40.00

6105	.1480 WILD, SCENIC, A	ND RECREATIONAL RIVERS	5436
	SE 1/4 of NE 1/4		40.00
E.	Section 24 E 1/2 of NW 1/4 of NW 1/4 SE 1/4 of NW 1/4 Government Lot 1 Government Lot 2 Government Lot 3 Government Lot 4 Government Lot 5		20.00 40.00 37.36 23.44 51.86 45.18 32.53
F.	Section 26 NW 1/4 of NW 1/4		40.00
G,	Section 27 NE 1/4 of NW 1/4 Government Lot 1 Government Lot 2 Government Lot 3 Government Lot 4 Government Lot 5 Government Lot 6 Government Lot 7 Government Lot 7 Government Lot 8 N 1/2 of NE 1/4 of SW 1/4 SW 1/4 of NE 1/4 of SW 1/4 N 1/2 of NW 1/4 of SE 1/4 Government Lot 9		40.00 53.11 19.06 43.46 24.85 21.81 21.52 39.84 36.15 20.00 10.00 20.00 .35
H.	Section 28 SE 1/4 of SE 1/4 NW 1/4 of SW 1/4 Government Lot 1 Government Lot 2 Government Lot 3 Government Lot 4 Government Lot 5 Government Lot 6 Government Lot 7 SE 1/4 of NE 1/4 S 1/2 of S 1/2 of NW 1/4		40.00 40.00 13.31 50.11 51.46 29.77 31.25 25.57 21.95 40.00
I.	Section 29 Government Lot 1 Government Lot 2 Government Lot 6 Government Lot 7 Government Lot 3 Government Lot 4 Government Lot 5	Except N 20 Acres	41.16 23.66 40.02 33.05 26.31 18.43 18.29
J.	Section 30		•

5437	WILD, SCEN	IC, AND RECREATIONAL RIVERS	6105.1480
	SE 1/4 of SE 1/4		40.00
K.	Section 31 NW 1/4 of NW 1/4 Government Lot 4 Government Lot 2 Government Lot 3 Government Lot 6 Government Lot 7 Government Lot 8 Government Lot 1 Government Lot 5 Government Lot 5 Government Lot 9 SE 1/4 of SW 1/4 NW 1/4 of SE 1/4	NW of road only	38.20 53.45 25.88 40.82 48.21 41.19 34.78 36.24 39.06 51.68 40.00 4.00
L.	Section 32 NE 1/4 of NE 1/4 NW 1/4 of NE 1/4 Government Lot 2 Government Lot 1		40.00 40.00 39.42 39.73
M.	Section 33 NW 1/4 of NW 1/4		40.00
for T A.	36 N - R 23 W in Isanti	V. The land use district descriptions and County are as follows:	39.11 20.26 21.22 37.63 28.51
В.	Section 8 S 1/2 of SE 1/4 of NW 1/4 S 1/2 of SW 1/4 of NE 1/4 Government Lot 1 Government Lot 2 Government Lot 3 Government Lot 4 Government Lot 5		20.00 20.00 32.58 53.76 41.37 38.85 47.51
C.	Section 17 Government Lot 1 Government Lot 2 Government Lot 3 Government Lot 4 Government Lot 5 Government Lot 6 Government Lot 7 Government Lot 8 Government Lot 9 Government Lot 10 SW 1/4 of NE 1/4		41.08 36.77 57.49 27.04 25.00 6.35 52.54 26.73 23.90 9.42 40.00

6105.1480 WILD, SCENIC, AND RECREATIONAL RIVERS		5438
NW 1/4 of SE 1/4 SW 1/4 of SE 1/4		40.00 40.00
Section 18 Government Lot 1 Government Lot 2 Government Lot 3 Government Lot 4 Government Lot 5 Government Lot 6 Government Lot 7 Government Lot 8 Government Lot 9 Government Lot 10 Government Lot 11 SW 1/4 of SE 1/4 SW 1/4 of NE 1/4 NW 1/4 of NE 1/4 NW 1/4 of NE 1/4 NW 1/4 of NW 1/4 SW 1/4 of NW 1/4 Government Lot 12		32.85 36.36 37.18 .42 38.20 39.83 40.56 36.66 32.67 29.68 32.52 40.00 40.00 40.00 40.00 40.30 40.50 3.82
Section 19 Government Lot 1 Government Lot 2 NE 1/4 of NW 1/4		10.63 22.64 40.00
Section 20 Government Lot 1 Government Lot 2 Government Lot 3 Government Lot 4 Government Lot 5 Government Lot 6 Government Lot 7 Government Lot 7 Government Lot 8 Government Lot 9 Government Lot 10 NW 1/4 of NE 1/4 SW 1/4 of NW 1/4 NW 1/4 of SW 1/4 SW 1/4 of SW 1/4 W 1/2 of NE 1/4 of SE 1/4	Except E 20 acres	2.83 30.15 38.31 54.90 16.81 13.38 37.50 43.62 24.45 32.91 40.00 40.00 40.00 40.00
Section 29 NW 1/4 of NW 1/4 Government Lot 1 Government Lot 2 Government Lot 3 Government Lot 4 Government Lot 5	Except E 40 acres Excluding that part within the city of Cambridge (as of January 1977) Excluding that part within the city of Cambridge (as of January 1977) Excluding that part within	40.00 .69 19.54 35.12 31.08
	NW 1/4 of SE 1/4 SW 1/4 of SE 1/4 Section 18 Government Lot 1 Government Lot 2 Government Lot 3 Government Lot 4 Government Lot 5 Government Lot 6 Government Lot 7 Government Lot 9 Government Lot 10 Government Lot 11 SW 1/4 of SE 1/4 SW 1/4 of NE 1/4 NW 1/4 of NE 1/4 NW 1/4 of NW 1/4 Government Lot 12 Section 19 Government Lot 1 Government Lot 1 Government Lot 1 Government Lot 2 NE 1/4 of NW 1/4 Government Lot 2 NE 1/4 of NW 1/4 Section 20 Government Lot 3 Government Lot 4 Government Lot 5 Government Lot 5 Government Lot 6 Government Lot 7 Government Lot 7 Government Lot 8 Government Lot 9 Government Lot 9 Government Lot 9 Government Lot 10 NW 1/4 of NW 1/4 NW 1/4 of NW 1/4 SW 1/4 of NW 1/4 NW 1/4 of SW 1/4 SW 1/4 of NW 1/4 Government Lot 1 Government Lot 2 Government Lot 2 Government Lot 3	NW 1/4 of SE 1/4 Section 18 Government Lot 1 Government Lot 2 Government Lot 3 Government Lot 5 Government Lot 6 Government Lot 7 Government Lot 8 Government Lot 10 Government Lot 10 Government Lot 11 SW 1/4 of SE 1/4 SW 1/4 of NE 1/4 NW 1/4 of NE 1/4 NW 1/4 of NW 1/4 Government Lot 1 Government Lot 2 NE 1/4 of NW 1/4 Section 20 Government Lot 3 Government Lot 4 Government Lot 5 Government Lot 6 Government Lot 7 Government Lot 9 Government Lot 9 Government Lot 9 Government Lot 10 NW 1/4 of NW 1/4 NW 1/4 of NW 1/4 NW 1/4 of NW 1/4 NW 1/4 of SW 1/4 NW 1/4 of SW 1/4 Section 29 NW 1/4 of NW 1/4 Section 29 NW 1/4 of NW 1/4 Government Lot 1 Government Lot 1 Government Lot 2 Government Lot 2 Government Lot 3 Government Lot 1 Government Lot 9 Government Lot 1 Government Lot 3 Except E 40 acres Excluding that part within the city of Cambridge (as of January 1977) Excluding that part within the city of Cambridge (as of January 1977)

	the city of Cambridge	
w.	(as of January 1977)	20.63
Government Lot 6	3.4	47.09
Government Lot 7		26.18
Government Lot 8		50.52
Government Lot 9		28.43
W 1/2 of SW 1/4 of		
NE 1/4		20.00
H. Section 30		:
, E 1/2	E of CSAH 14 only	3.00
		•
I. Section 31		
E 1/2 of SE 1/4 of		
SE 1/4		20.00
NE 1/4 of SE 1/4	Within 300 feet of Rum River	
•	only	3.00
	* *	
J. Section 32		
Government Lot 1	Within 300 feet of the Rum	
G . T . 4	River only	8.95
Government Lot 2	Within 300 feet of the Rum	
	River only	8.95
Government Lot 3	Within 300 feet of the Rum	10.10
	River only	13.40
Government Lot 4	Within 300 feet of the Rum	0.05
O	River only	8.95
Government Lot 5	Within 300 feet of the Rum	00.50
C	River only	29.50
Government Lot 6	Within 300 feet of the Rum	
C	River only	14.50
Government Lot 7	Within 300 feet of the Rum	4.50
Corrommont Lat 9	River only	4.50
Government Lot 8	Within 300 feet of the Rum	10.00
Government Lot 9	River only Within 300 feet of the Rum	10.00
Government Lot 9	River only	9.50
Subn 16 T 35 N - P 23 W	The land use district descriptions an	
for T. 35 N - R 23 W in Isanti C	ounty are as follows:	u acreages
A. Section 5		
Government Lot 6		1.20
Government Lot 7		.45
Government Lot 4	•	37.00
Government Lot 5		36.75
Government Lot 3		1.30
W 1/2 of SW 1/4	N and W of East Rum River	
	Drive only	11.00
B. Section 6		
Government Lot 1	•	15.10
Government Lot 2	•	2.35
Government Lot 3		38.95
Government Lot 4	E of road only	30.40
Government Lot 5	E of road only	30.40
Government Lot 6	Except W 40 acres	26.40
C Santian 7		
C. Section 7		

6105	.1480 WILD, SCENIC,	AND RECREATIONAL RIVERS	5440
	Government Lot 1 Government Lot 2 Government Lot 3 Government Lot 4 Government Lot 5 Government Lot 6 Government Lot 7 Government Lot 8	Except E 40 acres Except E 20 acres W of Rum River Drive only W of Rum River Drive only Except W 40 acres Except W 20 acres Except W 40 acres	18.00 20.54 13.00 11.00 19.60 24.73 33.83 16.90
D.	Section 18 Government Lot 1 Government Lot 2 Government Lot 3 Government Lot 4 Government Lot 5 Government Lot 6 Government Lot 7 Government Lot 8 Government Lot 9	Except E 20 acres Except E 40 acres	33.50 33.00 34.80 20.25 53.40 38.40 49.15 21.70 5.90
E.	Section 19 Government Lot 1 Government Lot 2 Government Lot 3 W 1/2 of SW 1/4	Except E 20 acres	.10 19.95 60.85 61.65
F.	Section 30 Government Lot 1 Government Lot 2 Government Lot 3	Except E 40 acres Except E 40 acres	23.06 23.12 1.05
G. for T	Section 31 W 1/2 of NW 1/4 of NW 1/4 Subp. 17. T 35 N - R 24 T 35 N - R 24 W in Isan Section 13 S 1/2 of NE 1/4 of	W. The land use district descriptions ti County are as follows:	16.26 and acreages
	SE 1/4 Government Lot 1 Government Lot 2		20.00 26.43 7.66
В.	Government Lot 1 Government Lot 2 Government Lot 3 Government Lot 4 Government Lot 5 Government Lot 6 Government Lot 7	E of River Ridge Road only E of River Ridge Road only	42.22 27.35 12.79 16.67 6.21 54.78 28.42
C.	Section 25 Government Lot 1 Government Lot 2 Government Lot 3 Government Lot 4 Government Lot 5	E of River Ridge Road only E of River Ridge Road only	12.61 15.42 36.64 21.40 14.48

	Government Lot 6		′ 44.01
D.	Section 36 Government Lot 1 Government Lot 2 Government Lot 3 Government Lot 4 Government Lot 5 Government Lot 6 Government Lot 7 Government Lot 8 NE 1/4 of SE 1/4		56.05 41.59 46.92 33.74 41.56 30.90 31.74 19.83 40.00
for T	Subp. 18. T 34 N - R 24	W. The land use district descriptions at County are as follows:	
	Section 1 NW 1/4 of NW 1/4 NE 1/4 of NW 1/4 NW 1/4 of NE 1/4 S 1/2 of NW 1/4 W 1/2 of SW 1/4 NE 1/4 of SW 1/4	NW of road only	40.26 40.76 41.26 80.00 80.00 4.00
В.	Section 2 E 1/2 of NE 1/4 of SE 1/4 SE 1/4 of SE 1/4		20.00 40.00
C.	Section 10 E 1/2 of SE 1/4 of SE 1/4	SE of road only	5.00
D.	Section 11 NE 1/4 SE 1/4 of NW 1/4 N 1/2 of NW 1/4 of SE 1/4 SW 1/4		160.00 40.00 20.00 160.00
E.	Section 14 W 1/2 of NW 1/4 W 1/2 of SW 1/4	NW of road only	80.00 25.00
F.	Section 15 NE 1/4 of NE 1/4 SE 1/4 of NE 1/4 SE 1/4 E 1/2 of SW 1/4 SW 1/4 of SW 1/4		40.00 40.00 160.00 80.00 40.00
G.	Section 20 SE 1/4 of SE 1/4	SE of road only	12.00
H.	Section 21 E 1/2 of NE 1/4 NE 1/4 of SE 1/4 SW 1/4 of SE 1/4 NW 1/4 of SE 1/4	S of road only	80.00 40.00 40.00 30.00

610	5.1480 WILD, SCENIC, A	ND RECREATIONAL RIVERS	5442
	SW 1/4	S of road only	74.00
I.	Section 22 NW 1/4 of NW 1/4 NE 1/4 of NW 1/4 W 1/2 of SW 1/4 of		40.00 40.00
	NW 1/4 N 1/2 of NW 1/4 of	· · · · · ·	20.00
	T 34 N - R 24 W in Anoka	7. The land use district descriptions as County are as follows:	20.00 nd acreages
A.	N 1/2 of NE 1/4 of		
	NW 1/4 NW 1/4 of NW 1/4		20.00 40.00
В.	Section 29 S 1/2 of NE 1/4		80.00
	NE 1/4 of NE 1/4	CE of Dissals and Louis and	40.00
	NW 1/4 of NE 1/4 SE 1/4	SE of Riverbank Lane only	17.00 160.00
	SW 1/4	•	160.00
	S 1/2 of NW 1/4		80.00
	S 1/2 of N 1/2 of NW 1/4		40.00
C.			
	NW 1/4 of NW 1/4 NE 1/4 of NW 1/4	NE of road only	5.00 40.00
	SE 1/4 of NW 1/4		40.00
	SW 1/4 of NE 1/4		40.00
	W 1/2 of SE 1/4 of	NIX C 1 1	16.00
	NE 1/4 NW 1/4 of SE 1/4	NW of road only	16.00 40.00
	NE 1/4 of SE 1/4	W of road only	3.00
	E 1/2 of NE 1/4 of	,, 0, 1000 0111,	2.00
	SW 1/4	idal a 200 feet a financia ni	20.00
	S 1/2 of S 1/2	within 300 feet of Rum River only	21.21
	Subp. 20. T 33 N - R 24 W	The land use district descriptions as	
for 7	Γ 33 N - R 24 W in Anoka	County are as follows:	
A.	Section 5 NE 1/4 of NW 1/4	within 300 feet of the Rum	
	NW 1/4 of NE 1/4	River only	14.00 36.58
	NE 1/4 of NE 1/4	W of road only	11.00
	SW 1/4 of NE 1/4	•	40.00
	SE 1/4 of NE 1/4	W of road only	12.00
	E 1/2 of SE 1/4 of NW 1/4		20.00
	W 1/2 of SE 1/4		80.00
	E 1/2 of SW 1/4		80.00
B.	Section 8		00.00
	E 1/2 of NW 1/4 W 1/2 of NE 1/4		80.00 80.00
	· SW 1/4		160.00
			

5443	WILD.	SCENIC.	AND	RECREATIONAL	RIVER	S 6105.1480
J 1 1 J	V V EELEV 9	DCDI 11C	71111	MUCHUALIONAD	TAT A TOTAL	~ 0102.170U

10	NW 1/4 of SE 1/4	W of road only	4.00
C.	Section 17 NW 1/4		, 160.00
	SW 1/4		160.00
D.	Section 19 S 1/2 of NE 1/4 of		
	. NE 1/4		20.00
	SW 1/4 of NE 1/4 SE 1/4 of NE 1/4	E of road only	9.00 40.00
	NW 1/4 of SE 1/4 NE 1/4 of SE 1/4	E of road only	18.00 40.00
	SW 1/4 of SE 1/4 SE 1/4 of SE 1/4	E of road only	32.00 40.00
E.	Section 20 NW 1/4		160.00
	SW 1/4		160.00 160.00
F.	Section 30		
	N 1/2 of NE 1/4 E 1/2 of SW 1/4 of		80.00
	NE 1/4 SE 1/4 of NE 1/4		20.00 40.00
	E 1/2 of SE 1/4		80.00
•	E 1/2 of NW 1/4 of SE 1/4	•	20.00
	SW 1/4 of SE 1/4	E of Hopi St. NW only	22.00
G.	Section 31 W 1/2 of NE 1/4	•	80.00
	NE 1/4 of NE 1/4		40.00
	E 1/2 of E 1/2 of NW 1/4		40.00
	E 1/2 of NE 1/4 of SW 1/4		20.00
	W 1/2 of SE 1/4 SE 1/4 of SW 1/4		80.00 40.00
	Subp. 21. T 32 N - R 24 W	The land use district descriptions	
tor I	32 N - R 24 W in Anoka Section 5	County are as follows:	
	W 1/2 of W 1/2 of SW 1/4	W of Aztec St. NW only,	
		N of 174th Ave. NW only,	*
•	: ! .	W of Zea St. only, and S of 175th Ave. NW only	19.00
B.	Section 6		
	Government Lot 1 Government Lot 2	•	27.42 37.80
	Government Lot 3 Government Lot 4		20.53 41.36
	Government Lot 5	•	11.25
	Government Lot 6 Government Lot 7	N of road only	26.06 30.00
	Government Lot 8	Except N 20 acres	29.08

6105	:1480 WILD, SCENIC, AN	ID RECREATIONAL RIVERS	5444
	Government Lot 9 Government Lot 10 Government Lot 11 Government Lot 12 SE 1/4 of NW 1/4 SW 1/4 of SW 1/4	N of road only	49.50 54.43 40.80 44.08 40.00 5.00
C.	Section 7 NE 1/4 of NW 1/4 Government Lot 1 Government Lot 2		40.00 39.80 32.48
D.	Section 8 W 1/2 of NW 1/4 of NW 1/4	W of Aztec St. NW only	10.00
E.	Section 18 Government Lot 1		44.17
F.	Section 19 Government Lot 1 Government Lot 2 Government Lot 3 Government Lot 4 Government Lot 5 Government Lot 6 Government Lot 7 Government Lot 8		27.78 32.42 60.57 30.34 37.80 29.17 44.20 49.70
G.	Section 30 NW 1/4 of NW 1/4 W 1/2 of NW 1/4 of SW 1/4 W 1/2 of SW 1/4 of SW 1/4		45.32 24.99 24.82
H.	Section 31 Government Lot 1 Government Lot 2 Government Lot 3 Government Lot 4	E of road only Except NE 10 acres within 300 feet of the Rum River only within 300 feet of the Rum River only	12.53 33.06 9.10 9.10
for T	` 32 N - R 25 W in Anoka (The land use district descriptions ar County are as follows:	24.74 ad acreages
A.	Section 1 Government Lot 1 Government Lot 2 Government Lot 3	S of 177th Ave. NW only S of Argon St. and 177th Ave. NW only and then following the E and S lines of lot No. 7 of Riverwood Hills, Plat 1	12.00 26.15
٠	Government Lot 4 Government Lot 5		48.00 29.44

5445	WILD, SCENIC, AND RECREATIONAL RIVERS 6105.1480
------	---

	Government Lot 6 Government Lot 7	Except S 20 acres Except S 20 acres	26.75 44.75
В.	Government Lot 1 Government Lot 2 Government Lot 3 Government Lot 4 Government Lot 5 Government Lot 6 Government Lot 7 Government Lot 8		32.30 18.40 18.55 45.92 24.70 56.90 55.43 41.33
C.	Section 13 Government Lot 1 Government Lot 2 Government Lot 3 Government Lot 4 Government Lot 5 Government Lot 6 Government Lot 7 Government Lot 7 Government Lot 8 W 1/2 of NE 1/4 of SE 1/4 E 1/2 of SE 1/4 of SW 1/4	Except W 20 acres Except W 20 acres Except W 20 acres Except E 40 acres	28.83 37.05 22.78 29.80 35.36 36.08 50.80 21.90 20.00
D.	Section 24 Government Lot 1 Government Lot 2 Government Lot 3 Government Lot 4 Government Lot 5	Except S 20 acres Except S 20 acres SE of Juniper Ridge Drive only	3.00 10.28 19.75 1.10 21.70
E.	Section 25 Government Lot 1 Government Lot 2 Government Lot 3 Government Lot 4 Government Lot 5 Government Lot 6	E of Hwy 47 only	71.40 44.45 60.00 22.95 19.86 46.70
F. Sfor T	Section 36 Government Lot 1 Government Lot 2 Government Lot 3 Government Lot 4 Government Lot 5 Government Lot 6 Subp. 23. T 31 N - R 25 W. 7 31 N - R 25 W in Anoka C Section 1	E of road nearest river NE of road nearest river N and E of roads nearest river E of Hwy 47 only The land use district descriptions and county are as follows: Within 300 feet of the Rum	22.43 1.00 12.00 6.60 15.25 35.00 acreages
_		River only	37.45
В.	Section 12	Within 300 feet of the	

6105.1480 WILD, SCENIC, AND RECREATIONAL RIVERS

Rum River only, and N of Rice and Madison streets only

14.80

Subp. 24. T 31 N - R 24 W. The land use district description and acreage for T 31 N - R 24 W in Anoka County are as follows:

Section 6

Within 300 feet of the Rum

River only

38.00

Subp. 25. Totals. The total acreage for the land use districts described in subparts 1 to 25 for Mille Lacs, Sherburne, Isanti, and Anoka Counties is as follows:

Mille Lacs County Total	14,920.62
Sherburne County Total	1,337.36
Isanti County Total	12,081.80
Anoka County Total	5,315.13
Total	33,654.91

Statutory Authority: MS s 104.35

6105.1490 SCENIC EASEMENT ACQUISITION STARTING AT MILE 145.7.

Subpart 1. T 42 N - R 26 W. The scenic easement descriptions and acreages for T 42 N - R 26 W in Mille Lacs County are as follows:

A. Section 19

Government Lot 3	60.66
Government Lot 4	59.90

B. Section 30

Government Lot 1		59.10
Government Lot 2	Within 300 feet of normal	

high-water mark only

6.06

Subp. 2. T 41 N - R 26 W. The scenic easement descriptions and acreages for T 41 N - R 26 W in Mille Lacs County are as follows:

A. Section 18

NE 1/4	Within 400 feet of normal	
	high-water mark only	51.42

Section 19 В.

> NE 1/4 of SE 1/4 Except for that portion E of a line 400 feet back from the easternmost normal high-water mark

31.00

C. Section 29

SW 1/4 Within 400 feet of normal high-water mark only 54.24

Section 32 D.

N 1/2 Within 400 feet of normal high-water mark only 114.78

Section 33 E.

W 1/2 Except for that portion E of a line 400 feet back from the easternmost normal high-water

mark 96.00

Subp. 3. T 40 N - R 26 W. The scenic easement descriptions and acreages for T 40 N - R 26 W in Mille Lacs County are as follows:

A. Section 6

5447 WILD, SCENIC, AND RECREATIONAL RIVERS 6105.1490

	Government Lot 2 (W 1/2)	Except for that portion E of a line 400 feet back from the easternmost normal high-water mark	22.00
В.	Section 7		
	NW 1/4	Except for that portion SE of a line 400 feet back from the southeasternmost normal high-water mark	47.00
	Subm 4 T 40 N D 27 W	The scenic easement descriptions an	
		Lacs County are as follows:	u acreages
7 %	S 1/2 of SW 1/4 of NE 1/4		20.00
		Except for that portion S of a line 400 feet back from the southernmost normal high-water	
	SE 1/4	mark Except for that portion S of a	35.00
		line 400 feet back from the southernmost normal high-water	20.00
	NE 1/4 of SW 1/4	mark Within 400 feet of normal	29.00
	NE 1/4 01 SW 1/4	high-water mark only	24.24
	NW 1/4 of SW 1/4	Within 400 feet of the southeasternmost normal	27,27
	S 1/2 of SW 1/4	high-water mark only Within 400 feet of the	8.00
		southeasternmost normal high-water mark only	12.12
В.	Section 13		
D.	W 1/2	Within 400 feet of normal high-water mark only	130.39
_		•	
C.	Section 24	157'41-'- 400 C C 1	
	N 1/2 of NW 1/4	Within 400 feet of normal high-water mark only	24.24
	S 1/2 of NW 1/4	Within 400 feet of normal	24.24
	5 1,2 011 (1, 1,	high-water mark only	27.55
	NE 1/4 of SW 1/4	Within 400 feet of normal high-water mark only	24.24
D.	Section 26 SE 1/4 of SE 1/4 of SW 1/4		10.00
~	S-4'25		
E.	Section 35 W 1/2 of NE 1/4		80.00
	W 1/2 of SE 1/4		80.00
	W 1/2	Except for that portion W of a line 400 feet back from the	00.00
		westernmost normal high-water	
		mark	90.00

Subp. 5. T 39 N - R 27 W. The scenic easement descriptions and acreages for T 39 N - R 27 W in Mille Lacs County are as follows:

6105	3.1490 WILD, SCENIC,	AND RECREATIONAL RIVERS	5448
A.	Section 2 W 1/2 of NE 1/4	Within 400 feet of normal	
	E 1/2 of NW 1/4	high-water mark only Within 400 feet of normal	17.00
	E 1/2 01 NW 1/4	high-water mark only	31.48
B.	Section 3		
	SE 1/4	Within 400 feet of normal high-water mark only	51.42
C.		Within 400 feet of normal	
	E 1/2	high-water mark only	113.87
D.	Section 14		
	NW 1/4	Within 400 feet of normal high-water mark only	15.00
E.	Section 15		
L,	E 1/2	Within 400 feet of normal	100.54
	•	high-water mark only	102.54
F.	Section 22 E 1/2	Within 400 feet of normal	
	2 1/2	high-water mark only	110.19
G.			
	NW 1/4	Within 400 feet of the westernmost normal	
	SW 1/4	high-water mark only Within 400 feet of normal	11.00
	5W 1/4	high-water mark only	69.64
H.	Section 27	•	
	NE 1/4	Within 400 feet of normal high-water mark only	28.00
I.	Section 35 SE 1/4 of NE 1/4	•	40.00
for T	Subp. 6. T 38 N - R 27 38 N - R 27 W in Mill	W. The scenic easement descriptions e Lacs County are as follows:	and acreages
A.	Section 1 SW 1/4 of SW 1/4	Within 400 feet of normal high-water mark only	10.00
В.	Section 2 SE 1/4 of SE 1/4	Within 400 feet of normal	
		high-water mark only	15.00
C.	Section 11	West's 400 food of mount	
	E 1/2 of E 1/2	Within 400 feet of normal high-water mark only	58.77
	S 1/2 of SW 1/4 of NE 1/4 W 1/2 of SE 1/4		20.00 80.00
D.	Section 14		

WILD, SCENIC, AND RECREATIONAL RIVERS 6105,1490

5449

5449	WILD, SCENIC	, AND RECREATIONAL RIVERS 6	105.1490
		W/41 - 400 C 4 C 1	
	S 1/2 of N 1/2	Within 400 feet of normal high-water mark only	25.00
	N 1/2 of S 1/2	Within 400 feet of normal	23.00
	11 1/2 01 5 1/2	high-water mark only	24.24
		g	
E.	Section 36		
	SE 1/4	Within 400 feet of normal	50 77
•	E 1/2 of W 1/2 of	high-water mark only	58.77
	NW 1/4	Within 400 feet of normal	
		high-water mark only	
_		except island	6.00
T	Subp. 7. T 37 N - R 26 W.	The scenic easement descriptions and	acreages
A.	37 N - R 26 W in Mille La Section 6	ics County are as follows:	
7 1.	E 1/2 of W 1/2	Within 400 feet of normal	
		high-water mark only	37.00
	E 1/2	Within 400 feet of normal	71.63
		high-water mark only	71.63
В.	Section 8		
	Entire Section	Within 400 feet of normal	
	•	high-water mark only	110.19
C.	Section 15		
Ů.	W 1/2 of SW 1/4	SW of road only	14.00
_		•	
D.	Section 16 SE 1/4 of SE 1/4		40.00
	SE 1/4 01 SE 1/4	•	40.00
E.	Section 21		
	E 1/2 of NE 1/4 of		20.00
	NE 1/4	·	20.00
F.	Section 22	•	
	W 1/2 of NW 1/4 of		
	NW 1/4	•	20.00
•	NW 1/4 of SW 1/4	·	40.00
G.	Section 27		
	NE 1/4 of NE 1/4	S of river only	18.00
Н.	Section 24		
n.	Section 34 E 1/2 of W 1/2 of		
	SE 1/4	•	40.00
	W 1/2 of SE 1/4 of		
	SE 1/4		20.00
for T	Subp. 8. T 36 N - R 26 W. 1 36 N - R 26 W in Mille La	The scenic easement descriptions and	acreages
A.	Section 3	ics County are as follows.	
	SE 1/4 of NE 1/4 of	•	
	NW 1/4		10.00
	NW 1/4 of NE 1/4 W 1/2 of NE 1/4 of		45.68
	W 1/2 of NE 1/4 of NE 1/4	•	22.96
	SE 1/4 of NW 1/4		40.00
	E 1/2 of W 1/2 of		

6105	.1490 WILD, SCENIC	C, AND RECREATIONAL I	RIVERS	5450
	SW 1/4 NE 1/4 of SW 1/4 W 1/2 of SE 1/4 of	N of road only	Marian Marian	35.00 40.00
		N of road only		18.00
В.	Section 9 E 1/2 of E 1/2 of NE 1/4	North Control of the		40.00
C.	Section 10 NW 1/4 of NW 1/4 W 1/2 of SW 1/4 of NW 1/4		*1.	40.00
	Section 21 E 1/2 of SE 1/4 of NE 1/4		No.	20.00
E.	Section 22 SW 1/4 of NW 1/4 W 1/2 of SE 1/4 of NW 1/4			40.00 20.00
	W 1/2 of SW 1/4 W 1/2 of E 1/2 of SW 1/4			80.00 40.00
F.	Section 27 NW 1/4 of NW 1/4 W 1/2 of NE 1/4 of NW 1/4			40.00
,	Section 34 S 1/2 of SW 1/4 of NW 1/4 SW 1/4 of SE 1/4 of NW 1/4 W 1/2 of NE 1/4 of SW 1/4 W 1/2 of SW 1/4	6 W. The scenic easement de	ecriptions and	20.00 10.00 20.00 80.00
		erburne County are as follow		
В.	Section 2 W 1/2 of SW 1/4 of SW 1/4			20.00
C.	Section 3 E 1/2 of SE 1/4	til vilation i M		80.00
D.	Section 11 N 1/2 of NW 1/4 of NE 1/4 NE 1/4 of NE 1/4			20.00 40.00

E.	Section 12 N 1/2 of NW 1/4 of NW 1/4		20.00
for T	Subp. 10. T 35 N - R 25 W. 7 35 N - R 25 W in Isanti C Section 1 E 1/2 of SW 1/4 of	The scenic easement descriptions and County are as follows:	20.00 acreages
	NW 1/4 SE 1/4 of NW 1/4 SW 1/4 of NE 1/4 N 1/2 of NW 1/4 of		20.00 40.00 40.00
В.	SE 1/4 Section 8 SE 1/4 of NE 1/4		20.00
C.	Section 9 S 1/2 of NW 1/4		80.00
	N 1/2 of N 1/2 of SW 1/4		40.00
D.	Section 10 S 1/2 of S 1/2 of SW 1/4		40.00
E.	Section 11 SW 1/4 of NW 1/4 NW 1/4 of SW 1/4		40.00 40.00
F.	Section 12 S 1/2 of SW 1/2 of NW 1/4		20.00
G.	Section 15 N 1/2 of N 1/2 of NW 1/4	· · · · · · · · · · · · · · · · · · ·	40.00
for 7	^r 36 N - R 24 W in Isanti C	The scenic easement descriptions and county are as follows:	acreages
A.	Section 14 Government Lot 3 Government Lot 2	Except W 20 acres	44.70 29.06
В.	Section 22 Government Lot 4 Government Lot 1 Government Lot 2 Government Lot 3	Except W 20 acres Except W 20 acres	47.19 36.65 25.90 0.78
C.	Section 27 Government Lot 1 Government Lot 8 Government Lot 9	Except E 30 acres	23.11 36.15 0.35
D.	Section 31 Government Lot 2 Government Lot 1 Government Lot 8		25.88 36.24 34.78

6105	.1490 WILD, SCENIC, AN	D RECREATIONAL RIVERS	5452
	Government Lot 9	Except S 40 acres	11.68
E. S	Government Lot 1 Government Lot 2 Subp. 12. T 36 N - R 23 W. 36 N - R 23 W in Isanti C	The scenic easement descriptions and ounty are as follows:	39.73 39.42 acreages 41.37
	Government Lot 5	Except E 40 acres	7.51
В	Section 17 Government Lot 10 Government Lot 8 Government Lot 1	Except E 40 acres	9.42 26.73 1.08
C.	Government Lot 10 Government Lot 4 Government Lot 5 NW 1/4 of SW 1/4 of	S and W of road only Except SE 20 acres	29.68 17.00 18.20
for T	35 N - R 23 W in Isanti Co Section 5	The scenic easement descriptions and ounty are as follows:	10.00 acreages
	Government Lot 5 SW 1/4	Within 400 feet of normal high-water mark only Within 400 feet of normal high-water mark only	14.50 7.50
В.	Section 6 Government Lot 1 Government Lot 2 Government Lot 3 Government Lot 4 Government Lot 5 Government Lot 6	Within 400 feet of normal high-water mark only Within 400 feet of normal high-water mark only Within 400 feet of normal high-water mark only Within 400 feet of normal	15.10 2.35 11.50 12.12 12.12
C.	Section 7 Government Lot 1	high-water mark only Within 400 feet of normal	13.00
	Government Lot 2	high-water mark only Within 400 feet of normal	12.12
	Government Lot 3	high-water mark only Within 400 feet of normal high-water mark only	12.60 13.50
	Government Lot 4	Within 400 feet of normal high-water mark only	12.12
	Government Lot 5	Within 400 feet of normal high-water mark only	12.12
	Government Lot 6 Government Lot 7	Within 400 feet of normal high-water mark only Within 400 feet of normal	12.50
	Government Lot /	high-water mark only	13.00

	Government Lot 8	Within 400 feet of normal high-water mark only	12.12
D.	Section 18	· · · · · · · · · · · · · · · · · · ·	·
٠.	Government Lot 1	Within 400 feet of normal	
		high-water mark only	12.12
	Government Lot 2	Within 400 feet of normal	
		high-water mark only	13.00
	Government Lot 3	Within 400 feet of normal	10.10
	Covernment Let 4	high-water mark only Within 400 feet of normal	12.12
	Government Lot 4	high-water mark only	13.00
	Government Lot 5	Within 400 feet of normal	13.00
	Government Bot 5	high-water mark only	12.12
	Government Lot 6	Within 400 feet of normal	
		high-water mark only	13.50
	Government Lot 7	Within 400 feet of normal	
		high-water mark only	15.50
	Government Lot 8	Within 400 feet of normal	20.00
	Government Lot 9	high-water mark only Within 400 feet of normal	20.00
	Government Lot 9	high-water mark only	5.90
		mgn-water mark omy	3.70
· E.	Section 19		
	Government Lot 1		.10
	Government Lot 2	Within 400 feet of normal	
		high-water mark only	3.00
	Government Lot 3	Except S 47.85 acres	13.00
F.	Section 30	•	
	Government Lot 1	Within 400 feet of normal	•
		high-water mark only	6.00
	Government Lot 2	Within 400 feet of normal	
7		high-water mark only	12.12
	Subp. 14. T 35 N - R 24 W.	The scenic easement descriptions	and acreages
	「35 N - R 24 W in Isanti C Section 13	ounty are as follows:	
A.	Government Lot 1	Within 400 feet of normal	
	Government Lot 1	high-water mark only	14.50
	Government Lot 2	mgn water mark only	7.66
В.	Section 24		
,	Government Lot 1	Within 400 feet of normal	20.00
	Covernment Let 2	high-water mark only	28.00
	Government Lot 2	Within 400 feet of normal high-water mark only	12.12
	Government Lot 7	mgn-water mark omy	28.42
	Government Lot 6	•	54.78
	Government Lot 3	Except S 24 acres	4.79
	Subp. 15. T 35 N - R 24 W.	The scenic easement descriptions	and acreages
for 7	Γ 35 N - R 24 W in Isanti C	County are as follows:	•
A.	Section 25		
	Government Lot 6	777'd : 400 C	44.01
	Government Lot 3	Within 400 feet of normal	10.10
	Government Lot 1	high-water mark only Within 400 feet of normal	12.12
	Sovermient Lot 1	high-water mark only	13.00
		men water mark omy	15.00

6105	.1490 WILD, SCENIC, AN	ND RECREATIONAL RIVERS	5454
	Government Lot 2	N 1/2 and within 400 feet of normal high-water mark only	6.00
	SW 1/4 of NE 1/4	Within 400 feet of normal high-water mark only	3.00
В.	Section 36		
٥.	Government Lot 3	Within 400 feet of normal	•
	Government Lot 4	high-water mark only Within 400 feet of normal	12.12
• :	Government Lot 5	high-water mark only Within 400 feet of normal	12.12
	Government Lot 6	high-water mark only Within 400 feet of normal	12.12
,	Subm 16 T 24 N D 24 W	high-water mark only	12.12
	Subp. 16. 1 34 N - K 24 W. [34 N - R 24 W in Isanti (. The scenic easement descriptions a County are as follows:	ind acreages
A.			
	NW 1/4	Within 400 feet of normal	
	NE 1/4 of SW 1/4	high-water mark only	51.00
	W 1/2 of SW 1/4	NW of road only Within 400 feet of normal	4.00
	W 1/2 OLD W 1/4	high-water mark only	28.00
	S 2		
В.	Section 2 E 1/2 of SE 1/4	Within 400 feet of normal	
	E 1/2 01 3E 1/4	high-water mark only	24.24
_			
C.	Section 10		
	E 1/2 of SE 1/4 of SE 1/4	SE of road only	5.00
	3L 174	SE of four only	3.00
D.	Section 11		
	Entire Section	Within 400 feet of normal high-water mark only	133.33
		nigh-water mark only	133.33
E.	Section 14	•	
	W 1/2 of W 1/2	Within 400 feet of normal	17.00
	*.	high-water mark only	17.00
F.	Section 15		
	E 1/2 of NE 1/4	Within 400 feet of normal	
	5 1/2	high-water mark only	29.00
	S 1/2	Within 400 feet of normal high-water mark only	105.00
		ingi water mark only	100.00
G.	Section 21		
	E 1/2 of NE 1/4	Within 400 feet of normal	38.48
	NE 1/4 of SE 1/4	high-water mark only Within 400 feet of normal	20.40
		high-water mark only	10.00
**	. S		
H.	Section 22 N 1/2	Within 400 feet of normal	•
	17 1/2	high-water mark only	16.00
5	Subp. 17. T 34 N - R 24 W.	The scenic easement descriptions a	
for T	34 N - R 24 W in Anoka	County are as follows:	-
A.	Section 29		

Copyright @ 1989 by the Revisor of Statutes, State of Minnesota. All Rights Reserved.

5455

	NE 1/4	Within 400 feet of normal	
	•	high-water mark only	60.00
	N 1/2 of NW 1/4	Within 400 feet of normal	
		high-water mark only	7.00
	SW 1/4 of NW 1/4	Within 400 feet of normal	
	~~	high-water mark only	14.00
	SE 1/4 of NW 1/4	D	40.00
	W 1/2 of SE 1/4	Except for that portion E of	
		a line 400 feet back from the	
		easternmost normal high-water mark	44.00
	NE 1/4 of SW 1/4	mark	40.00
	NW 1/4 of SW 1/4	Within 400 feet of normal	40.00
	NW 1/4015W 1/4	high-water mark only	7.00
	S 1/2 of SW 1/4	Within 400 feet of normal	7.00
	5 1/2 01 5 1/ 1/ 1	high-water mark only	31.00
		anger water mark the	31.00
В.	Section 32		
	NW 1/4 of NW 1/4	NE of road only	5.00
	NE 1/4 of NW 1/4	Within 400 feet of normal	
		high-water mark only	14.00
	SE 1/4 of NW 1/4	Within 400 feet of the	
		westernmost normal high-water	
		mark only	13.00
	SW 1/4 of NE 1/4	Within 400 feet of the	
		westernmost normal high-water	
	37.10 00.10	mark only	13.00
	N 1/2 of S 1/2	Within 400 feet of the	
		westernmost normal high-water	
•		mark only and excepting	
		existing scenic easement	21.00
	C 10 TO 22 NI D 24 NV	or public lands	
	Subp. 18. 1 33 N - K 24 W [33 N - R 24 W in Anoka	. The scenic easement descriptions an	id acreages
101 I		County are as follows.	•
A.	SW 1/4 of SE 1/4		40.00
	SE 1/4 of SW 1/4	Except for that portion W of	40.00
	3E 174 01 5 W 174	a line 400 feet back from the	
		westernmost normal	
	•	high-water mark	28.00
		<u> </u>	
В.	Section 17		
	SW 1/4 of NW 1/4	$\chi_{ij} = -i t^{ij}$	40.00
	NW 1/4 of SW 1/4	Excluding Island	36.00
	E 1/2 of SW 1/4 of	•	
	SW 1/4	TT. 1 . 400 C	20.00
	E 1/2 of SW 1/4	Within 400 feet of normal	16.00
		high-water mark only	16.00
C.	Section 19		
C.	SE 1/4 of NE 1/4	Except for that portion W of a	
	GE HT OLINE HT	line 400 feet back from the	
		easternmost normal high-water	
	. •	mark	38.00
	NE 1/4 of SE 1/4	Except for that portion W of	2 2.00
		a line 400 feet back from the	
		easternmost normal	36.00

6105	.1490 WILD, SCENIC, A	AND RECREATIONAL RIVERS	5456
		high-water mark	17
	SE 1/4 of SE 1/4 W 1/2 of SE 1/4	Within 400 feet of normal high-water mark only or SE	40.00
	4	of road only or whichever is closest to the river	16.00
D.			
	E 1/2 of NW 1/4 of NW 1/4		20.00
	NE 1/4 of NW 1/4	Within 400 feet of normal	10.10
	N 1/2 of SW 1/4 of	high-water mark only	12.12
	NW 1/4		20.00
	S 1/2 of SW 1/4 of NW 1/4	Within 400 feet of normal high-water mark only	14.00
	SE 1/4 of NW 1/4	Within 400 feet of normal high-water mark only	5.00
	SW 1/4	Within 400 feet of normal	1 -
		high-water mark only	48.00
E.			•
	N 1/2 of NE 1/4	Within 400 feet of the westernmost normal high-water	
	_	mark only	15.00
	SE 1/4 of NE 1/4 SW 1/4 of NE 1/4	Within 400 feet of normal	40.00
		high-water mark only	3.00
	E 1/2 of NE 1/4 of SE 1/4	6	20.00
	W 1/2 of NE 1/4 of	Within 400 feet of normal	
	SE 1/4 NW 1/4 of SE 1/4	high-water mark only Within 400 feet of normal	11.00
	S 1/2 of SE 1/4	high-water mark only Within 400 feet of	7.00
	3 1/2 01 3L 1/4	easternmost normal	,
		high-water mark only	13.12
F.	Section 31		
	N 1/2	Within 400 feet of normal high-water mark only	48.48
	Subp. 19. T 32 N - R 24 V 32 N - R 24 W in Anoka Section 6	V. The scenic easement descriptions a	
А.	Government Lot 4	Except county park land	27.00
	Government Lot 5 Government Lot 6	Except county park land Within 400 feet of	5.00
	Government Lot o	southernmost normal	
	Government Lot 7	high-water mark only Within 400 feet of	12.12
		southernmost normal	12 12
	SW 1/4 of SW 1/4	high-water mark only Within 400 feet of	12.12
		southernmost normal high-water mark only	3.00

B. Section 7

	Government Lot 1	Within 400 feet of	
		southernmost normal high-water mark only	12.12
	Government Lot 2	Within 400 feet of	12.12
		southernmost normal	
		high-water mark only	12.12
	NE 1/4 of NW 1/4	Within 400 feet of	
		southernmost normal high-water mark only	4.00
	Subn 20 T 32 N - P 25 W	V. The scenic easement descript	
for 7	T 32 N - R 25 W in Anoka		ions and acreages
A.	Government Lot 4	Except W 40 acres	8.00
	Government Lot 5	Except W 40 deles	29.44
			_,,,,
В.	Section 12		
	Government Lot 8		41.33
	Government Lot 5		24.70
	Government Lot 4		45.92
C.	Section 13		
C.	Government Lot 1	Except W 40 acres	8.83
	Government Lot 2	Except W 40 acres	17.05
	Government Lot 3	Except W 40 acres	2,78
	Government Lot 4	<u>-</u>	29.80
	Government Lot 6	Within 400 feet of normal	
		high-water mark only	15.00
	Government Lot 7	Within 400 feet of normal	20.00
	C	high-water mark only	20.00
	Government Lot 8	Within 400 feet of normal high-water mark only	12.12
	•	mgn-water mark omy	12.12
D	Section 24		
	Government Lot 2	Within 400 feet of normal	
		high-water mark only	12.12
E.	Section 25		
E.	Government Lot 6	Within 400 feet of normal	
	Government Lot o	high-water mark only	21.70
	Government Lot 5	Within 400 feet of normal	21.70
		high-water mark only	14.00
	Subp. 21. T 32 N - R 24 W	V. The scenic easement descripti	ions and acreages
	Γ 32 N - R 24 W in Anoka		· ·
	Section 19		
	Government Lot 8	Within 400 feet of normal	10.10
	Covernment I at 7	high-water mark only	12.12
	Government Lot 7	Northern 1/2 only, and within 400 feet of normal high-water	
		mark only	6.00
	Government Lot 3	Except N 30 acres	30.57
		al acreage of scenic easements	
	parts 1 to 21 for Mille Lac	es, Sherburne, Isanti, and Anok	
-0410		Mille Lacs County Total	3,217.32
		Sherburne County Total	200.00
		Isanti County Total	2,130.29

6105.1490 WILD, SCENIC, AND RECREATIONAL RIVERS

Anoka County Total 1.334.68 Scenic Easement Total 6,882.29

Statutory Authority: MS s 104.35

6105.1500 FEE TITLE DESCRIPTIONS.

Subpart 1. T 42 N - R 27 W, The fee title description, acreage, and proposed use or purpose of land for T 42 N - R 27 W in Mille Lacs County are as follows:

A.	Section 15			•
	W 1/2 of SW 1/4		80.00	Consolidation of existing public lands
	Government Lot 3	Within 300 feet of southernmost normal high-water mark only and SE of County Road No. 26		
		only	1.20	Consolidation of existing public lands
В.	Section 22 NW 1/4 of NW 1/4		40.00	Consolidation of existing public lands
	Government Lot 4	Within 300 feet of normal high-water mark only	3.50	Consolidation of existing public lands
	Subp. 2. T 37 N - R 27 V or purpose of land for T : Section 15			
7 1.	NE 1/4 of SE 1/4	Island only	3.00	Island Rest Area
В.	Section 26 W 1/2 of NW 1/4 of NW 1/4	Island only	2.00	Campsite Rest

Subp. 3. T 38 N - R 27 W. The fee title description, acreage, and proposed use or purpose of land for T 38 N - R 27 W in Mille Lacs County are as follows: Section 36

E of river

only

SW 1/4 of NW 1/4

NW 1/4 of NW 1/4 Island only 4.50 Island Rest Area

Area

Area

Campsite Rest

-25.50

Subp. 4. T 37 N - R 26 W. The fee title description, acreage, and proposed use or purpose of land for T 37 N - R 26 W in Mille Lacs County are as follows: Section 16

E 1/2 of NE 1/4 S of river of NW 1/4 only 4.00 Access W of river NE 1/4 of SE 1/4 7.00 Access of NW 1/4 only

_	aaa			
В.	Section 22 NE 1/4 of SW 1/4		40.00	Campsite Rest Area
	S 1/2 of SE 1/4 of NW 1/4		20.00	Campsite Rest
use o	Subp. 5. T 36 N - R 26 vor purpose of land for T	W. The fee title des 36 N - R 26 W in N	scription, ac Mille Lacs C	reage, and proposed
	Section 28 NE 1/4 of SE 1/4	W of river		
	NE 1/4 01 SE 1/4	only	27.00	Campsite Rest Area
	SE 1/4 of SE 1/4	W of river only	8.00	Campsite Rest Area
use c	Subp. 6. T 35 N - R 26 Vor purpose of land for T Section 1	W. The fee title des 35 N - R 26 W in S	scription, ac Sherburne C	reage, and proposed
	S 1/2 of SE 1/4 of SW 1/4		20.00	Campsite Rest
use o	Subp. 7. T 35 N - R 25 Vor purpose of land for T	W. The fee title des 35 N - R 25 W in	scription, ac Isanti Cour	Area reage, and proposed ty are as follows:
	Section 11 SE 1/4 of NW 1/4		40.00	Campsite Rest Area
use o	Subp. 8. T 36 N - R 24 Vor purpose of land for T Section 14	W. The fee title des 36 N - R 24 W in	scription, ac Isanti Cour	reage, and proposed
_,	Government Lot 1	Except W 20 acres	36.17	Campsite Rest Area
В.	Section 27 NW 1/4 of SW 1/4	S of state Hwy		
	144 1/4 01 014 1/4	95 and E of CSAH I only	10.00	Access
use c	Subp. 9. T 36 N - R 23 Vor purpose of land for T	W. The fee title des 36 N - R 23 W in	scription, ac Isanti Coun	reage, and proposed ty are as follows:
	Section 17 Government Lot 9		23.90	Campsite Rest Area
use c	Subp. 10. T 35 N - R 24 or purpose of land for T Section 25	W. The fee title des 35 N - R 24 W in	scription, ac Isanti Coun	reage, and proposed
	Government Lot 2	S 1/2 only and except SW 10 acres	6.00	Access Rest Area
		acics	0.00	Access Rest Area
В.	Section 36 Government Lot 4		31.74	Campsite
use o	Subp. 11. T.34 N - R 24 or purpose of land for T Section 11	W. The fee title des 34 N - R 24 W in	scription, ac Isanti Coun	reage, and proposed ty are as follows:
	SW 1/4 of SW 1/4	Island only	10.00	Island Rest Area
use c	Subp. 12. T 33 N - R 24 or purpose of land for T	W. The fee title des	scription, ac	reage, and proposed

6105,1500 WILD, SCENIC, AND RECREATIONAL RIVERS

Section 17

NW 1/4 of SW 1/4 Island only 4.00 Island Rest Area

Subp. 13. Totals. The total acreage as described in subparts 1 to 12 for Mille

Lacs, Sherburne, Isanti, and Anoka Counties is as follows:

Mille Lacs County Total	265.70)
Sherburne County Total	20.00)
Isanti County Total	157.81	l
Anoka County Total	4.00)

Total 447.51

Statutory Authority: MS s 104.35

MANAGEMENT PLAN FOR THE CANNON RIVER

6105.1550 DESIGNATION OF RIVER.

That portion of the Cannon River from the northern city limits of Faribault (the common border of the SE 1/4 and the NE 1/4 of Section 19, T110N-R20W) to its confluence with the Mississippi River is hereby designated a component of the Minnesota wild, scenic, and recreational rivers system.

Statutory Authority: MS s 104.35

6105.1560 STATUTORY AUTHORITY.

This designation is made by the commissioner of natural resources pursuant to the authority of the Minnesota Wild and Scenic Rivers Act, Minnesota Statutes, sections 104.31 to 104.40.

Statutory Authority: MS s 104.35

6105.1570 SCOPE.

The designation and parts 6105.1550 to 6105.1700 apply to the river and the adjacent lands as provided for in the land use district descriptions. The land use district boundaries were drawn in accordance with part 6105.0070, subpart 2, item B.

Statutory Authority: MS s 104.35

6105.1580 DEFINITION OF NORMAL HIGH WATER MARK.

The definition of "normal high water mark" (part 6105.0040) shall be changed to read: "Ordinary high water mark" means a mark delineating the highest water level which has been maintained for a sufficient period of time to leave evidence upon the landscape. In areas where the ordinary high water mark is not evident, setbacks shall be measured from the top of the bank of the river channel. A channel is a natural or artificial depression of perceptible extent, with definite bed and banks to confine and conduct flowing water either continuously or periodically.

Statutory Authority: MS s 104.35

6105.1590 SEVERABILITY.

The provisions of parts 6105.1550 to 6105.1700 shall be severable, and the invalidity of any paragraph, subparagraph, or subdivision thereof shall not make void any other paragraph, subparagraph, subdivision, or any other part.

Statutory Authority: MS s 104.35

6105.1600 CLASSIFICATION OF RIVERS.

The following classifications are made in accordance with the provisions of part 6105.0060:

A. Recreational: that portion of the Cannon River and its adjacent lands from the northern city limits of Faribault (the common border of the north and

south halves of Sections 19 and 20, T110N-R20W) to the state highway 56 bridge, and from the Lake Byllesby Dam (the common border of Sections 13 and 14, T112N-R18W) to the common border of Sections 7 and 8, T112N-R17W, in Cannon Falls. The Lake Byllesby Reservoir is excluded from this segment.

B. Scenic: that portion of the Cannon River and adjacent lands from the common border of Sections 7 and 8, T112N-R17W, in Cannon Falls to the river's confluence with the Mississippi River.

Statutory Authority: MS s 104.35

6105.1610 LAND USE MANAGEMENT.

- Subpart 1. Adoption of land use district descriptions. The commissioner of natural resources hereby adopts the scenic and recreational land use districts as identified in the land use district descriptions of parts 6105.1550 to 6105.1700. The land use districts were derived in accordance with part 6105.0070, subpart 2, item B.
- Subp. 2. Scope. Parts 6105.0010 to 6105.0250 shall apply to all lands within the scenic and recreational land use districts, except as specified in parts 6105.1550 to 6105.1700.
- Subp. 3. Special rules for Cannon Falls, Dundas, and Northfield. Because some areas along the Cannon River have been considerably developed, and because the Wild and Scenic Rivers Act states that management plans shall be prepared with no unreasonable restrictions upon compatible, preexisting, economic uses of particular tracts of land (Minnesota Statutes, section 104.35), the municipalities of Cannon Falls, Dundas, and Northfield shall adopt rules as specified in part 6105.1670.
- Subp. 4. Moratoriums. When land in the land use district is annexed, incorporated, or in any other way transferred to another jurisdiction, a moratorium shall exist on all subdivision platting, building permits, construction, grading and filling, and vegetative cutting until the newly responsible unit of government adopts zoning for that land. The zoning shall meet the provisions of these rules that applied to the land before the transfer. This provision does not apply to work for which lawful permits were previously issued.
- Subp. 5. Sand and gravel extraction. Because the Cannon River valley is a major source of sand and gravel in the area and because this resource can be extracted in a manner that will have minor environmental impact, sand and gravel extraction shall be allowed as a conditional use, subject to the following conditions:
- A. Commercial manufacturing of sand and gravel by-products shall be nonpermitted uses in the land use district.
- B. The following shall be submitted to the local authority as part of the application for a conditional use permit:
 - (1) a detailed site plan:
- (2) a soil erosion and sediment control plan showing that the mining operation will not adversely affect the quality of surface or subsurface waters;
 - (3) a dust and noise control plan; and
 - (4) a detailed site reclamation plan.

Reclamation shall be initiated immediately after the termination of the mining operation and upon completion the area shall be restored to as near its original state as practicable.

- C. Mining operations shall not take place within 300 feet of the river. This distance does not apply to water pumps needed for the mining operation. However, appropriation of water from the river shall require a permit from the DNR, Division of Waters.
- D. No sand and gravel operation shall be conducted on parcels of land or a combination of parcels of less than 20 acres.

6105.1610 WILD, SCENIC, AND RECREATIONAL RIVERS

- Subp. 6. Litter. To reduce the effects of litter along the river, canoe and inner tube rental establishments shall:
- A. provide disposable refuse containers to those renting canoes and inner tubes; and
- B. require the return of refuse containers along with all refuse from the river trip.
- Subp. 7. Welch. Existing development in the unincorporated area of Welch in E 1/2, W 1/2, NE 1/4 of Section 28, T113N-R16W, north of the river, shall be allowed to continue as now identified by the Goodhue County zoning ordinance, as amended in 1976.
- Subp. 8. Agricultural buildings. Because agricultural uses are permitted in the land use district and because of the preexistence of agricultural buildings along the Cannon River, part 6105.0110, subpart 3, item D shall be amended to read: structure height shall not exceed 35 feet, except for buildings used primarily for agricultural purposes.
- Subp. 9. Structures. Part 6105.0110, subpart 3, item C, subitem (1) shall be modified to read:

Structures shall be allowed on slopes of greater than 13 percent or on blufflines if structures can meet the following criteria:

- A. Sewage system facilities must be installed so as to comply with the sanitary provisions of part 6105.0120.
 - B. Structures must be adequately screened.
- C. It must be proven that any potential or actual erosion or sedimentation problems do not exist, and that adequate measures shall be taken to prevent them.
 - D. Where bearing capacity is in doubt soil boring samples must be taken.
- E. Consideration must be given to color and architectural design (including roof slope and orientation), subject to approval of the township and county planning commission.

Subp. 10. Land use districts.

A. Part 6105.0100, subpart 3 shall be amended to include the following:

Land use districts

	Scenic River	Recreational River
T. Sand and gravel extraction, subject to provisions of subpart 5.	C	C
U. Canoe rental establishments, subject to provisions of subpart 6. V. Inner tube rental establishments	C	C N

B. Parts 6105.0170 and 6105.0180 shall be amended to include:

Accessory facilities to power plants (intake and outflow structures), when located in the land use district shall be screened to the maximum extent possible to minimize the visual intrusion on the landscape.

Statutory Authority: MS s 104.34; 104.35

History: 9 SR 296

6105.1620 LAND ACQUISITION.

Subpart 1. Fee title acquisition. Fee title acquisition from willing sellers is recommended in those areas where recreational sites are needed, as identified in part 6105.1640.

Subp. 2. Scenic easement acquisition. Scenic easement acquisition from willing sellers is recommended in those areas having outstanding scenic, natural, or similar values and in areas with high development potential.

WILD, SCENIC, AND RECREATIONAL RIVERS 6105.1640

- Subp. 3. Other forms of acquisition. Other forms of acquisition, such as use easements, leases, land exchange, or gifts may be substituted for the recommended acquisition when such purchases further the policies of parts 6105.1550 to 6105.1700 and Minnesota Statutes, section 104.32.
- Subp. 4. Leasing rest areas. The DNR shall consider leasing rest areas for an initial five-year period, with the option for longer leasing or purchase after that period.
- Subp. 5. Method of acquisition. Land or interests in land will be acquired from willing sellers, as provided for in Minnesota Statutes, section 104.37.
- Subp. 6. Condemnation prohibited. The commissioner of natural resources shall not request or use condemnation to acquire lands in the Cannon River land use district through the wild and scenic rivers program.

Statutory Authority: MS s 104.35.

6105.1630 RECREATION MANAGEMENT IN GENERAL.

Subpart 1. **Policy.** It is the intent of these parts to manage recreation to provide for the orderly use of public lands and waters within the scenic and recreational river land use districts. The development and maintenance of selected land- and water-oriented recreational facilities will help protect the rights of private landowners, ensure quietude, prohibit trespassing, and maintain the essential quality of wild and scenic river land use districts, as provided for in part 6105.0210, subpart 1.

Subp. 2. Penalty. Part 6105.0210, subpart 2 shall be amended to impose the current state penalty for a misdemeanor.

Statutory Authority: MS s 104.35

6105.1640 RECREATIONAL USES.

Recreational uses:

A. Priority areas for development of governmental recreational facilities are listed below. If these parcels are not available for use similar parcels may be used.

Location	Facility	Present Ownership
T 111 N-R 20 W, Section 1 in Sechler Park	Campsite, rest area	Northfield
T 111 N-R 20 W, Section 1, NW 1/4, on either side of Northfield Mill Dam	Portage	Northfield, private
T 112 N-R 19 W, Section 31 E 1/2 of the NW 1/4	Access	Carlton College
T 112 N-R 18 W, Section 7 S 1/2 of the SE 1/4, north of river	Campsite, rest area	Dakota County
T 112 N-R 18 W, Section 8 north of river	Access	Private
T 112 N-R 18 W, Sections 13 & 14 south of river	Portage	Goodhue County
T 112 N-R 17 W, Section 2 NE 1/4 of the NE 1/4 of	.*	

6105.1640 WILD, SCENIC, AND RECREATIONAL RIVERS

the SE 1/4		Private
T 113 N-R 16 W, Section 35 SW 1/4 of the NE 1/4,	1.4	en e
near Belle Creek		DNR
T 113 N-R 15 W, Section 19 south of river	•	Private
·		
T 113 N-R 15 W, Section 22 E 1/2 of the NW 1/4 of		
the NW 1/4	Rest area	DNR ·

- B. Because sufficient public land exists between Faribault and Northfield, all public recreational facilities in this area shall be located on existing public land.
- C. The development of public or private facilities within the land use district shall conform to the site typicals in these rules. In addition, when establishing rest areas, sufficient land shall be acquired to provide a 300-foot buffer zone between the activity area and adjacent property.
- D. DNR rest areas shall not be established closer than four miles to existing DNR rest areas and shall be inaccessible by road.
- E. To establish the Cannon River as a day use river the DNR shall establish no overnight camping areas along the river.
- F. All public and private camping areas established along the river shall be subject to all rules of the Minnesota Pollution Control Agency, the Minnesota Department of Health, and all local zoning ordinances.
- G. If a recreational site is found in violation of Department of Public Health rules more than three times in one season, the site shall be closed.
- H. No special DNR facilities solely for the use of motorboats shall be provided.
- I. The DNR shall not develop or provide for trails within the land use district. This shall not include local trails or state-funded grant-in-aid trails.
- J. Snowmobile use on lands in the land use district shall be allowed on private lands, only with the permission of the appropriate landowner(s); on public lands where the managing agency has designated areas for such use.

Statutory Authority: MS s 104.35

6105.1650 MAINTENANCE OF RECREATIONAL FACILITIES.

Maintenance:

- A. The DNR shall be responsible for and shall allocate funds for maintenance of DNR recreational facilities within the Cannon River land use district. The DNR is encouraged to hire area residents to help maintain recreational facilities.
- B. A carry-in, carry-out policy shall be implemented by river users. To help ensure the success of this policy, no trash receptacles shall be provided at DNR rest areas and areas shall be maintained to prevent the establishment of dumps.
- C. Orientation signs identifying all recreational facilities along the river, containing the recreational rules for the river and explaining the "carry-in, carry-out" refuse policy shall be posted at accesses.
- D. If heavy use of recreational facilities wears down river land, causes erosion or leads to problems with adjacent landowners, DNR sites shall be closed.

Statutory Authority: MS s 104.35

6105.1660 ENFORCEMENT OF USER RULES.

The DNR's Division of Enforcement shall determine with the local units of government the division of responsibilities for the enforcement of the wild and scenic river user rules (part 6105.0210). The Division of Enforcement shall also take appropriate action to ensure expeditious enforcement of wild and scenic river rules.

Statutory Authority: MS s 104.35

6105.1670 ADMINISTRATION OF THE MANAGEMENT PLAN.

- Subpart 1. Local zoning authority. The local zoning authority shall administer the wild and scenic rivers ordinance in accordance with the provisions of parts 6105.0220 to 6105.0250.
- Subp. 2. Dakota and Goodhue counties and city of Red Wing. Dakota and Goodhue counties and the city of Red Wing shall enact or amend such ordinances and maps as necessary to:
- A. establish the scenic and recreational land use districts in their jurisdiction according to part 6105.1600 to include the lands identified in the land use district descriptions; and
- B. conform to the provisions of these rules (parts 6105.1550 to 6105.1590) except as indicated in subparts 4, 5, and 6.
- Subp. 3. Rice County. Rice County shall enact or amend such ordinances and maps as necessary to:
- A. establish the recreational land use district in its jurisdiction according to part 6105.1600, to include the lands identified in the land use district descriptions; and
- B. conform to the provisions of these rules (parts 6105.1550 to 6105.1590), except as indicated in subparts 4 and 5.

It is recommended that Rice County also continue to enforce present agricultural preservation zoning, as identified in Section 15 of the 1975 Rice County zoning ordinance, on lands beyond 350 feet from the ordinary high water mark.

- Subp. 4. Part of Dundas and Northfield. The municipalities of Dundas (In T111N-R20W: that portion located in the S 1/2 of the N 1/2 of Section 15; and Section 11) and Northfield (In T111N-R20W: that portion located in Section 11; Section 2, south of the river; and the SW 1/4 of the SW 1/4 of Section 1, east of the river) shall enact or amend such ordinances and maps as necessary to:
- A. establish the recreational river land use districts according to part 6105.1600, to include lands identified in the land use district descriptions;
- B. conform to the provisions of parts 6120.2600 to 6120.3900 except part 6120.3900, subparts 3 and 6;
- C. conform to the following provisions of parts 6105.0010 to 6105.0250; 6105.0040; 6105.0100, subpart 3, items A, B, C, D, F, and G; 6105.0210 to 6105.0250;
 - D. conform to the provisions of these parts (parts 6105.1550 to 6105.1590).
- Subp. 5. Part of Dundas and Northfield. The municipalities of Dundas (In T111N-R20W: that portion located in the N 1/2 of the N 1/2 of Section 15; and Section 10) and Northfield (In T111N-R20W: that portion located in Section 2, north of the river; and Section 1, except the SW 1/4 of the SW 1/4, east of the river. In T112N-R20W: Section 36. In T112N-R19W: Sections 30 and 31) shall enact or amend such ordinances and maps as necessary to:
- A. establish the recreational river land use districts according to part 6105.1600, to include lands identified in the land use district descriptions;
- B. conform to the provisions of parts 6120.2600 to 6120.3900 except part 6120.3900, subparts 3 and 6;
 - C. conform to the following provisions of parts 6105.0010 to 6105.0250;

6105.1670 WILD, SCENIC, AND RECREATIONAL RIVERS

- 6105.0040; 6105.0100, subpart 3, items A, B, C, D, F, and G; 6105.0210 to 6105.0250; and
 - D. conform to the provisions of these parts (parts 6105.1550 to 6105.1590).
- Subp. 6. Cannon Falls. The municipality of Cannon Falls shall enact or amend such ordinances and maps as necessary to:
- A. establish the recreational river land use district according to part 6105.1600, to include lands identified in the land use district descriptions.
- B. conform to the provisions of parts 6120.2600 to 6120.3900 except part 6120.3900, subparts 3 and 6;
- C. conform to the following provisions of parts 6105.0010 to 6105.0250; 6105.0040; 6105.0100, subpart 3, items A, B, C, D, F, and G; 6105.0210 to 6105.0250; and
 - D. conform to the provisions of these parts (parts 6105.1550 to 6105.1690).
- Subp. 7. More restrictive rules. Local zoning authorities may retain or adopt regulations that are more restrictive than those required by these rules, pursuant to Minnesota Statutes, sections 394.21, 394.33, and 462.353.
- Subp. 8. Departmental assistance. The DNR shall assist local units of government in implementing these parts, in accordance with Minnesota Statutes, section 104.36.
- Subp. 9. Land use district boundaries. The DNR shall delineate the land use district boundaries on the appropriate zoning maps for the affected local units of government.
- Subp. 10. Public meeting. Every five years the DNR shall conduct a public informational meeting to determine the effectiveness, the progress, and the opportunities for improvement of these parts.

Statutory Authority: MS s 104.35

6105.1680 LAND USE DISTRICT LEGAL DESCRIPTIONS.

Subpart 1. General. The abbreviations listed in items A to C are used in the land use district legal discriptions in subparts 2 to 12.

- A. CRI & P RR = Chicago, Rock Island and Pacific Railroad;
- B. CGW RR = Chicago Great Western Railroad; and
- C. * = undetermined acreage, generally within 1,000 feet of ordinary high-water mark.
- Subp. 2. T 110 N R 20 W. The land use district descriptions and acreages for T 110 N R 20 W are as follows:

	110 N - K 20 W are as follows:		
Α.	Section 19		
	SW 1/4 of NE 1/4	E of CRI & P RR	3.00
	SE 1/4 of NE 1/4	E of CRI & P RR	38.00
	S 1/2 of NE 1/4 of NE 1/4	E of CRI & P RR	15.00
В.	Section 20		
	NW 1/4		160.00
	NW 1/4 of NE 1/4		40.00
C.	Section 17		
	E 1/2 of SW 1/4 of SW 1/4	•	20.00
	SE 1/4 of SW 1/4		40.00
	SE 1/4		160.00
	NE 1/4		160.00
D	Section 16		
D.	Section 16		20.00
	N 1/2 of SW 1/4 of SW 1/4		20.00
	NW 1/4 of SE 1/4 of SW 1/4		10.00

5467	WILD.	SCENIC, AN	D RECREAT	ION	IAL	RIVERS 6105.1680

	W 1/2 of NE 1/4 of SW 1/4	20.00
	NW 1/4 of SW 1/4	40.00
	SW 1/4 of NW 1/4	40.00
	W 1/2 of SE 1/4 of NW 1/4	20.00
	W 1/2 of SE 1/4 of NW 1/4 W 1/2 of NW 1/4 of NW 1/4	
	W 1/2 OI NW 1/4 OI NW 1/4	20.00
E.	Section 8	
	SE 1/4	1,60.00
	S 1/2 of NE 1/4	80.00
	NW 1/4 of NE 1/4	40.00
	E 1/2 of SE 1/4 of NW 1/4	20.00
	NE 1/4 of NW 1/4	40.00
	E 1/2 of NW 1/4 of NW 1/4	
	E 1/2 01 NW 1/4 01 NW 1/4	20.00
F.	Section 9	
	W 1/4 of SW 1/4	40.00
	•	
G.	Section 5	
	E 1/2 of SW 1/4	80.00
	E 1/2 of W 1/2 of SW 1/4	40.00
	E 1/2 of W 1/2 of NW 1/4	40.00
	E 1/2 of NW 1/4	80.77
	NE 1/4	161.48
Н.	Section 4	
	NW 1/4	161.28
	N 1/2 of NE 1/4	80.96
	N 1/2 of S 1/2 of NE 1/4	40.00
I.	Section 3	
1.	NW 1/4 of NW 1/4	40.31
	N 1/2 of SW 1/4 of NW 1/4	
		20.00
	W 1/2 of NE 1/4 of NW 1/4	20.00
	Subp. 3. T 111 N - R 20 W. The land use dis	trict descriptions and acreages
	111 N - R 20 W are as follows:	
Α.		
	E 1/2 of SE 1/4 of SE 1/4	20.00
В.	Section 34	
Б.	E 1/2 of NW 1/4	80.00
	S 1/2 of NW 1/4 S 1/2 of NW 1/4 of NW 1/4	20.00
	SW 1/4 of NW 1/4	
		40.00
	NE 1/4 of SW 1/4	40.00
	W 1/2 of SW 1/4	80.00
	W 1/2 of SE 1/4 of SW 1/4	20.00
	W 1/2 of NE 1/4	80.00
	NE 1/4 of NE 1/4	40.00
C.	Section 27	$\bullet := I$
.	E 1/4	160.00
	E 1/2 of W 1/2 of NE 1/4	40.00
	E 1/2 of NW 1/4 of SE 1/4	20.00
	S 1/2 of SW 1/4 of SE 1/4	20.00
	NW 1/4 of NW 1/4 of NE 1/4	
	14 44 1/4 OI 14 44 1/4 OI 14E 1/4	10.00
D.	Section 26	
	W 1/2 of SW 1/4	·' 80.00
		~~~~

6105	6105.1680 WILD, SCENIC, AND RECREATIONAL RIVERS 5468					
	SW 1/4 of NW 1/4 W 1/2 of NW 1/4 of NW 1/4		40.00 20.00			
E.	Section 22 E 1/2		320.00			
F.	Section 15 W 1/2 of E 1/2 of SE 1/4 W 1/2 of SE 1/4 NE 1/4	within 300 feet of ordinary high-water mark only	40.00 80.00 32.00	·		
G.	Section 10 SE 1/4	within 300 feet of ordinary high-water mark only	41.00			
H.	Section 11 NW 1/4 of SW 1/4 NW 1/4 of SW 1/4	N & W of river within 300 feet of ordinary high-water	4.00			
	NE 1/4 NW 1/4	mark S & E of river within floodway S & E of river within floodway	12.00	ξ.		
	NW 1/4	N & W of river E of CRI & P RR	40.00			
I.	Section 2 SE 1/4 of SW 1/4 SE 1/4 SE 1/4	SE of CRI & P RR N of river S of CRI & P RR S of river within	7.00 50.00			
•	SL 1/4	floodway or 300 feet of ordinary high-water mark, whichever is greater	*			
J.	Section 1 Within 300 feet of ordinary high-water mark	S & E of river	57.00			
	NW 1/4 of SW 1/4 SW 1/4 of NW 1/4 E 1/2 of NW 1/4	N & W of river to CRI & P RR S & E of CRI & P RR within 300 feet of ordinary high-water	29.00 6.00			
	N 1/2 of NE 1/4	mark N & W of river within 300 feet of ordinary high-water	8.00			
	SW 1/4 of NE 1/4	mark N & W of river within 300 feet of ordinary high-water mark N of river	3.00			
•	Subn. 4. T 112 N - R 20 W. The lan			reage		

Subp. 4. T 112 N - R 20 W. The land use district descriptions and acreage for T 112 N - R 20 W are as follows:

Section 36

	SE 1/4 of SE 1/4	within 300 feet of ordinary high-water mark W of river	5.00
S S	ubp. 5. T 112 N - R 19 W. The land 112 N - R 19 W are as follows:	use district descriptions	and acreages
	Section 31	Within 300 feet of ordinary high-water mark	86.00
В.	Section 30	Within 1,000 feet of ordinary high-water mark except Dakota County Tax Parcels Nos. 41-03000-030-55, 41-03000-010-58, 41-03000-020-55, 41-03000-015-55, 41-03000-013-55, and 41-03000-020-58, as recorded with the Dakota County Assessor's Office on March 29, 1984	*
C.	Section 29	within 1,000 feet of ordinary high-water mark	*
D.	Section 28	within 1,000 feet of ordinary high-water mark	*
E.	Section 19	within 1,000 feet of ordinary high-water mark	*
F.	Section 20	within 1,000 feet of ordinary high-water mark	*
G.	Section 21	within 1,000 feet of ordinary high-water mark	*
Н.	Section 22	within 1,000 feet of ordinary high-water mark	*
I.	Section 23	within 1,000 feet of ordinary high-water mark	*
J.	Section 15	within 1,000 feet of ordinary high-water mark	*
K.	Section 14	within 1,000 feet of	* -

## 6105.1680 WILD, SCENIC, AND RECREATIONAL RIVERS

	,		
		ordinary high-water mark	
L.	Section 13	within 1,000 feet of ordinary high-water mark	*
M.	Section 12	within 1,000 feet of ordinary high-water mark	*
for T	Subp. 6. <b>T 111 N - R 19 W.</b> The land 111 N - R 19 W are as follows: Section 6	l use district descriptions	and acreage
	NW 1/4 of NW 1/4 of NW 1/4	within 300 feet of ordinary high-water mark E of river	2.00
	Subp. 7. <b>T 112 N - R 18 W.</b> The land 112 N - R 18 W are as follows: Section 18	use district descriptions	and acreages
Λ.	N 1/2 of NE 1/4		80.00
	NE 1/4 of NW 1/4		40.00
	NW 1/4 of NW 1/4		33.98
В.	Section 7 S 1/2 of SE 1/4		80.00
	S 1/2 of SW 1/4 S 1/2 of SW 1/4	within 1,000 feet	*
	3 1/2 01 3W 1/4	of ordinary high-water mark	
C.	Section 17		
<b>.</b>	N 1/4 of NW 1/4	W of State Hwy 56	30.00
D.	Section 8 S 1/2 of SW 1/4	W of State Hwy 56 and within 1,000 feet of ordinary high-water mark	*
E.	Section 13		
	N 1/2 of SW 1/4 of NW 1/4		20.00
	N 1/2 of NW 1/4		80.00
	NW 1/4 of NE 1/4		40.00
F.	Section 12 SE 1/2 of SE 1/4 N of river	S & E of river within 1,000 feet of ordinary high-water mark	40.00
for T	Subp. 8. <b>T 112 N - R 17 W.</b> The land 112 N - R 17 W are as follows:	<del></del>	and acreages
A.	Section 7 Government Lot 9		59.54
	Government Lot 10	N 1/2	24.00
	Government Lot 10	S 1/2 within 300 feet of ordinary	
	Government Lot 11	high-water mark within 300	6.00

	Government Lot 11 Government Lot 12 SE 1/4	feet of ordinary high-water mark E of river W of river within 300 feet of ordinary high-water mark N of river within 300 feet of ordinary high-water mark	10.00 5.00 5.00 35.00
В.	Section 18 Government Lot 3	within 300 feet of ordinary high-water mark	2.00
	Government Lot 1	within 300 feet of ordinary high-water mark within 300 feet of ordinary high-water	22.00
	NE 1/4	mark within 300 feet of ordinary high-water mark	13.00
C.	Section 8 S 1/2 of NE 1/4 of NE 1/4 SW 1/4 W 1/2 of SE 1/4 NE 1/4 of SE 1/4 S 1/4 of NW 1/4 S 1/2 of NE 1/4	N of CGW RR	20.00 120.00 80.00 40.00 40.00 80.00
D.	Section 9 N 1/4 of S 1/2 S 1/2 of N 1/2 S 1/2 of N 1/2 of N 1/2	•	80.00 160.00 80.00
E.	Section 10 N 1/4 of S 1/2 S 1/2 of N 1/2 S 1/2 of N 1/2 of N 1/2	i	80.00 160.00 80.00
F.	Section 11 N 1/2 of NW 1/4 of SW 1/4 NW 1/4 N 1/2 of SW 1/4 of NE 1/4 N 1/2 of NE 1/4		20.00 160.00 20.00 80.00
G.	Section 12 N 1/2 of NW 1/4 of NW 1/4		20.00
H.	Section 2 E 1/2 of SW 1/4 of SE 1/4 E 1/2 of SE 1/4 SE 1/4 of NW 1/4 of SE 1/4 S 1/2 of SE 1/4 of NE 1/4		20.00 80.00 10.00 20.00

## 6105.1680 WILD, SCENIC, AND RECREATIONAL RIVERS

I.	Section 1		
	W 1/2 of SW 1/4		80.00
	N 1/2 of NE 1/4 of SW 1/4		20.00
	S 1/2 of NW 1/4		80.00
	NE 1/4 of NW 1/4		41.46
	W 1/2 of NE 1/4		81.44
	NE 1/4 of NE 1/4		41.41
	N 1/2 of SE 1/4 of NE 1/4		20.00
	Subp. 9. T 113 N - R 17 W. The lan	d use district description	ons and acreage
for 7	Γ 113 N - R 17 W are as follows:		
	Section 36	within 1,000 feet of	*
		ordinary high-water	
	, ·	mark	
	Subp. 10. T 112 N - R 16 W. The land	d use district descriptio	ns and acreages
for 7	Γ 112 N - R 16 W are as follows:		_
A.	Section 6	• .	•
	N 1/2 of NW 1/4		62.21
	N 1/4 of NE 1/4		40.00
		·	
В.	Section 5		
	N 1/2 of NW 1/4		81,73
	NW 1/4 of NE 1/4		40.63
	Subp. 11. T 113 N - R 16 W. The land	d use district descriptio	ns and acreages
for 7	Γ 113 N - R 16 W are as follows:	•	· ·
A.	Section 31		
	SW 1/4 of SW 1/4		40.06
	E 1/2 of SW 1/4		80.00
	SE 1/4		160.00
В.	Section 32		
	S 1/2 of NW 1/4 of SW 1/4		20.00
	SW 1/4 of SW 1/4		40.00
	S 1/2 of SE 1/4 of SW 1/4		20.00
	S 1/2 of SE 1/4		80.00
	NW 1/4 of SE 1/4		40.00
	W 1/2 of NE 1/4 of SE 1/4 NE 1/4		20.00
	NE 1/4		160.00
C.	Section 33		. •
C.	N 1/2 of NW 1/4 of NW 1/4		20.00
	14 1/2 01 14 W 1/4 01 14 W 1/4		20.00
D.	Section 29		
D.	S 1/2 of SW 1/4 of SE 1/4		20.00
	SE 1/4 of SE 1/4		40.00
	52 1, 101 52 1, 1		70.00
E.	Section 28		
-	SW 1/4	•	160.00
	N 1/2 of SE 1/4	• •	80.00
	S 1/2 of NE 1/4		80.00
	SE 1/4 of NW 1/4		40.00
	NE 1/4 of NW 1/4	within 300 feet of	
		ordinary high-water	
		mark N of river	2.00
	NW 1/4 of NE 1/4	within 300 feet of	•
		ordinary high-water	
		mark N of river	4.00

_			
F.	Section 27		
	SE 1/4	•	160:00
	SE 1/4 of SW 1/4		40.00
	N 1/2 of SW 1/4	,	80.00
	S 1/2 of NW 1/4	•	80.00
	S 1/2 of SW 1/4 of NE 1/4		20.00
			4 5 7 7 9
G.	Section 26		
	SW 1/4 of SW 1/4	•	40.00
	S 1/2 of SE 1/4 of SW 1/4	٠.	20.00
	S 1/2 of SW 1/4 of SE 1/4		20.00
	NE 1/4 of SW 1/4 of SE 1/4		10.00
	SE 1/4 of SE 1/4		40.00
	E 1/2 of NE 1/4 of SE 1/4		20.00
	E 1/2 Of NE 1/4 Of SE 1/4		20.00
H.	Section 34		
11.	N 1/2 of NE 1/4 of NE 1/4		20.00
	14 1/2 01 14E 1/4 01 14E 1/4		20.00
I.	Section 35		
4.	N 1/4		160.00
	N 1/2 of S 1/2 of NW 1/4		40.00
	N 1/2 of SW 1/4 of NE 1/4		
	NW 1/4 of SE 1/4 of NE 1/4		20.00
	NW 1/4 01 SE 1/4 01 NE 1/4		10.00
J.	Section 36		
J.	N 1/4 of NW 1/4		40.00
	11 1/4 01 11 11 1/4		40.00
K.	Section 25		
	SW 1/4		160.00
	N 1/2 of SW 1/4 of SE 1/4		20.00
	N 1/2 of SE 1/4		80.00
	NE 1/4		
	S 1/2 of NW 1/4	· · · · · -	160.00
	S 1/2 of NW 1/4 S 1/2 of NE 1/4 of NW 1/4		80.00
			20.00
	Subp. 12. T 113 N - R 15 W. The land use district	description	s and acreages
	113 N - R 15 W are as follows:		
Α.		÷ .	
	N 1/2 of NW 1/4	1	79.60
	N 1/2 of SW 1/4 of NW 1/4		19.87
P	Services 10		
В.	Section 19		70.55
	S 1/2 of SW 1/4		79.55
	S 1/2 of N 1/2 of SW 1/4		39.73
	SE 1/4 of NE 1/4		160.00
•	SE 1/4 01 NE 1/4		40.00
	E 1/2 of SW 1/4 of NE 1/4		20.00
C.	Section 20		
С.	N 1/2		220.00
	N 1/2 N 1/2 of NW 1/4 of SW 1/4		320.00
	N 1/2 of NW 1/4 of SW 1/4 N 1/2 of NW 1/4 of SE 1/4		20.00
			20.00
	E.1/2 of SE 1/4		80.00
D.	Section 21		
٠٠.	W 1/2 of SW 1/4		80.00
	SE 1/4 of SW 1/4		40.00
	S 1/2 of NE 1/4 of SW 1/4		
	5 1/2 01 NE 1/4 01 5 W 1/4		20.00

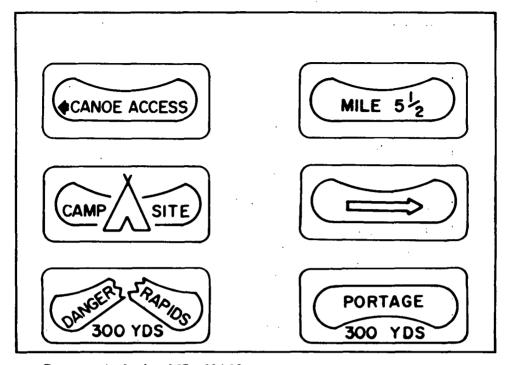
6105	5.1680 WILD, SCENIC, AND RECREATIONAL RIVERS		5474
	W 1/2 of SE 1/4 W 1/2 of SE 1/4 of SE 1/4	80.00 20.00	
	NE 1/4 of SE 1/4 of SE 1/4	10.00	
	NE 1/4 of SE 1/4	40.00	
	SE 1/4 of NE 1/4	40.00	
	E 1/2 of SW 1/4 of NE 1/4	20.00	
	SE 1/4 of NW 1/4 of NE 1/4	10.00	
•	S 1/2 of NE 1/4 of NE 1/4	20.00	
	S 1/2 of NW 1/4 of NW 1/4	20.00	
	SW 1/4 of NW 1/4	40.00	
E.	Section 22 NW 1/4	160.00	
	N W 1/4 N 1/2 of NE 1/4	80.00	
	W 1/2 of NW 1/4 of SW 1/4	20.00	
_		20.00	
F.	Section 15	1.60.00	
	S 1/4	160.00	
G.		40.00	
	SW 1/4 of SW 1/4 S 1/2 of NW 1/4 of SW 1/4	40.00 20.00	
	E 1/2 of SW 1/4	80.00	
	E 1/2 of SW 1/4 SE 1/4	160.00	
		100.00	
H.	Section 23 N 1/4	160.00	
		- 00.00	
I.	Section 24 N 1/2 of NW 1/4	80.00	
	N 1/2 of SW 1/4 of NW 1/4	20.00	
	SE 1/4 of NW 1/4	40.00	
	SW 1/4 of NW 1/4	40.00	
	Government Lot 1	64.94	
J.	Section 13		
	S 1/2 of NW 1/4 of SW 1/4	20.00	
	S 1/2 of SW 1/4	80.00	
	Government Lot 4	36.80	

Subp. 13. Total Acreage. The total acreage for the land use districts described in subparts 2 to 12 is 11,331.75; plus undetermined acreage as indicated by *, generally within 1,000 feet of ordinary high-water mark.

Statutory Authority: MS s 104.35

6105.1681 [Amendment merged into 6105.1680, 9 SR 296]

5475 WILD, SCENIC, AND RECREATIONAL RIVERS 6105.1690 6105.1690 TYPICAL SIGNS.

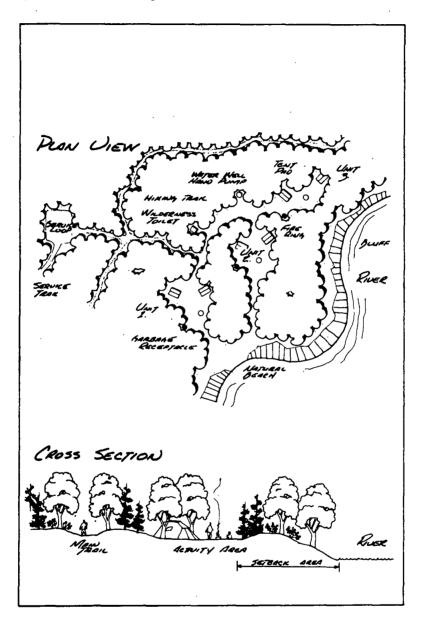


Statutory Authority: MS s 104.35

# 6105.1700 WILD, SCENIC, AND RECREATIONAL RIVERS

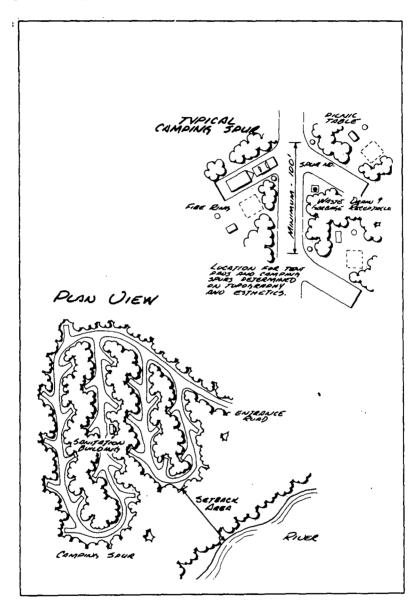
### **6105.1700 TYPICAL SITES.**

Subpart 1. Primitive campsite.



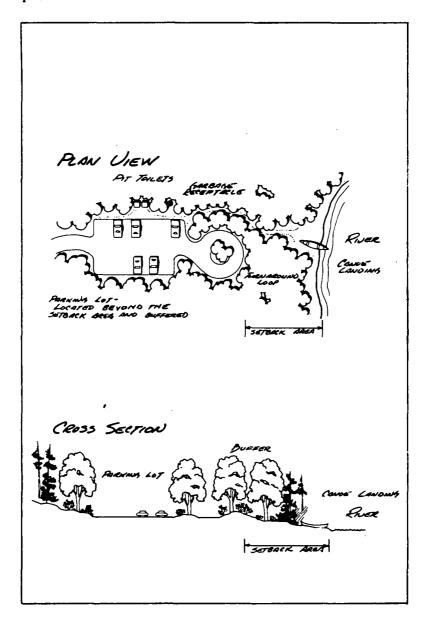
5477

Subp. 2. Campground.

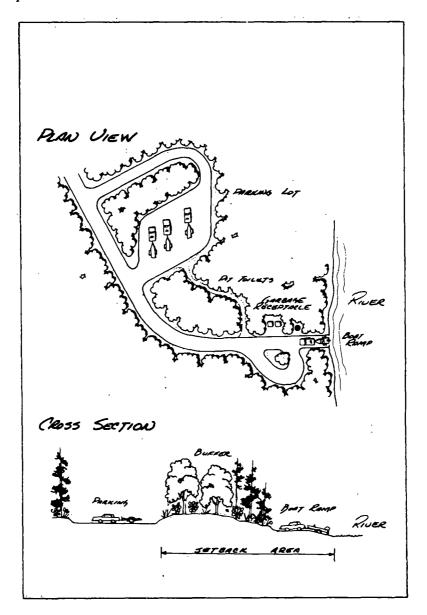


## 6105.1700 WILD, SCENIC, AND RECREATIONAL RIVERS

Subp. 3. Canoe access.

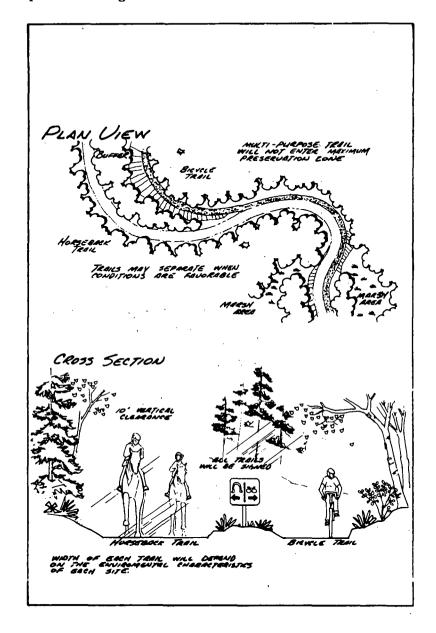


Subp. 4. Boat access.



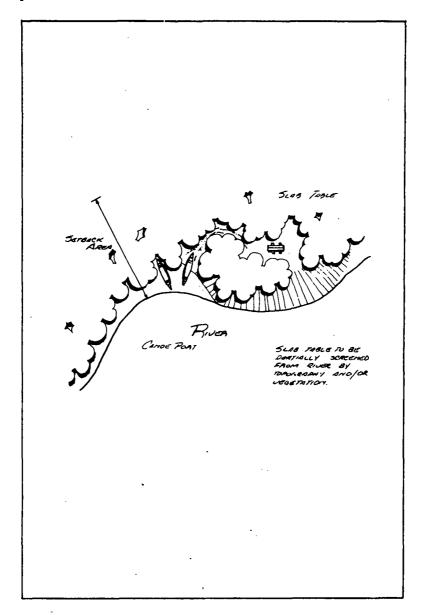
### 6105.1700 WILD, SCENIC, AND RECREATIONAL RIVERS

Subp. 5. Trail design.



# 5481 WILD, SCENIC, AND RECREATIONAL RIVERS 6105.1700

Subp. 6. Rest area.



Statutory Authority: MS s 104.35